

# **Andhra Pradesh**

# **Assembly Factbook**™

Chintalapudi Assembly Constituency



Key Electoral Data of Chintalapudi Assembly Constituency (Vidhan Sabha)



(i) indiastat publications

# Andhra Pradesh Assembly Factbook™

**Chintalapudi Assembly Constituency** 



Chintalapudi Vidhan Sabha

#### **Editor & Director**

Dr. R.K. Thukral

#### **Research Editor**

Dr. Shafeeq Rahman

#### Compiled, Researched and Published by

**Datanet India Pvt. Ltd.** 

D-100, 1st Floor, Okhla Industrial Area, Phase-I, New Delhi- 110020.

Ph.: 91-11- 43580781-84

Email: support@indiastatpublications.com Website: www.indiastatelections.com

#### **Online Book Store:**

www.indiastatpublications.com

**Report No.:** AFB/AP-068-0125

ISBN: 978-93-87415-18-8

First Edition: January, 2018

Eighth Updated Edition: January, 2025

Price: Rs. 11500/-

US\$ 310

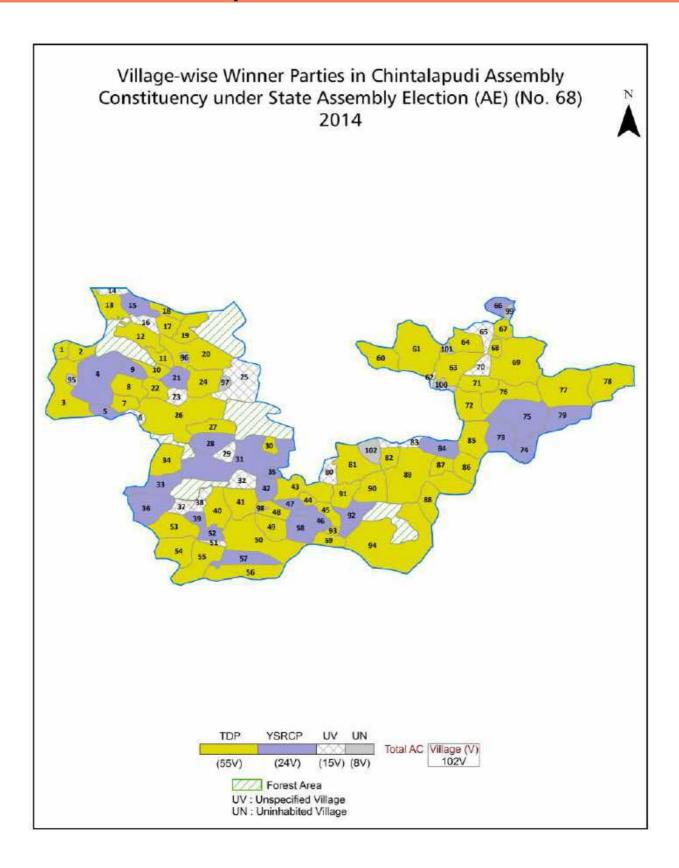
#### © Datanet India Pvt. Ltd.

All rights reserved. No part of this book may be reproduced, stored in a retrieval system or transmitted in any form or by any means, mechanical photocopying, photographing, scanning, recording or otherwise without the prior written permission of the publisher. Please refer to Disclaimer at page no. 225 for the use of this publication.

Printed in India

No.	Particulars	Page No.
	Introduction	
1	Assembly Constituency - (Vidhan Sabha) at a Glance   Features of Assembly as per Delimitation Commission of India (2008)	1-2
	Location and Political Maps	
2	Location Map   Boundaries of Assembly Constituency - (Vidhan Sabha) in District   Boundaries of Assembly Constituency under Parliamentary Constituency - (Lok Sabha)   Village-wise Winner Parties- 2024-PE, 2024-AE, 2019-PE, 2019-AE, 2014-PE, 2014-AE, 2009-PE and 2009-AE	3-11
	Administrative Setup (2011)	
3	District   Sub-district   Towns   Villages   Inhabited Villages   Uninhabited Villages   Village Panchayat   Intermediate Panchayat	12-18
	Demographics (2011)	
4	Population   Households   Rural/Urban Population   Villages by Population Size   Sex Ratio (Total & 0-6 Years)   Religious Population   Social Population   Literacy Rate	19-20
	Electoral Features	
5	Important Dates of Last Elections Held   Electors by Gender   Service Electors   Voters   Voters Turnout   Polling Stations & Average Number of Electors per Polling Station   Electors by Age Group   Present Elected Representatives	21-26
	Historical Summary Election Results	
6	Vote Share of Major Parties   Winning Margin (Number & Percentage   Polarity of Parties   Summary Result of Assembly Segment of Parliamentary Elections 2024, 2019, 2014, 2009, 2004 and 1999   Summary Result of Assembly Elections 2024, 2019, 2014, 2009, 2004, 1999, 1994, 1989, 1985, 1983, 1978, 1972, 1967 and 1962	27-48
	Polling Station Level Election Results	
7	Name and Number of Polling Station 2024-PE, 2024-AE, 2019-PE, 2019-AE, 2014-PE, 2014-AE, 2009-PE and 2009-AE   Polling Station-wise Electoral, Voter & Voter Turnout 2024-PE, 2024-AE, 2019-PE, 2019-AE, 2014-PE, 2014-AE, 2009-PE and 2009-AE   Polling Station wise Elections Results 2024 PE, 2024-AE, 2019-PE, 2019-AE, 2014-PE, 2014-AE, 2009-PE and 2009-AE	49-203
	Share of Assembly Constituency	
8	Share of Assembly Constituency - (Vidhan Sabha) in State, District and Parliamentary Constituency - (Lok Sabha)	204
	Socio-Economic Amenities (2011)	
9	Access to Administrative Units   Agricultural, Manufacturing and Industrial Commodities   Demographic Indicators   Education   Health & Manpower   Drinking Water Supply   Sanitation   Entertainment and Recreations Infrastructure   Power   Food Allocation Distribution and Marketing of Agriculture Commodities Infrastructure   Transport and Road Infrastructure   Communication   Banking and Financial Services   Land Use   Irrigation Source	206-220
10	Abbreviation & Sources	222-223
11	Disclaimer	225

### **Location & Political Map**



#### **Administrative Setup**

#### List of Village Panchayat & Intermediate Panchayat (Block) Name - 2011

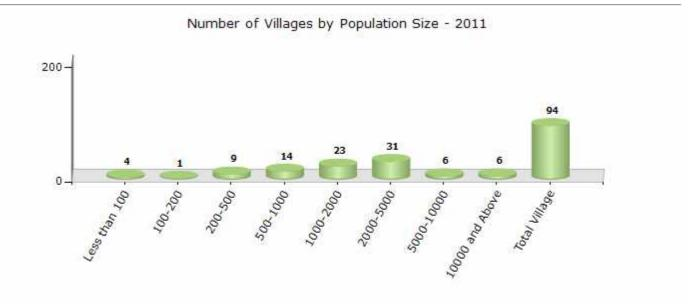
Village Name	Village Panchayat Name	Intermediate Panchayat Name
Akkampeta	Akkampeta	Jangareddigudem
Allipalle	Utasamudram	Chintalapudi
Ammapalem	Ammapalem	Jangareddigudem
Amudalachalaka	Mallayagudem	Chintalapudi
Ankalampadu	Ankalampadu	Kamavarapukota
Asannagudem	Asannagudem	Lingapalem
Ayyaparajugudem	Ayyaparajugudem	Lingapalem
Ayyavaripolavaram	Ayyavaripolavaram	Jangareddigudem
Badarala	Badarala	Lingapalem
Bhogole	Bhogole & Narasannapalem	Lingapalem
Chakradevarapalle	Chakradevarapalle	Jangareddigudem
Chandrannapalem	Mattamgudem	Lingapalem
Chintalapudi	Chintalapudi	Chintalapudi
Chintampalle	Chintampalle	Chintalapudi
Devulapalle	Devulapalle	Jangareddigudem
Dharmajigudem	Dharmajigudem	Lingapalem
Edavalli	Edavalli	Kamavarapukota
Endapalle	Endapalle & Sivapuram	Chintalapudi
Erraguntapalle	Erraguntapalle	Chintalapudi
Errampalle	Errampalle	Chintalapudi
Ganapavarigudem	K.Gokavaram	Lingapalem
Ganijerla	Ganijerla	Chintalapudi
Gonnepalle	Chintampalle	Chintalapudi
Guntupalle	Guntupalle	Kamavarapukota
Guravaigudem	Gurravaigudem, Nagulagudem & Putlagutlagudem	Jangareddigudem
Gurubhatlagudem	Lingagudem	Chintalapudi
Jangareddigudem	-	Jangareddigudem
Juvvachalakarayudupalem	Juvvachalakarayudupalem	Lingapalem
Kalarayanagudem	Kalarayanagudem	Lingapalem



#### **Demographics**

#### Number of Villages by Population Size - 2011

Less than 100	100- 200	200- 500	500- 1000	1000- 2000	2000- 5000	5000- 10000	10000 and Above	Total Village
4	1	9	14	23	31	6	6	94

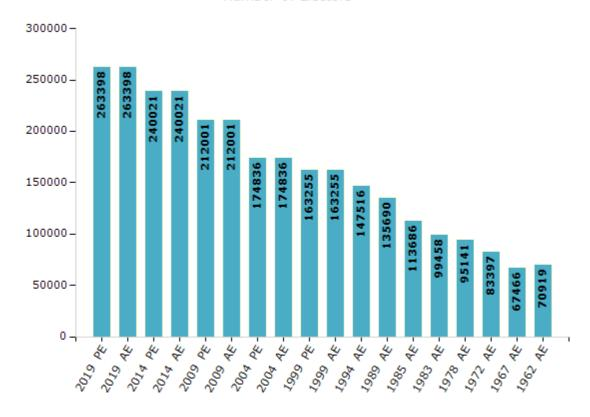


#### **Electoral Features**

#### **Electors by Male & Female**

Year	Male	Female	Others	Total	Year	Male	Female	Others	Total
2019 PE	130840	132514	44	263398	1994 AE	74103	73413	-	147516
2019 AE	130840	132514	44	263398	1989 AE	68451	67239	-	135690
2014 PE	119488	120511	22	240021	1985 AE	57011	56675	-	113686
2014 AE	119488	120511	22	240021	1983 AE	49211	50247	-	99458
2009 PE	105097	106904	-	212001	1978 AE	47314	47827	-	95141
2009 AE	105097	106904	-	212001	1972 AE	41223	42174	-	83397
2004 PE	86911	87925	-	174836	1967 AE	-	-	-	67466
2004 AE	86911	87925	-	174836	1962 AE	-	-	-	70919
1999 PE	81693	81562	-	163255	1957 AE	-	-	-	-
1999 AE	81693	81562	-	163255	1955 AE	-	-	-	-

#### Number of Electors



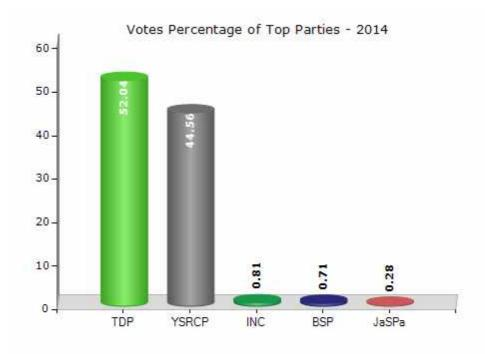
Note: AE: Assembly Election, PE: Assembly Segment of Parliamentary Election



#### **Historical Summary Election Results**

#### **Summary Result of Assembly Election - 2014**

Candidate Name	Party	Votes	Votes %
Peethala Sujatha	TDP	105417	52.04
Burla Devi Priya	YSRCP	90253	44.56
Yadlapalli Raja Rao	INC	1650	0.81
Kota Ratna	BSP	1440	0.71
Sanamandra Kantharao	JaSPa	569	0.28
Prathipati Prabhudasu	MCPI	447	0.22
Potluri Simhachalam	PPOI	421	0.21
Rayala Sumalatha	IND	374	0.18
Songa Isaac	IND	264	0.13
Kallepalli Suraiah	IND	195	0.1
Baluvuri Narasimharao	IND	180	0.09
Geddala Venkateswararao	IND	165	0.08
Mallavarapu Jeevamani	IND	149	0.07
	NOTA	1029	0.51





#### **Polling Station Level Election Results**

#### Number and Name of Polling Stations (PS) (2019 AE)

Number of Polling Stations	Name of Polling Stations	Number of Polling Stations	Name of Polling Stations
1	M.P.E, School, Sarvasiksha Abityan, Medisettivarip Medisettivaripalem	22	Mandal Parishad Pradamikonnatha Patasala Pattennapalem
2	Mpu School R.C.C., Southern Side Room, Chintampalli	23	M.P.E. School R C C Building Southern Side Room Akkampeta
3	Z, P, H School, Eastren Side Building North Block Seethanagaram	24	M.P.P School Northern Side West Room Srinivasapuram
4	Z.P.H. School, Eastren Side Building Northe Block Seethanagaram	25	M.P.Ele. School North Side Building East Part .Srinivasapuram
5	Z.P.H. School, Eastrenside Building Southren Block Seethanagaram	26	Z.P. High School North Side R C C Building Room 1 .Srinivasapuram
6	M.P.U.P. School, Eastern Side Room New Building Allipalli	27	Zilla Parishad Unnata Patasala, Westren Side, Room No. 3 Srinivasapuram
7	M.P.U.P. School Utasamudram, R.C.C.North Side Room	28	M.P.E. School Old Bus Stand Eastern Side Building Jrg Jangareddigudem
8	Mandal Parishad Upper Primary School, New Building Ayyavari Polavaram	29	M.P.E. School Girls West Side Building Old Bus Stand Jangareddigudem
9	Mandal Parishad Upper Primary School, New Building South Side, A. Polavaram	30	Mp Urdu School Old Bus Stand Jangareddigudem
10	Mpep School West South Corner R C C Building Ayyavari Polavaram	31	Mandal Parishad Primary School, Southern Jangareddigudem
11	M.P.U.P. School South Side, Maggisettigudem	32	Nagara Panchayati Water Plant Building Jangareddigudem
12	Mandal Parishad Upper Primary School, South Side, Mangisettigudem	33	Mandal Parishad Ele, School, Indira Nagara Colony, Jangareddigudem
13	Mpe. School North Side, New R C C Building Jonnavarigudem	34	Mandal Parishad Ele., School, New RCC Building Jangareddigudem
14	Mandal Parishad Pradamika Patasala, North And East Side, R.C.C.Building, Jonnavarigudem	35	Mandal Parishad Ele, School, RCC Roof Building Pare Jangareddigudem
15	M.P.E. School A C C Taduvai	36	Smt Gadde L. Narasamma Zp Girls High School Jangareddigudem
16	Z P High School Room No. 1 Taduvai	37	Smt Gadde L. Narasamma Zp Girls High School Jangareddigudem
17	M.P.E. School Southern Side New R C C Building Challavarigudem	38	Vidya Vikash Residential English Medium School Jangareddigudem
18	M.P.E. School New Building Maisannagudem Mysannagudem	39	Smt Gadde Lakshmi Narasamma, Zp Girls High School, Jangareddigudem
19	M.P.U.P. School Room No-2 Mysannagudem	40	Smt Gadde Lakshmi Narasamma Zp Girls High School, Jangareddigudem
20	Mandal Parishad Pradamikonnatha Patasala, New Building, Room No 2, Mysannagudem	41	M.P.E. School RCC building S.East Side Ramachandrapuram Jangareddigudem
21	M.P.E. School Eastern Side Pattennapalem	42	Mandal Parishad Primary School, Westren Side Rvm Jangareddigudem



#### **Polling Station Level Election Results**

Polling Station-wise Votes Secured by Overall Top Five Parties in Chintalapudi Assembly in Assembly Election (AE) under Eluru Parliamentary Constituency in Andhra Pradesh (2019)

Number of Polling Station	Winner - Vunnamatla Rakada Eliza (YSRCP)	Runner- up - Karra Rajarao (TDP)	3rd - Meka Eswariah (JnP)	4th - Marumudi Thomas (INC)	5th - Chowtapalli Vikram Kishore (BJP)	NOTA	Other	Total Votes Secured
36	230	246	96	21	4	4	5	606
37	303	239	79	22	6	10	3	662
38	345	299	99	26	0	14	6	789
39	409	304	129	30	4	9	3	888
40	426	288	71	28	9	9	5	836
41	426	381	62	24	5	17	9	924
42	320	352	84	23	10	10	2	801
43	328	381	94	45	13	3	4	868
44	240	291	55	9	5	4	2	606
45	291	262	89	11	11	4	5	673
46	282	332	66	9	13	9	3	714
47	347	300	70	15	2	17	5	756
48	255	223	68	11	0	6	6	569
49	261	260	69	19	8	5	1	623
50	293	442	78	51	12	8	8	892
51	310	375	145	32	15	10	6	893
52	366	374	99	37	8	11	4	899
53	249	291	86	29	9	10	3	677
54	258	308	110	25	7	5	6	719
55	279	281	77	28	11	8	0	684
56	211	280	66	14	5	7	6	589
57	342	396	92	34	12	18	10	904
58	316	346	92	7	3	8	5	777
59	355	467	105	39	9	10	9	994
60	438	366	128	47	7	13	7	1006
61	312	333	104	33	6	7	2	797
62	399	446	61	33	6	7	9	961
63	NV	NV	NV	NV	NV	NV	NV	NV
64	380	299	88	30	3	7	3	810
65	272	284	69	28	4	15	10	682
66	374	192	150	29	5	7	0	757
67	328	199	127	27	6	11	4	702
68	259	162	118	21	1	14	6	581
69	420	241	107	23	3	37	3	834
70	342	374	191	14	5	10	8	944



#### **Polling Station Level Election Results**

Winner, Runner-up and 3rd Party Position & Winning Margin According to Polling Stations in Chintalapudi Assembly in Assembly Election (AE) under Eluru Parliamentary Constituency in Andhra Pradesh (2019)

Polling Station Number	Winner Party	Winner Votes (%)	Runner- up Party	Runner- up Votes (%)	Winning Margin Votes (%)	Third Party	Third Party Votes (%)	Other Votes (%)
75	YSRCP	675 (67.98)	TDP	266 (26.79)	409 (41.19)	JnP	19 (1.91)	33 (3.32)
76	YSRCP	482 (54.59)	TDP	332 (37.6)	150 (16.99)	JnP	35 (3.96)	34 (3.85)
77	TDP	265 (51.66)	YSRCP	223 (43.47)	42 (8.19)	INC	11 (2.14)	14 (2.73)
78	YSRCP	498 (50.15)	TDP	464 (46.73)	34 (3.42)	JnP	15 (1.51)	16 (1.61)
79	YSRCP	317 (47.38)	TDP	299 (44.69)	18 (2.69)	JnP	28 (4.19)	25 (3.74)
80	YSRCP	313 (44.78)	TDP	239 (34.19)	74 (10.59)	JnP	105 (15.02)	42 (6.01)
81	YSRCP	727 (65.44)	TDP	314 (28.26)	413 (37.18)	JnP	23 (2.07)	47 (4.23)
82	YSRCP	263 (50.58)	TDP	213 (40.96)	50 (9.62)	JnP	20 (3.85)	24 (4.62)
83	TDP	112 (51.38)	YSRCP	91 (41.74)	21 (9.64)	JnP	8 (3.67)	7 (3.21)
84	YSRCP	406 (50.75)	TDP	244 (30.5)	162 (20.25)	JnP	125 (15.63)	25 (3.13)
85	YSRCP	415 (58.95)	TDP	256 (36.36)	159 (22.59)	JnP	12 (1.7)	21 (2.98)
86	YSRCP	353 (58.93)	TDP	207 (34.56)	146 (24.37)	JnP	25 (4.17)	14 (2.34)
87	YSRCP	389 (55.97)	TDP	265 (38.13)	124 (17.84)	JnP	16 (2.3)	25 (3.6)
88	YSRCP	386 (52.95)	TDP	257 (35.25)	129 (17.7)	JnP	54 (7.41)	32 (4.39)
89	YSRCP	314 (47.08)	TDP	265 (39.73)	49 (7.35)	JnP	50 (7.5)	38 (5.7)
90	YSRCP	351 (57.35)	TDP	219 (35.78)	132 (21.57)	JnP	21 (3.43)	21 (3.43)
91	YSRCP	281 (54.04)	TDP	175 (33.65)	106 (20.39)	JnP	31 (5.96)	33 (6.35)
92	YSRCP	532 (63.48)	TDP	241 (28.76)	291 (34.72)	JnP	26 (3.1)	39 (4.65)
93	YSRCP	303 (57.6)	TDP	146 (27.76)	157 (29.84)	JnP	57 (10.84)	20 (3.8)
94	YSRCP	322 (47.14)	TDP	218 (31.92)	104 (15.22)	JnP	96 (14.06)	47 (6.88)
95	YSRCP	320 (45.98)	TDP	213 (30.6)	107 (15.38)	JnP	93 (13.36)	70 (10.06)
96	YSRCP	468 (57.07)	TDP	262 (31.95)	206 (25.12)	JnP	43 (5.24)	47 (5.73)
97	YSRCP	368 (73.02)	TDP	87 (17.26)	281 (55.76)	JnP	34 (6.75)	15 (2.98)
98	YSRCP	443 (55.1)	TDP	211 (26.24)	232 (28.86)	JnP	64 (7.96)	86 (10.7)
99	YSRCP	488 (62.72)	TDP	222 (28.53)	266 (34.19)	INC	24 (3.08)	44 (5.66)
100	YSRCP	419 (50.91)	TDP	323 (39.25)	96 (11.66)	INC	31 (3.77)	50 (6.08)
101	YSRCP	605 (56.97)	TDP	304 (28.63)	301 (28.34)	JnP	123 (11.58)	30 (2.82)
102	YSRCP	523 (55.4)	TDP	243 (25.74)	280 (29.66)	JnP	83 (8.79)	95 (10.06)
103	YSRCP	606 (61.59)	TDP	210 (21.34)	396 (40.25)	JnP	91 (9.25)	77 (7.83)
104	YSRCP	532 (54.4)	TDP	370 (37.83)	162 (16.57)	JnP	29 (2.97)	47 (4.81)
105	YSRCP	789 (74.43)	TDP	192 (18.11)	597 (56.32)	JnP	22 (2.08)	57 (5.38)
106	YSRCP	354 (61.14)	TDP	185 (31.95)	169 (29.19)	INC	17 (2.94)	23 (3.97)
107	YSRCP	461 (47.14)	TDP	375 (38.34)	86 (8.8)	JnP	97 (9.92)	45 (4.6)
108	YSRCP	546 (56.52)	TDP	321 (33.23)	225 (23.29)	JnP	52 (5.38)	47 (4.87)
109	YSRCP	550 (59.4)	TDP	275 (29.7)	275 (29.7)	JnP	51 (5.51)	50 (5.4)
110	YSRCP	675 (68.53)	TDP	224 (22.74)	451 (45.79)	JnP	34 (3.45)	52 (5.28)
111	YSRCP	575 (61.96)	TDP	220 (23.71)	355 (38.25)	JnP	69 (7.44)	64 (6.9)
								Contd



#### **Socio-Economic Amenities - Rural**

#### **Access to Education Facilities**

	s (% of Popul	ation)			
Particulars	Available	Not Available	If Not (Distance of	Available Nearest Fac	cility)
			A	В	С
Govt. Primary School	90 (100)	4 (0)	3 (0)	1 (0)	0 (0)
Private Primary School	13 (49)	81 (51)	0 (0)	0 (0)	0 (0)
Govt. Middle School	53 (87)	41 (13)	22 (7)	16 (5)	2 (1)
Private Middle School	14 (52)	80 (48)	0 (0)	0 (0)	0 (0)
Govt. Secondary School	28 (68)	66 (32)	27 (12)	27 (13)	4 (2)
Private Secondary School	12 (46)	82 (54)	4 (3)	2 (1)	0 (0)
Govt. Senior Secondary School	7 (34)	87 (66)	12 (6)	41 (32)	29 (20)
Private Senior Secondary School	6 (36)	88 (64)	2 (1)	1 (0)	0 (0)
Govt. Arts and Science Degree College	5 (29)	89 (71)	5 (3)	34 (26)	24 (21)
Private Arts and Science Degree College	5 (33)	89 (67)	3 (1)	8 (7)	13 (7)
Govt. Engineering College	0 (0)	94 (100)	0 (0)	0 (0)	0 (0)
Private Engineering College	2 (17)	92 (83)	3 (3)	11 (9)	78 (70)
Govt. Medicine College	0 (0)	94 (100)	0 (0)	0 (0)	0 (0)
Private Medicine College	0 (0)	94 (100)	0 (0)	0 (0)	94 (100)
Govt. Management Institute	0 (0)	94 (100)	0 (0)	0 (0)	0 (0)
Private Management Institute	2 (17)	92 (83)	2 (2)	12 (11)	78 (70)
Govt. Polytechnic	1 (15)	93 (85)	0 (0)	0 (0)	59 (47)
Private Polytechnic	0 (0)	94 (100)	3 (3)	12 (11)	19 (23)
Govt. Vocational Training School/ITI	2 (9)	92 (91)	3 (1)	15 (9)	38 (24)
Private Vocational Training School/ITI	5 (35)	89 (65)	3 (3)	20 (16)	9 (12)
Govt. Non Formal Training Centre	5 (31)	89 (69)	8 (5)	49 (39)	32 (25)
Private Non Formal Training Centre	0 (0)	94 (100)	0 (0)	0 (0)	0 (0)
Govt. School For Disabled	0 (0)	94 (100)	0 (0)	0 (0)	94 (100)
Private School For Disabled	0 (0)	94 (100)	0 (0)	0 (0)	0 (0)
Government Others	0 (0)	94 (100)	0 (0)	0 (0)	0 (0)
Private Others	0 (0)	94 (100)	0 (0)	0 (0)	0 (0)

Note : Distance A : Less than 5 km; B : Between 5-10 km; C : 10+ km.; Source : Data Analysis is based on 2011 Census.



#### **DISCLAIMER**

The Terms of Use and Disclaimer of Datanet India Private Limited (hereinafter referred to as "Datanet") for use of this analysis report of **Chintalapudi Assembly Constituency (Chintalapudi Vidhan Sabha)**:-

- 1. **Assembly Factbook™** is a Registered Trade Mark owned by Datanet.
- 2. All the maps are sketched and graphical representation only and have not been drawn to the scale and also not to represent the actual geographical area or boundary of the unit.
- 3. The data for the aforesaid analysis is based on authentic sources and has been culled from the various publications of Census, CSO and NSSO for district and block level data, various central and state government departments, Central & State Elections Commissions and the concerned Returning Officers' releases, Electoral Rolls, Election results and allied publications, internal assessment, surveys, estimates and analysis. Therefore, certain adjustment of data at micro level may have been done to arrive closer to the macro data.
- 4. Data have been provided on an "As Is" and "As AVAILABLE" basis
- 5. The colours shown in the maps or diagram and charts of a particular party, alliance or AC are indicative and do not represent them.
- 6. This publication which includes maps, sheets, graphs and data would be the property under copyright of Datanet only. The user may use these for its internal study, analysis and research purposes. It's public display, re-selling or any commercial uses by the user are not allowed.
- 7. Datanet has taken due care and caution in compilation and processing of data and allied information, but does not guarantee the accuracy, adequacy or completeness of any information/analysis and will be not responsible for any errors or omissions or for the results obtained from the use of such information/analysis.
- 8. All the contents for the publication have been culled from various authentic sources and Datanet reasonably believes such sources to be reliable, but does not make any representations, express or implied as to the accuracy or fitness of use of such information. The information or contents of the information/analysis do not constitute advice and should not be relied upon in making (or refraining from making) any decision. Any reliance placed upon the information provided by Datanet is the sole responsibility and strictly at the user's risk.
- 9. In no event will Datanet be liable for any damages (including, without limitation, damages for loss of business projects, or loss of profits) arising in contract, tort or otherwise from the use of or inability to use any of its contents, or from any action taken (or refrained from being taken) as a result of using the analysis or any of its contents. Datanet its directors, owners, editors, officials, employees, distributor and agents or any associate will not be liable for any errors in the information contained or any consequences arising from the use of the contents of the provided information/analysis.
- 10. If any provision of these terms and conditions is held invalid or illegal or unenforceable for any reason by any court of competent jurisdiction, such provision shall be severed and the remainder of provisions of the terms and conditions shall continue in full force and effect as if the Term of Use had been executed with the invalid, illegal or unenforceable provision eliminated.
- 11. If there are any discrepancies in the information provided, please bring it to attention of Datanet for suitable rectification measures.

## **Buy Online This Complete Book At**

## **Datanet India eBooks Store**

www.indiastatpublications.com

or go directly at

http://www.indiastatpublications.com/ Assembly\_factbook/Andhra\_Pradesh/Eluru/ Chintalapudi () indiastatelections

