

Chhattisgarh Assembly Factbook[™]

Bindranawagarh Assembly Constituency



Key Electoral Data of Bindranawagarh Assembly Constituency (Vidhan Sabha)

(i) indiastat publications

Chhattisgarh Assembly Factbook[™] Bindranawagarh Assembly Constituency



Bindranawagarh Vidhan Sabha

Editor & Director

Dr. R.K. Thukral

Research Editor

Dr. Shafeeq Rahman

Compiled, Researched and Published by

Datanet India Pvt. Ltd. D-100, 1st Floor, Okhla Industrial Area, Phase-I, New Delhi- 110020. Ph.: 91-11- 43580781-84 Email : support@indiastatpublications.com Website : www.indiastatelections.com

Online Book Store :

www.indiastatpublications.com

Report No. : AFB/CG-55-0125

ISBN : 978-93-87312-33-3

First Edition : January, 2018

Eighth Updated Edition : January, 2025

Price : Rs. 11500/-

US\$ 310

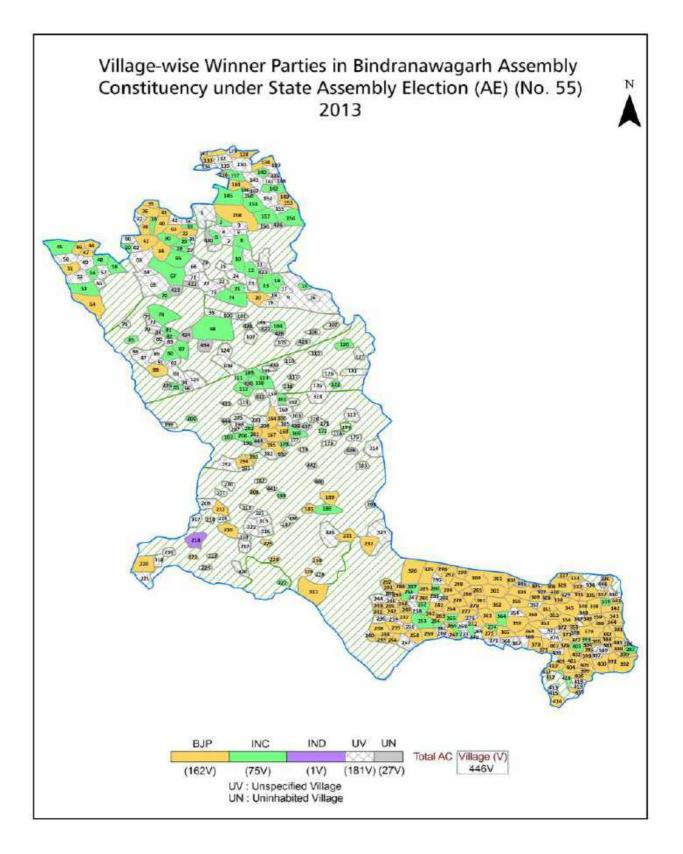
© Datanet India Pvt. Ltd.

All rights reserved. No part of this book may be reproduced, stored in a retrieval system or transmitted in any form or by any means, mechanical photocopying, photographing, scanning, recording or otherwise without the prior written permission of the publisher. Please refer to Disclaimer at page no. 255 for the use of this publication.

Printed in India

No.	Particulars	Page No.
1	Introduction Assembly Constituency - (Vidhan Sabha) at a Glance Features of Assembly as per Delimitation Commission of India (2008)	1-2
2	Location and Political Maps Location Map Boundaries of Assembly Constituency - (Vidhan Sabha in District Boundaries of Assembly Constituency under Parliamentary Constituency - (Lok Sabha) Village-wise Winner Parties- 2024, 2023, 2019, 2018, 2014, 2013, 2009 and 2008	3-11
3	Administrative Setup (2011) District Sub-district Towns Villages Inhabited Villages Uninhabited Villages Village Panchayat Intermediate Panchayat	12-32
4	Demographics (2011) Population Households Rural/Urban Population Villages by Population Size Sex Ratio (Total & 0-6 Years) Religious Population Social Population Literacy Rate	33-34
5	Electoral Features Important Dates of Last Elections Held Electors by Gender Service Electors Voters Voters Turnout Polling Stations & Average Number of Electors per Polling Station Electors by Age Group Present Elected Representatives	35-40
6	Historical Summary Election Results Vote Share of Major Parties Winning Margin (Number & Percentage Polarity of Parties Summary Result of Assembly Segment of Parliamentary Elections 2024, 2019, 2014, 2009 and 2004 Summary Result of Assembly Elections 2023, 2018, 2013, 2008 and 2003	41-52
7	Polling Station Level Election Results Name and Number of Polling Station 2024, 2023, 2019, 2018, 2014, 2013, 2009 and 2008 Polling Station-wise Electors, Voters & Voters Turnout 2024, 2023, 2019, 2018, 2014, 2013, 2009 and 2008 Polling Station wise Elections Results 2024, 2023, 2019, 2018, 2014, 2013, 2009 and 2008	53-234
8	Share of Assembly Constituency Share of Assembly Constituency - (Vidhan Sabha) in State, District and Parliamentary Constituency - (Lok Sabha)	235
9	Socio-Economic Amenities (2011) Access to Administrative Units Agricultural, Manufacturing and Industrial Commodities Demographic Indicators Education Health & Manpower Drinking Water Supply Sanitation Entertainment and Recreations Infrastructure Power Food Allocation Distribution and Marketing of Agriculture Commodities Infrastructure Transport and Road Infrastructure Communication Banking and Financial Services Land Use Irrigation Source	237-250
10	Abbreviation & Sources	252-253
11	Disclaimer	255

Location & Political Map







Administrative Setup

List of Village Panchayat & Intermediate Panchayat (Block) Name - 2011

Village Name	Village Panchayat Name	Intermediate Panchayat Name
Achchha-Chhadka	Jangaldhawalpur	Gariaband
Adgadi	Aadgadi	Mainpur
Adopathar	Khajurpadar	Mainpur
Amad	Taurenga	Mainpur
Amad	Madagaon	Deobhog
Amadi	Aamdi	Gariaband
Amali	Indagaon	Mainpur
Amamora	Aamamora	Gariaband
Amaroda	Kharta	Gariaband
Amethi	Potiya	Gariaband
Amlipadar	Amlipadar	Mainpur
Amlour	Aamamora	Gariaband
Andora	Aamdi	Gariaband
Anesar	Matiya	Mainpur
Anwarabhata	Sagda	Mainpur
Badigaon	Badigaon	Deobhog
Badimar	Dumarbehra	Gariaband
Baghmar	Tendubaye	Gariaband
Bajadi	Bajadi	Mainpur
Bajipadar	Khajurpadar	Mainpur
Bamhani	Marauda	Gariaband
Banawapara	Salhebhata	Mainpur
Bandhiamal	Urmal	Mainpur
Barbahli	Barbahli	Deobhog
Bardulla	Boirgaon	Mainpur
Bargaon	Kokdi	Mainpur
Bargaon Vs. Kurrubhatha	Jangda	Mainpur
Barhi	Suklibhata	Deobhog
Barkani	Barkani	Deobhog

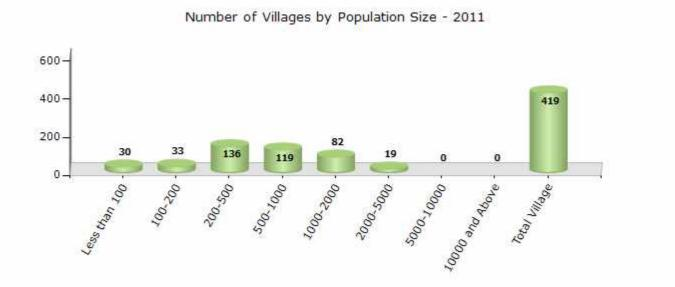
Contd....



Demographic

Number of Villages by Population Size - 2011

Less than 100	100- 200	200- 500	500- 1000	1000- 2000	2000- 5000	5000- 10000	10000 and Above	Total Village
30	33	136	119	82	19	0	0	419

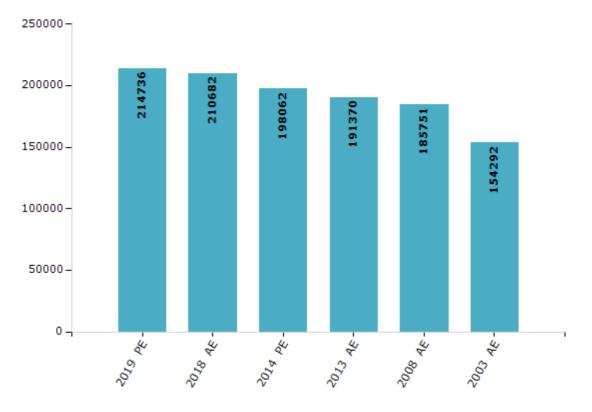




Electoral Features

Electoral by Male & Female

Year	Male	Female	Others	Total	Year	Male	Female	Others	Total
2019 PE	105970	108765	1	214736	2009 PE	-	-	-	-
2018 AE	103834	106841	7	210682	2008 AE	91115	94636	-	185751
2014 PE	97664	100398	0	198062	2004 PE	-	-	-	-
2013 AE	95103	96267	0	191370	2003 AE	75898	78394	-	154292



Number of Electors

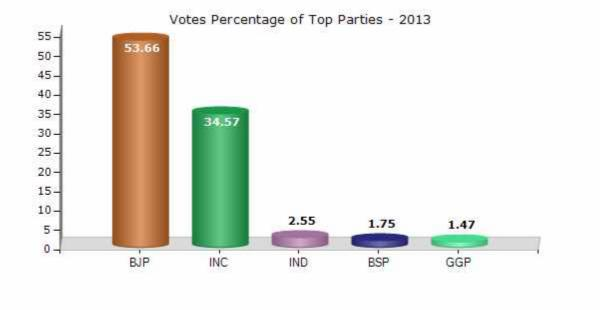
Note : AE : Assembly Election, PE : Assembly Segment of Parliamentary Election



Historical Summary Election Results

Summary Result of Assembly Election - 2013

Candidate Name	Party	Votes	Votes %
Govardhan Singh Manjhi	BJP	85843	53.66
Janak Dhruw	INC	55307	34.57
Dainik Ram Mandavi	IND	4077	2.55
Ramin Netam	BSP	2804	1.75
Mahendra Netam	GGP	2348	1.47
Rameshwar Singh Komarra	RABP	1306	0.82
Chitrasen Nagesh	NPEP	1236	0.77
	ΝΟΤΑ	7047	4.41





Polling Station Level Election Results

indiastatelections

Number and Name of Polling Stations (PS) (2018)

Number of Polling Stations	Name of Polling Stations	Number of Polling Stations	Name of Polling Stations
1	Majarakatta	22	Sambalpur
2	Majarakatta	23	Kantidadar
3	Chikhli	24	Kaundkera
4	Khatti	25	Rampur
5	Sadhauli	26	Baroola
6	Jadhajdha	27	Potiya
7	Chhindoula	28	Fulkarra
8	Maruada	29	Madanpur
9	Bendkura	30	Piprchhedi Kala
10	Kajansara	31	Kopekasa
11	Paragaon	32	Mauhabhatha
12	Dongrigaon	33	Chingarmaal
13	Naharaganv	34	Rasela
14	Tawarbahra	35	Rasela
15	Pandaripani	36	Dadargaon
16	Nagabudha	37	Hirabattar
17	Nagabudha	38	Bharuwamuda
18	Kharahri	39	Semhra
19	Sadakparsuli	40	Raksi
20	Jhalkhamhar	41	Tonhidabri
21	Mainpur	42	Matarwahara

Contd....

61

Polling Station Level Election Results

Polling Station-wise Votes Secured by Overall Top Five Parties in Bindranawagarh Assembly in Assembly Election (AE) under Mahasamund Parliamentary Constituency in Chhattisgarh (2018)

Number of Polling Station	Winner - Damarudhar Pujari (BJP)	Runner- up - Sanjay Netam (INC)	3rd - Onkar Shah (GGP)	4th - Devendra Thakur (BSP)	5th - Siyaram Nagesh (AAP)	ΝΟΤΑ	Other	Total Votes Secured
36	58	99	206	1	16	19	6	405
37	29	176	284	2	6	12	4	513
38	117	63	165	4	7	3	2	361
39	263	293	223	5	15	15	5	819
40	140	69	158	3	7	20	4	401
41	200	182	47	5	5	8	2	449
42	188	107	149	5	13	10	4	476
43	161	382	273	9	23	27	26	901
44	238	166	357	9	30	22	8	830
45	63	46	188	1	5	9	6	318
46	60	206	20	6	5	10	7	314
47	380	134	31	13	15	50	11	634
48	366	356	75	8	17	51	18	891
49	193	262	11	10	0	8	4	488
50	74	347	76	1	5	14	7	524
51	144	406	189	8	18	26	5	796
52	245	263	244	7	18	31	14	822
53	79	286	371	6	12	17	8	779
54	82	258	125	4	14	18	7	508
55	169	473	79	35	14	14	9	793
56	106	170	80	4	5	9	4	378
57	112	470	103	11	7	25	14	742
58	107	425	135	6	14	43	14	744
59	184	466	120	14	10	20	16	830
60	170	351	86	1	3	4	2	617
61	52	414	90	5	15	22	13	611
62	142	293	249	12	25	28	12	761
63	106	380	107	5	13	25	19	655
64	42	320	49	6	12	29	9	467
65	90	235	253	9	12	16	11	626
66	78	426	26	6	1	9	9	555
67	166	313	67	6	4	12	1	569
68	83	383	141	14	10	10	3	644
69	83	264	196	5	10	7	4	569
70	79	249	106	12	14	16	11	487

Contd....

Polling Station Level Election Results

Winner, Runner-up and 3rd Party Position & Winning Margin According to Polling Stations in Bindranawagarh Assembly in Assembly Election (AE) under Mahasamund Parliamentary Constituency in Chhattisgarh (2018)

Polling Station Number	Winner Party	Winner Votes (%)	Runner- up Party	Runner- up Votes (%)	Winning Margin Votes (%)	Third Party	Third Party Votes (%)	Other Votes (%)
71	INC	215 (53.48)	GGP	93 (23.13)	122 (30.35)	BJP	50 (12.44)	44 (10.95)
72	BJP	210 (54.83)	INC	138 (36.03)	72 (18.8)	GGP	8 (2.09)	27 (7.05)
73	INC	302 (43.08)	GGP	261 (37.23)	41 (5.85)	BJP	75 (10.7)	63 (8.99)
74	BJP	117 (47.76)	INC	87 (35.51)	30 (12.25)	GGP	15 (6.12)	26 (10.61)
75	GGP	366 (48.16)	INC	235 (30.92)	131 (17.24)	BJP	63 (8.29)	96 (12.63)
76	INC	327 (58.39)	BJP	141 (25.18)	186 (33.21)	GGP	18 (3.21)	74 (13.21)
77	INC	149 (54.78)	BJP	74 (27.21)	75 (27.57)	BSP	12 (4.41)	37 (13.6)
78	GGP	318 (47.53)	INC	188 (28.1)	130 (19.43)	BJP	80 (11.96)	83 (12.41)
79	INC	478 (65.21)	BJP	190 (25.92)	288 (39.29)	GGP	32 (4.37)	33 (4.5)
80	INC	453 (61.72)	BJP	229 (31.2)	224 (30.52)	GGP	19 (2.59)	33 (4.5)
81	INC	141 (73.44)	GGP	24 (12.5)	117 (60.94)	BJP	17 (8.85)	10 (5.21)
82	INC	463 (54.92)	GGP	238 (28.23)	225 (26.69)	BJP	84 (9.96)	58 (6.88)
83	GGP	370 (42.33)	INC	306 (35.01)	64 (7.32)	BJP	114 (13.04)	84 (9.61)
84	BJP	416 (53.33)	INC	277 (35.51)	139 (17.82)	GGP	44 (5.64)	43 (5.51)
85	GGP	317 (51.13)	INC	195 (31.45)	122 (19.68)	BJP	69 (11.13)	39 (6.29)
86	INC	201 (32.26)	GGP	195 (31.3)	6 (0.96)	BJP	178 (28.57)	49 (7.87)
87	INC	170 (65.89)	BJP	56 (21.71)	114 (44.18)	GGP	15 (5.81)	17 (6.59)
88	INC	113 (46.5)	GGP	87 (35.8)	26 (10.7)	BJP	32 (13.17)	11 (4.53)
89	INC	266 (68.56)	BJP	51 (13.14)	215 (55.42)	GGP	29 (7.47)	42 (10.82)
90	INC	371 (45.69)	GGP	198 (24.38)	173 (21.31)	BJP	179 (22.04)	64 (7.88)
91	INC	312 (46.15)	GGP	211 (31.21)	101 (14.94)	BJP	101 (14.94)	52 (7.69)
92	INC	266 (33.46)	BJP	246 (30.94)	20 (2.52)	GGP	226 (28.43)	57 (7.17)
93	INC	118 (40.41)	GGP	115 (39.38)	3 (1.03)	BJP	30 (10.27)	29 (9.93)
94	INC	192 (64.21)	GGP	61 (20.4)	131 (43.81)	BJP	17 (5.69)	29 (9.7)
95	INC	303 (40.73)	BJP	279 (37.5)	24 (3.23)	GGP	120 (16.13)	42 (5.65)
96	INC	343 (59.04)	BJP	195 (33.56)	148 (25.48)	GGP	28 (4.82)	15 (2.58)
97	INC	250 (50.51)	BJP	185 (37.37)	65 (13.14)	GGP	29 (5.86)	31 (6.26)
98	INC	265 (33.42)	GGP	256 (32.28)	9 (1.14)	BJP	178 (22.45)	94 (11.85)
99	INC	309 (46.4)	GGP	223 (33.48)	86 (12.92)	BJP	72 (10.81)	62 (9.31)
100	GGP	238 (36.28)	INC	229 (34.91)	9 (1.37)	BJP	142 (21.65)	47 (7.16)
101	GGP	228 (46.53)	INC	156 (31.84)	72 (14.69)	BJP	52 (10.61)	54 (11.02)
102	INC	494 (70.57)	BJP	74 (10.57)	420 (60)	GGP	65 (9.29)	67 (9.57)
103	BJP	276 (52.47)	INC	189 (35.93)	87 (16.54)	GGP	26 (4.94)	35 (6.65)
104	GGP	193 (49.74)	BJP	86 (22.16)	107 (27.58)	INC	72 (18.56)	37 (9.54)
105	INC	179 (50.56)	BJP	146 (41.24)	33 (9.32)	GGP	12 (3.39)	17 (4.8)
,								Contd

indiastatelections

Socio-Economic Amenities - Rural

Access to Education Facilities

	Number of Village (% of Population)								
Particulars	Available	Not Available	If Not Available (Distance of Nearest Facility)						
			Α	В	С				
Govt. Primary School	403 (99)	16 (1)	8 (0)	2 (0)	0 (0)				
Private Primary School	7 (5)	412 (95)	0 (0)	0 (0)	0 (0)				
Govt. Middle School	226 (75)	193 (25)	137 (18)	37 (4)	2 (0)				
Private Middle School	5 (4)	414 (96)	0 (0)	1 (0)	0 (0)				
Govt. Secondary School	39 (23)	380 (77)	155 (37)	134 (27)	73 (11)				
Private Secondary School	0 (0)	419 (100)	1 (0)	0 (0)	0 (0)				
Govt. Senior Secondary School	19 (14)	400 (86)	86 (24)	112 (25)	125 (24)				
Private Senior Secondary School	0 (0)	419 (100)	1 (0)	0 (0)	1 (0)				
Govt. Arts and Science Degree College	1 (1)	418 (99)	28 (9)	62 (18)	220 (53)				
Private Arts and Science Degree College	2 (2)	417 (98)	5 (1)	11 (2)	16 (1)				
Govt. Engineering College	0 (0)	419 (100)	1 (1)	1 (0)	317 (79)				
Private Engineering College	0 (0)	419 (100)	0 (0)	0 (0)	1 (0)				
Govt. Medicine College	0 (0)	419 (100)	3 (1)	0 (0)	352 (86)				
Private Medicine College	0 (0)	419 (100)	0 (0)	0 (0)	1 (0)				
Govt. Management Institute	0 (0)	419 (100)	2 (1)	0 (0)	322 (81)				
Private Management Institute	0 (0)	419 (100)	0 (0)	0 (0)	2 (0)				
Govt. Polytechnic	0 (0)	419 (100)	3 (1)	5 (1)	297 (76)				
Private Polytechnic	0 (0)	419 (100)	0 (0)	0 (0)	2 (0)				
Govt. Vocational Training School/ITI	2 (1)	417 (99)	18 (6)	29 (6)	304 (74)				
Private Vocational Training School/ITI	1 (0)	418 (100)	0 (0)	1 (0)	0 (0)				
Govt. Non Formal Training Centre	6 (2)	413 (98)	18 (5)	23 (3)	227 (56)				
Private Non Formal Training Centre	0 (0)	419 (100)	1 (0)	0 (0)	0 (0)				
Govt. School For Disabled	1 (0)	418 (100)	15 (5)	17 (3)	264 (69)				
Private School For Disabled	0 (0)	419 (100)	1 (0)	0 (0)	0 (0)				
Government Others	0 (0)	419 (100)	0 (0)	0 (0)	0 (0)				
Private Others	0 (0)	419 (100)	0 (0)	0 (0)	0 (0)				

Note : Distance A : Less than 5 km; B : Between 5-10 km; C : 10+ km.; Source : Data Analysis is based on 2011 Census.



DISCLAIMER

The Terms of Use and Disclaimer of Datanet India Private Limited (hereinafter referred to as "Datanet") for use of this analysis report of **Bindranawagarh Assembly Constituency (Bindranawagarh Vidhan Sabha)** :-

- 1. **Assembly Factbook**[™] is a Registered Trade Mark owned by Datanet.
- 2. All the maps are sketched and graphical representation only and have not been drawn to the scale and also not to represent the actual geographical area or boundary of the unit.
- 3. The data for the aforesaid analysis is based on authentic sources and has been culled from the various publications of Census, CSO and NSSO for district and block level data, various central and state government departments, Central & State Elections Commissions and the concerned Returning Officers' releases, Electoral Rolls, Election results and allied publications, internal assessment, surveys, estimates and analysis. Therefore, certain adjustment of data at micro level may have been done to arrive closer to the macro data.
- 4. Data have been provided on an "As Is" and "As AVAILABLE" basis
- 5. The colours shown in the maps or diagram and charts of a particular party, alliance or AC are indicative and do not represent them.
- 6. This publication which includes maps, sheets, graphs and data would be the property under copyright of Datanet only. The user may use these for its internal study, analysis and research purposes. It's public display, re-selling or any commercial uses by the user are not allowed.
- 7. Datanet has taken due care and caution in compilation and processing of data and allied information, but does not guarantee the accuracy, adequacy or completeness of any information/analysis and will be not responsible for any errors or omissions or for the results obtained from the use of such information/analysis.
- 8. All the contents for the publication have been culled from various authentic sources and Datanet reasonably believes such sources to be reliable, but does not make any representations, express or implied as to the accuracy or fitness of use of such information. The information or contents of the information/analysis do not constitute advice and should not be relied upon in making (or refraining from making) any decision. Any reliance placed upon the information provided by Datanet is the sole responsibility and strictly at the user's risk.
- 9. In no event will Datanet be liable for any damages (including, without limitation, damages for loss of business projects, or loss of profits) arising in contract, tort or otherwise from the use of or inability to use any of its contents, or from any action taken (or refrained from being taken) as a result of using the analysis or any of its contents. Datanet its directors, owners, editors, officials, employees, distributor and agents or any associate will not be liable for any errors in the information contained or any consequences arising from the use of the contents of the provided information/analysis.
- 10. If any provision of these terms and conditions is held invalid or illegal or unenforceable for any reason by any court of competent jurisdiction, such provision shall be severed and the remainder of provisions of the terms and conditions shall continue in full force and effect as if the Term of Use had been executed with the invalid, illegal or unenforceable provision eliminated.
- 11. If there are any discrepancies in the information provided, please bring it to attention of Datanet for suitable rectification measures.

Get Complete Book

At Datanet India eBooks Store

www.datanetindia-ebooks.com

or go directly at

http://www.datanetindiaebooks.com/Assembly_factbook/Chhattisgarh/Mahasamund/ Bindranawagarh

indiastatelections

