


Gujarat **Assembly Factbook**[™] Danilimda Assembly Constituency



Key Electoral Data of Danilimda Assembly Constituency (Vidhan Sabha)

(i) indiastat publications

Gujarat Assembly Factbook[™] Danilimda Assembly Constituency



Danilimda Vidhan Sabha

Editor & Director

Dr. R.K. Thukral

Research Editor

Dr. Shafeeq Rahman

Compiled, Researched and Published by

Datanet India Pvt. Ltd.

D-100, 1st Floor, Okhla Industrial Area, Phase-I, New Delhi- 110020. Ph.: 91-11- 43580781-84 Email : support@indiastatpublications.com Website : www.indiastatelections.com

Online Book Store :

www.indiastatpublications.com

Report No. : AFB/GJ-054-0125

ISBN: 978-93-5822-593-8

First Edition : January, 2018

Eighth Updated Edition : January, 2025

Price : Rs. 11500/-

US\$ 310

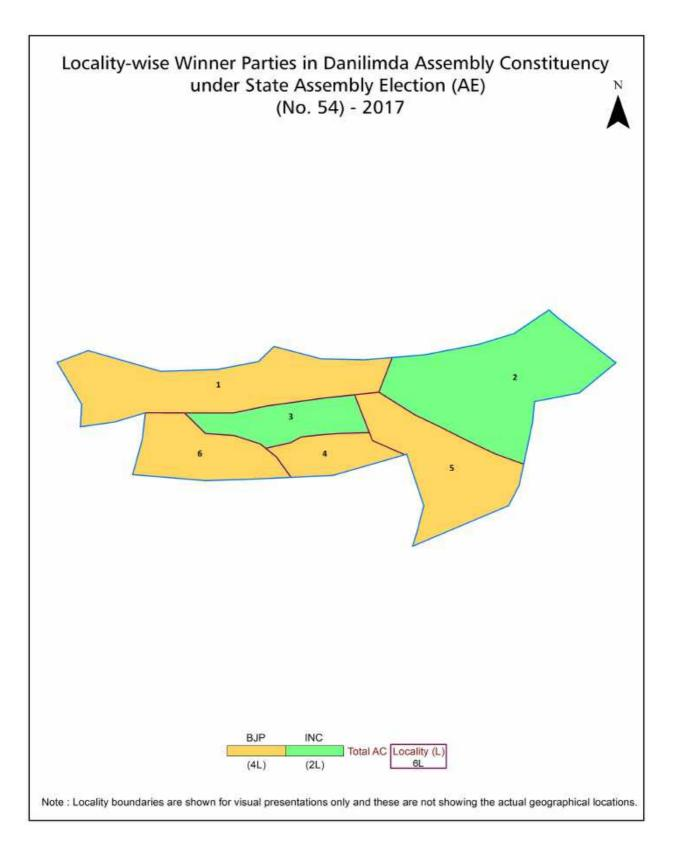
© Datanet India Pvt. Ltd.

All rights reserved. No part of this book may be reproduced, stored in a retrieval system or transmitted in any form or by any means, mechanical photocopying, photographing, scanning, recording or otherwise without the prior written permission of the publisher. Please refer to Disclaimer at page no. 169 for the use of this publication.

Printed in India

No.	Particulars	Page No.
1	Introduction Assembly Constituency - (Vidhan Sabha) at a Glance Features of Assembly as per Delimitation Commission of India (2008)	1-2
2	Location and Political Maps Location Map Boundaries of Assembly Constituency - (Vidhan Sabha) in District Boundaries of Assembly Constituency under Parliamentary Constituency - (Lok Sabha) Locality-wise Winner Parties- 2024, 2022, 2019, 2017, 2014, 2012 and 2009	3-11
3	Administrative Setup (2011) District Sub-district Towns Villages Inhabited Villages Uninhabited Villages Village Panchayat Intermediate Panchayat	12
4	Demographics (2011) Population Households Rural/Urban Population Sex Ratio (Total & 0-6 Years) Religious Population Social Population Literacy Rate	13
5	Electoral Features Important Dates of Last Elections Held Electors by Gender Service Electors Voters Voters Turnout Polling Stations & Average Number of Electors per Polling Station Electors by Age Group Present Elected Representatives	14-19
6	Historical Summary Election Results Vote Share of Major Parties Winning Margin (Number & Percentage) Polarity of Parties Summary Result of Assembly Segment of Parliamentary Elections 2024, 2019, 2014 and 2009 Summary Result of Assembly Elections 2022, 2017 and 2012	20-29
7	Polling Station Level Election Results Name and Number of Polling Station 2024, 2022, 2019, 2017, 2014, 2012 and 2009 Polling Station-wise Electors, Voters & Voters Turnout 2024, 2022, 2019, 2017, 2014, 2012 and 2009 Polling Station wise Elections Results 2024, 2022, 2019, 2017, 2014, 2012 and 2009	30-164
8	Share of Assembly Constituency Share of Assembly Constituency - (Vidhan Sabha) in State, District and Parliamentary Constituency - (Lok Sabha)	165
9	Abbreviation & Sources	167-168
10	Disclaimer	169

Location & Political Map



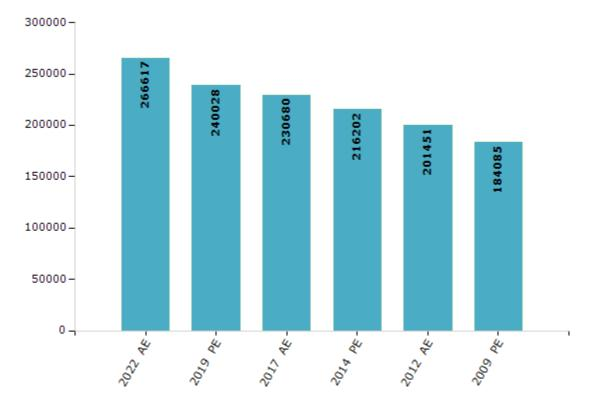


Electoral Features

Electors by Male & Female

Year	Male	Female	Others	Total	Year	Male	Female	Others	Total
2022 AE	138498	128106	13	266617	1998 AE	-	-	-	-
2019 PE	125249	114771	8	240028	1995 AE	-	-	-	-
2017 AE	120593	110082	5	230680	1990 AE	-	-	-	-
2014 PE	113675	102527	0	216202	1985 AE	-	-	-	-
2012 AE	106412	95039	0	201451	1980 AE	-	-	-	-
2009 PE	96365	87720	-	184085	1975 AE	-	-	-	-
2007 AE	-	-	-	-	1972 AE	-	-	-	-
2004 PE	-	-	-	-	1967 AE	-	-	-	-
2002 AE	-	-	-	-	1962 AE	-	-	-	-
1999 PE	-	-	-	-					

Number of Electors



Note : AE : Assembly Election, PE : Assembly Segment of Parliamentary Election

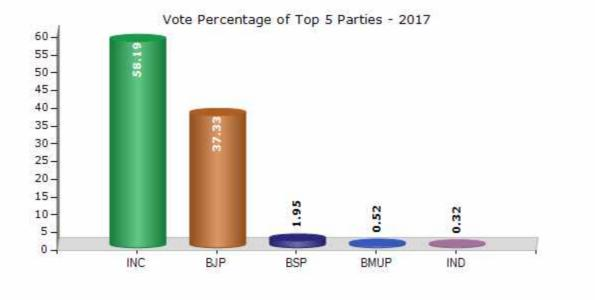




Historical Summary Election Results

Summary Result of Assembly Election - 2017

Candidate Name	Party	Votes	Votes %
Parmar Shailesh Manharbhai	INC	90691	58.19
Vaghela Jitendra Umakant (Jitubhai Vaghela)	ВЈР	58181	37.33
Makwana Nehal Amrutbhai	BSP	3034	1.95
Parmar Dipakbhai Pursottambhai	BMUP	806	0.52
Makwana Nitinbhai Rameshbhai	IND	505	0.32
Nagar Hemaben Mangabhai	IND	455	0.29
	NOTA	2182	1.4





Polling Station Level Election Results

Number and Name of Polling Stations (PS) (2022)

Number of Polling Stations	Name of Polling Stations
1	Rajpur Hirpur Goverment Chora, Room No 1, Near,Roji Cinema , Sarangapur, Ahmedabad
2	Rajpur Hirpur Goverment Chora, Room No.2, Near,Roji Cinema , Sarangapur, Ahmedabad
3	Amc Road Maintanance Store, Room No 1, Opp. Rozi Cinema, Sarangpur Circle, Ahmedabad
4	Amc Road Maintanance Store, Room No 2, Opp. Rozi Cinema, Sarangpur Circle, Ahmedabad
5	Divan Ballubhai High School, Room No 1, Near Abad Dairy, Kankaria, Ahmedabad
6	Vivekanand College, Room No 1, Opp. Raipur Darwaja, Raipur, Ahmedabad
7	Naranbhai Ranchodbhai Chauhan Mun. Library, Room No 1, Near Kantodia Garden, Kankaria, Ahmedabad
8	Vivekanand College, Room No 2, Opp. Raipur Darwaja, Raipur, Ahmedabad
9	Naranbhai Ranchodbhai Chauhan Mun. Library, Room No 2, Near Kantodia Garden, Kankaria, Ahmedabad
10	Naranbhai Ranchodbhai Chauhan Mun. Library, Room No 3, Near Kantodia Garden, Kankaria, Ahmedabad
11	Naranbhai Ranchodbhai Chauhan Mun. Library, Room No 4 (Partition- 1), Near Kantodia Garden, Kankaria, Ahmedabad
12	Zonal Office, Room No 1, North Zone, Near Liladhar Bhatt School, Baherampura, Ahmedabad
13	Divan Ballubhai High School, Room No 2, Near Abad Dairy, Kankaria, Ahmedabad
14	Divan Ballubhai High School, Room No 3, Near Abad Dairy, Kankaria, Ahmedabad
15	Kankaria Gujarati Shala No.1, Room No 1, Near Vedmandir, Kankaria, Ahmedabad
16	Anganwadi, Room No 1, Opp. Kankariya Hindi School No.2, Nr. Kantodiya Garden, Kankariya, Ahmedabad
17	Anganwadi, Room No.2, Opp. Kankariya Hindi School No.2, Nr. Kantodiya Garden, Kankariya, Ahmedabad
18	Baherampura Gujarati School No.1-2 And 11-12, Room No 1, Goutamnagar Char Rasta, Baherampura, Ahmedabad
19	Kankaria Gujarati School No.9-10, Room No 1, Near Majur Gam, Kankaria, Ahmedabad
20	Kankaria Gujarati School No.9-10, Room No 2, Near Majur Gam, Kankaria, Ahmedabad
21	Baherampura Gujarati School No.1-2 And 11-12, Room No 2, Goutamnagar Char Rasta, Baherampura, Ahmedabad

Number of Polling Stations	Name of Polling Stations
22	Public Health Office, Room No 1, Ward Office, Gauttamnagar Char Rasta, Baherampura, Ahmedabad
23	Public Health Office, Room No-3, Ward Office, Gauttamnagar Char Rasta, Baherampura, Ahmedabad
24	Public Health Office, Room No-4, Ward Office, Gauttamnagar Char Rasta, Baherampura, Ahmedabad
25	Baherampura Gujarati School No.1-2 And 11-12, Room No 3, Goutamnagar Char Rasta, Baherampura, Ahmedabad
26	Baherampura Gujarati School No.1-2 And 11-12, Room No 4, Goutamnagar Char Rasta, Baherampura, Ahmedabad
27	Kankaria Gujarati School No.9-10, Room No 3, Near Majur Gam, Kankaria, Ahmedabad
28	Kankaria Gujarati School No.9-10, Room No 4, Near Majur Gam, Kankaria, Ahmedabad
29	Kankaria Gujarati Shala No.1, Room No 2, Near Vedmandir, Kankaria, Ahmedabad
30	Kankaria Gujarati Shala No.1, Room No 3, Near Vedmandir, Kankaria, Ahmedabad
31	Naranbhai Ranchodbhai Chauhan Mun. Library, Room No 4, (Partition2), Near Kantodia Garden, Kankaria, Ahmedabad
32	Kankaria Gujarati School No.5-6, Room No 1, Near Middal Class Society, Kankaria, Ahmedabad
33	Kankaria Gujarati School No.5-6, Room No 2, Near Middal Class Society, Kankaria, Ahmedabad
34	Kankaria Gujarati Shala No.1, Room No 4, Near Vedmandir, Kankaria, Ahmedabad
35	Divan Ballubhai High School, Room No 4, Near Abad Dairy, Kankaria, Ahmedabad
36	Kankaria Gujarati Shala No.1, Room No 5, Near Vedmandir, Kankaria, Ahmedabad
37	Kankaria Gujarati School No.5-6, Room No 3, Near Middal Class Society, Kankaria, Ahmedabad
38	Kankaria Gujarati School No.9-10, Room No 5, Near Majur Gam, Kankaria, Ahmedabad
39	Kankaria Gujarati School No.5-6, Room No 4, Near Middal Class Society, Kankaria, Ahmedabad
40	Kankaria Gujarati School No.5-6, Room No 5, Near Middal Class Society, Kankaria, Ahmedabad
41	Kankaria Gujarati School No.7-8, Room No 1, Old Dhor Bajar, Kankaria, Ahmedabad
42	Kankaria Gujarati School No.7-8, Room No 2, Old Dhor Bajar, Kankaria, Ahmedabad

Contd....

Polling Station Level Election Results

Polling Station-wise Votes Secured by Overall Top Five Parties in Danilimda Assembly in Assembly Election (AE) under Ahmedabad West Parliamentary Constituency in Gujarat (2022)

Number of Polling Station	Shailesh Manubhai Parmar	Runner-up - Nareshbhai Shankarbhai Vyas (Satish Vyas) (BJP)	3rd - Kapadiya Dineshbhai Somabhai (AAP)	4th - Kaushi Kabahen Dilipbhai Parmar (AIMIM)	5th - Jamnaben Sureshbhai Vegda (IND)	ΝΟΤΑ	Other	Total Votes Secured
36	271	307	83	4	2	16	8	691
37	50	507	36	0	8	8	5	614
38	224	284	117	1	35	13	53	727
39	143	554	62	6	12	14	6	797
40	115	610	41	0	6	20	1	793
41	133	532	111	7	4	11	19	817
42	53	328	21	1	1	5	1	410
43	19	605	26	1	2	9	1	663
44	25	568	35	1	12	6	3	650
45	16	592	4	2	4	17	7	642
46	32	510	15	2	0	10	1	570
47	55	392	31	0	3	10	4	495
48	56	330	95	0	5	7	11	504
49	130	357	91	1	2	8	13	602
50	56	334	25	0	19	8	3	445
51	102	524	47	0	60	13	9	755
52	316	278	82	7	0	6	2	691
53	518	68	165	12	4	4	5	776
54	74	447	29	0	0	11	3	564
55	51	524	29	2	0	5	4	615
56	51	562	18	1	0	6	1	639
57	262	330	125	4	1	7	2	731
58	428	7	292	7	1	4	7	746
59	374	116	253	8	39	5	7	802
60	305	345	123	7	5	10	6	801
61	214	272	49	1	0	1	3	540
62	41	283	18	2	0	15	5	364
63	187	370	158	6	0	11	4	736
64	303	288	145	8	9	9	11	773
65	472	22	274	12	2	8	4	794
66	250	370	123	8	1	6	10	768
67	287	312	148	2	19	19	8	795
68	322	275	155	13	16	22	15	818
69	456	8	227	26	1	3	7	728
70	324	31	327	13	2	2	3	702

Contd....

Polling Station Level Election Results

Winner, Runner-up and 3rd Party Position & Winning Margin According to Polling Stations in Danilimda Assembly in Assembly Election (AE) under Ahmedabad West Parliamentary Constituency in Gujarat (2022)

72 INC 150 (35.05) AAP 109 (25.47) 41 (9.58) BJP 98 (22.9) 71 73 BJP 391 (51.31) INC 218 (28.61) 173 (22.7) AAP 105 (13.78) 4 74 AAP 347 (48.46) INC 331 (46.23) 16 (2.23) BJP 18 (2.51) 20	1 (6.71) (16.59) 48 (6.3) 0 (2.79) 5 (5.06) 1 (6.68) 9 (8.63) 1 (7.58) 4 (3.57)
73 BJP 391 (51.31) INC 218 (28.61) 173 (22.7) AAP 105 (13.78) 74 AAP 347 (48.46) INC 331 (46.23) 16 (2.23) BJP 18 (2.51) 24	48 (6.3) 0 (2.79) 5 (5.06) 1 (6.68) 9 (8.63) 1 (7.58)
74 AAP 347 (48.46) INC 331 (46.23) 16 (2.23) BJP 18 (2.51) 20	0 (2.79) 5 (5.06) 1 (6.68) 9 (8.63) 1 (7.58)
	5 (5.06) 1 (6.68) 9 (8.63) 1 (7.58)
75 AAP 219 (44.33) INC 180 (36.44) 39 (7.89) BJP 70 (14.17) 29	1 (6.68) 9 (8.63) 1 (7.58)
	9 (8.63) 1 (7.58)
76 INC 289 (37.83) BJP 250 (32.72) 39 (5.11) AAP 174 (22.77) 51	1 (7.58)
77 BJP 338 (42.25) INC 276 (34.5) 62 (7.75) AAP 117 (14.63) 69	
78 INC 167 (40.83) BJP 158 (38.63) 9 (2.2) AAP 53 (12.96) 31	4 (3.57)
79 BJP 288 (73.47) INC 62 (15.82) 226 (57.65) AAP 28 (7.14) 14	-
80 INC 296 (43.72) BJP 184 (27.18) 112 (16.54) AAP 164 (24.22) 33	3 (4.87)
81 INC 372 (56.88) AAP 258 (39.45) 114 (17.43) BJP 12 (1.83) 12	2 (1.83)
82 BJP 281 (35.3) INC 270 (33.92) 11 (1.38) AAP 177 (22.24) 64	8 (8.54)
83 INC 273 (37.97) BJP 222 (30.88) 51 (7.09) AAP 153 (21.28) 72	1 (9.87)
84 BJP 170 (41.26) AAP 114 (27.67) 56 (13.59) INC 110 (26.7) 14	8 (4.37)
85 INC 375 (48.39) BJP 150 (19.35) 225 (29.04) AAP 116 (14.97) 134	(17.29)
86 INC 352 (43.4) AAP 336 (41.43) 16 (1.97) BJP 82 (10.11) 44	1 (5.06)
87 BJP 226 (31.48) INC 221 (30.78) 5 (0.7) AAP 186 (25.91) 85	(11.84)
88 INC 200 (31.65) BJP 180 (28.48) 20 (3.17) AAP 152 (24.05) 100	(15.82)
89 INC 273 (37.71) AAP 214 (29.56) 59 (8.15) BJP 193 (26.66) 44	4 (6.08)
90 INC 314 (35.24) BJP 293 (32.88) 21 (2.36) AAP 151 (16.95) 133	(14.93)
91 BJP 239 (34.74) INC 225 (32.7) 14 (2.04) AAP 100 (14.53) 124	(18.02)
92 INC 381 (57.73) AAP 219 (33.18) 162 (24.55) AIMIM 30 (4.55) 30	0 (4.55)
93 INC 266 (50.47) AAP 125 (23.72) 141 (26.75) BJP 92 (17.46) 44	4 (8.35)
94 INC 348 (45.67) BJP 230 (30.18) 118 (15.49) AAP 140 (18.37) 44	4 (5.77)
95 INC 273 (37.19) BJP 221 (30.11) 52 (7.08) AAP 167 (22.75) 73	3 (9.95)
96 INC 295 (53.44) BJP 115 (20.83) 180 (32.61) AAP 99 (17.93) 44	3 (7.79)
97 INC 530 (60.16) AAP 219 (24.86) 311 (35.3) AIMIM 76 (8.63) 50	6 (6.36)
98 INC 268 (47.1) BJP 127 (22.32) 141 (24.78) AAP 91 (15.99) 83	(14.59)
99 INC 289 (36.35) BJP 254 (31.95) 35 (4.4) AAP 104 (13.08) 148	(18.62)
100 BJP 190 (63.76) INC 82 (27.52) 108 (36.24) AAP 12 (4.03) 32	14 (4.7)
101 INC 304 (57.47) AAP 105 (19.85) 199 (37.62) BJP 88 (16.64) 32	2 (6.05)
102 INC 537 (69.92) AAP 152 (19.79) 385 (50.13) BJP 53 (6.9) 24	6 (3.39)
103 INC 630 (75.36) AAP 155 (18.54) 475 (56.82) AIMIM 18 (2.15) 33	3 (3.95)
104 BJP 170 (30.14) INC 165 (29.26) 5 (0.88) AAP 165 (29.26) 64	(11.35)
105 INC 414 (59.91) AAP 167 (24.17) 247 (35.74) BJP 82 (11.87) 24	8 (4.05)

Contd....



DISCLAIMER

The Terms of Use and Disclaimer of Datanet India Private Limited (hereinafter referred to as "Datanet") for use of this analysis report of **Danilimda Assembly Constituency (Danilimda Vidhan Sabha)** :-

- 1. **Assembly Factbook**[™] is a Registered Trade Mark owned by Datanet.
- 2. All the maps are sketched and graphical representation only and have not been drawn to the scale and also not to represent the actual geographical area or boundary of the unit.
- 3. The data for the aforesaid analysis is based on authentic sources and has been culled from the various publications of Census, CSO and NSSO for district and block level data, various central and state government departments, Central & State Elections Commissions and the concerned Returning Officers' releases, Electoral Rolls, Election results and allied publications, internal assessment, surveys, estimates and analysis. Therefore, certain adjustment of data at micro level may have been done to arrive closer to the macro data.
- 4. Data have been provided on an "As Is" and "As AVAILABLE" basis
- 5. The colours shown in the maps or diagram and charts of a particular party, alliance or AC are indicative and do not represent them.
- 6. This publication which includes maps, sheets, graphs and data would be the property under copyright of Datanet only. The user may use these for its internal study, analysis and research purposes. It's public display, re-selling or any commercial uses by the user are not allowed.
- 7. Datanet has taken due care and caution in compilation and processing of data and allied information, but does not guarantee the accuracy, adequacy or completeness of any information/analysis and will be not responsible for any errors or omissions or for the results obtained from the use of such information/analysis.
- 8. All the contents for the publication have been culled from various authentic sources and Datanet reasonably believes such sources to be reliable, but does not make any representations, express or implied as to the accuracy or fitness of use of such information. The information or contents of the information/analysis do not constitute advice and should not be relied upon in making (or refraining from making) any decision. Any reliance placed upon the information provided by Datanet is the sole responsibility and strictly at the user's risk.
- 9. In no event will Datanet be liable for any damages (including, without limitation, damages for loss of business projects, or loss of profits) arising in contract, tort or otherwise from the use of or inability to use any of its contents, or from any action taken (or refrained from being taken) as a result of using the analysis or any of its contents. Datanet its directors, owners, editors, officials, employees, distributor and agents or any associate will not be liable for any errors in the information contained or any consequences arising from the use of the contents of the provided information/analysis.
- 10. If any provision of these terms and conditions is held invalid or illegal or unenforceable for any reason by any court of competent jurisdiction, such provision shall be severed and the remainder of provisions of the terms and conditions shall continue in full force and effect as if the Term of Use had been executed with the invalid, illegal or unenforceable provision eliminated.
- 11. If there are any discrepancies in the information provided, please bring it to attention of Datanet for suitable rectification measures.

Buy Online This Complete Book At

Datanet India eBooks Store

www.indiastatpublications.com

or go directly at

http://www.indiastatpublications.com/ Assembly_factbook/Gujarat/Ahmedabad_West/ Danilimda

indiastatelections

