

Jharkhand Assembly Factbook[™]

Ramgarh Assembly Constituency



Key Electoral Data of Ramgarh Assembly Constituency (Vidhan Sabha)



Jharkhand Assembly Factbook[™]

Ramgarh Assembly Constituency



Ramgarh Vidhan Sabha

Editor & Director

Dr. R.K. Thukral

Research Editor

Dr. Shafeeq Rahman

Compiled, Researched and Published by

Datanet India Pvt. Ltd.

D-100, 1st Floor, Okhla Industrial Area, Phase-I, New Delhi- 110020.

Ph.: 91-11- 43580781-84

Email: support@indiastatpublications.com Website: www.indiastatelections.com

Online Book Store:

www.indiastatpublications.com

Report No.: AFB/JH-23-0125

ISBN: 978-93-5313-014-5

First Edition: January, 2018

Eighth Updated Edition: January, 2025

Price: Rs. 11500/-

US\$ 310

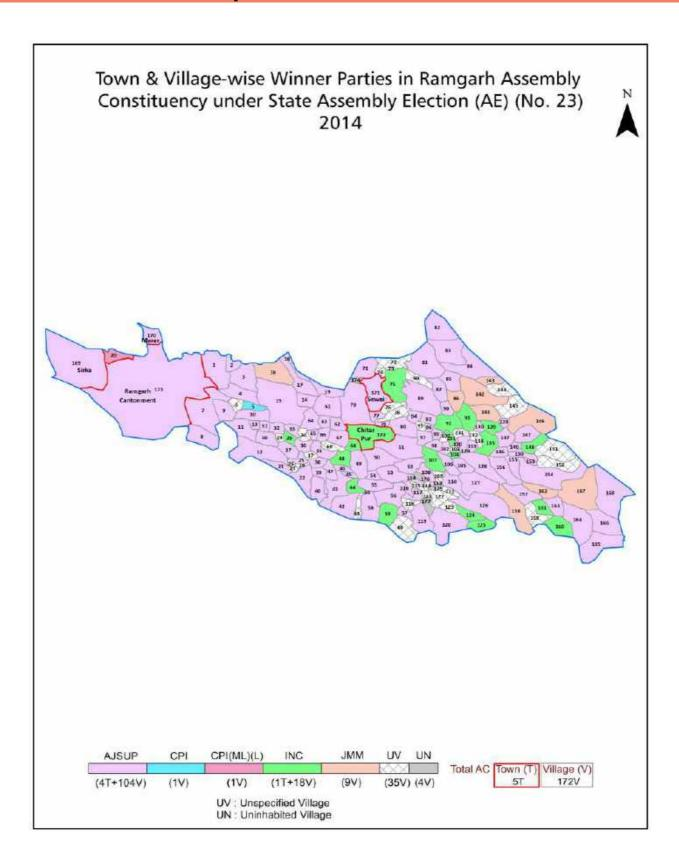
© Datanet India Pvt. Ltd.

All rights reserved. No part of this book may be reproduced, stored in a retrieval system or transmitted in any form or by any means, mechanical photocopying, photographing, scanning, recording or otherwise without the prior written permission of the publisher. Please refer to Disclaimer at page no. 268 for the use of this publication.

Printed in India

No.	Particulars	Page No.		
_	Introduction			
1	Assembly Constituency - (Vidhan sabha) at a Glance Features of Assembly as per Delimitation Commission of India (2008)	1-2		
	Location and Political Maps			
2	Location Map Boundaries of Assembly Constituency - (Vidhan sabha) in District Boundaries of Assembly Constituency under Parliamentary Constituency - (Lok sabha) Town & Village-wise Winner Parties - 2024-PE, 2024-AE, 2019-PE, 2019-AE, 2014-PE, 2014-AE, 2009-PE and 2009-AE	3-11		
	Administrative Setup (2011)			
3	District Sub-district Towns Villages Inhabited Villages Uninhabited Villages Village Panchayat Intermediate Panchayat	12-20		
	Demographics (2011)			
4	Population Households Rural/Urban Population Towns and Villages by Population Size Sex Ratio (Total & 0-6 Years) Religious Population Social Population Literacy Rate	21-22		
	Electoral Features			
5	Important Dates of Last Elections Held Electors by Gender Service Electors Voters Voters Turnout Polling Stations & Average Number of Electors per Polling Station Electors by Age Group Present Elected Representatives	23-28		
	Historical Summary Election Results			
6	Vote Share of Major Parties Winning Margin (Number & Percentage) Polarity of Parties Summary Result of Assembly Segment of Parliamentary Elections 2024, 2019, 2014, 2009 and 2004 Summary Result of Assembly Elections 2024, 2019, 2014, 2009 and 2005	29-40		
	Polling Station Level Election Results			
7	Name and Number of Polling Station 2024-PE, 2024-AE, 2019-PE, 2019-AE, 2014-PE, 2014-AE, 2009-PE and 2009-AE Polling Station-wise Electors, Voters & Voters Turnout 2024-PE, 2024-AE, 2019-PE, 2019-AE, 2014-PE, 2014-AE, 2009-PE and 2009-AE Polling Station wise Elections Results 2024-PE, 2024-AE, 2019-PE, 2019-AE, 2014-PE, 2014-AE, 2009-PE and 2009-AE	41-245		
	Share of Assembly Constituency			
8	Share of Assembly Constituency - (Vidhan sabha) in State, District and Parliamentary Constituency - (Lok sabha)	246		
	Socio-Economic Amenities (2011)			
9	Access to Administrative Units Agricultural, Manufacturing and Industrial Commodities Demographic Indicators Education Health & Manpower Drinking Water Supply Sanitation Entertainment and Recreations Infrastructure Power Food Allocation Distribution and Marketing of Agriculture Commodities Infrastructure Transport and Road Infrastructure Communication Banking and Financial Services Land Use Irrigation Source			
10	Abbreviation & Sources	264-266		
11	Disclaimer	268		

Location & Political Map



Administrative Setup

List of Village Panchayat & Intermediate Panchayat (Block) Name - 2011

Village Name	Village Panchayat Name	Intermediate Panchayat Name
Aonradih	Uparbarga	Gola
Bagha Kudar	Purab Dih	Gola
Bagrai	Patamdaga	Dulmi
Bahatu	Jamira	Dulmi
Bamhan Sagatu	Sutri	Gola
Banda	Banda	Gola
Bankheta	Dohakatu	Ramgarh
Bantara	Kumhar Daga	Gola
Bardiha	Bariatu	Gola
Bargutu	Purabdih	Gola
Bariatu	Bariatu	Gola
Barki Koiya	Bariatu	Gola
Barki Pona	Barkipona	Chitarpur
Barki Sarla	Sangrampur	Gola
Barlanga	Barlanga	Gola
Barlong	Barlong	Ramgarh
Barobing	Borobing	Chitarpur
Betul Kalan	Betul Kalan	Gola
Betul Khurd	Betul Kalan	Gola
Bhaipur	Dulmi	Dulmi
Bhalu	Siru	Dulmi
Bhubhui	Hesapora	Gola
Bhuchungdih	Bhuchungdih	Chitarpur
Bhuinya Sagatu	Sutri	Gola
Bisa	Betul Kalan	Gola
Biyang	Kulhi	Dulmi
Biyang	Hupu	Gola
Bonga Sauri	Honhe	Dulmi
Bongai	Patamdaga	Dulmi

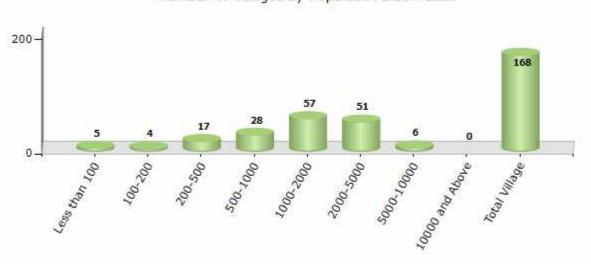


Demographics

Number of Villages by Population Size - 2011

Less than 100	100- 200	200- 500	500- 1000	1000- 2000	2000- 5000	5000- 10000	10000 and Above	Total Village
5	4	17	28	57	51	6	0	168

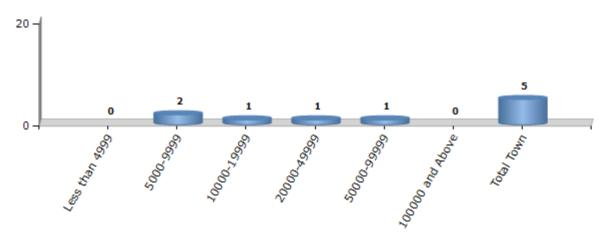
Number of Villages by Population Size - 2011



Number of Towns by Population Size - 2011

Less than	5000-9999	10000-	20000-	50000-	100000 and	Total
4999		19999	49999	99999	Above	Town
0	2	1	1	1	0	5

Number of Towns by Population Size - 2011

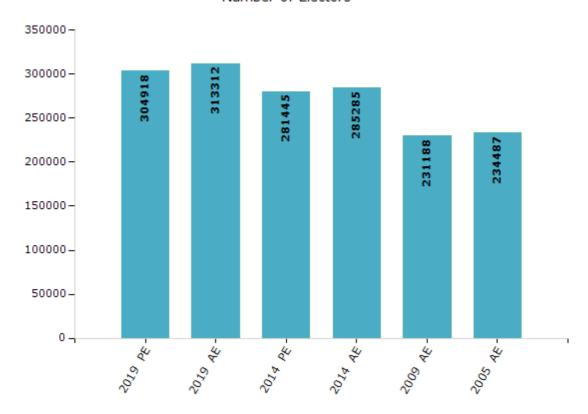


Electoral Features

Electors by Male & Female

Year	Male	Female	Others	Total	Year	Male	Female	Others	Total
2019 PE	161084	143830	4	304918	2009 PE	-	-	-	-
2019 AE	164512	148798	2	313312	2009 AE	124950	106238	-	231188
2014 PE	148776	132669	0	281445	2005 AE	126815	107672	-	234487
2014 AE	150786	134499	0	285285	2004 PE	-	-	-	-

Number of Electors



Note: AE: Assembly Election, PE: Assembly Segment of Parliamentary Election

Historical Summary Election Results

Summary Result of Assembly Election - 2014

Candidate Name	Party	Votes	Votes %
Chandra Prakash Choudhary	AJSUP	98987	49.06
Shahzada Anwar	INC	45169	22.39
Binod Kisku	JMM	25721	12.75
Shankar Chowdhury	IND	7888	3.91
Bhognath Ohdar	CPI	4627	2.29
Devki Nandan Bediya	CPI(ML)(L)	3381	1.68
Dharmendra Prasad	IND	3042	1.51
Sanjiv Kumar	IND	2544	1.26
Vijay Jaiswal	JVM	1967	0.97
Rajesh Kumar	IND	1869	0.93
Tuleshwar Kumar Paswan	IND	1169	0.58
Manju Joshi	IND	1015	0.5
Dwarika Prasad	JBSP	1005	0.5
Nageshwar Saw	IND	592	0.29
Anand Kishor Mahto	IND	546	0.27
Shahzada Akram	SP	493	0.24
Bhola Nath Dey	DESP	404	0.2
	NOTA	1331	0.66

Polling Station Level Election Results

Number and Name of Polling Stations (PS) (2019 AE)

Number of Polling Stations	Name of Polling Stations	Number of Polling Stations	Name of Polling Stations
1	Chhavani Parishad Kanya Madhya Vidyalay, Subhash Chowk, Ramgarh East Part	22	Rajkiya Buniyadi Vidyalay, Ramgarh
2	Chhavani Parishad Kanya Madhya Vidyalay, Subhash Chowk, Ramgarh West Part	23	Madhya Vidyalay, Koyri Tola East Part Room No.1
3	Chhavani Parisad Utkramit Uccha Vidyalay, Naisaray Room No. 1	24	Madhya Vidyalay, Koyri Tola East Part Room No.2
4	Chhavani Parisad Utkramit Uccha Vidyalay, Naisaray Room No. 2	25	Madhya Vidyalay, Koyri Tola West Part Room No.3
5	Chhavani Parisad Utkramit Uccha Vidyalay, Naisaray Room No. 3	26	Madhya Vidyalay, Koyri Tola West Part Room No.4
6	Chhavani Parisad Utkramit Uccha Vidyalay, Naisaray Room No. 4	27	Chhavani Parishad Utkarmit Madhaya Vidyalay, Koyri Tola Ramgarh East Part
7	Rajkiya Aadarsh Madhya Vidyalay, Ranchi Road Room No. 1	28	Chhavani Parishad Utkarmit Madhaya Vidyalay, Koyri Tola Ramgarh West Part
8	Rajkiya Aadarsh Madhya Vidyalay, Ranchi Road Room No. 2	29	Madarsa Sodagar Tola, Ramgarh Room No. 1
9	Rajkiya Aadarsh Madhya Vidyalay, Ranchi Road Room No. 3	30	Madarsa Sodagar Tola, Ramgarh Room No. 2
10	Gandhi Smarak +2 Ucha Vidyalay, Ramgarh North Part	31	Chhavani Parishad Kanya Prathmik Vidyalay, Staff Quarter East Part
11	Gandhi Smarak +2 Ucha Vidyalay, Ramgarh South Part	32	Chhavani Parishad Kanya Prathmik Vidyalay, Staff Quarter West Part
12	D.U. Mission Prathmik Vidyalay, Ramgarh West Part	33	Rajya Samposhit Balika Ucch Vidyalay, Ramgarh Room No. 1
13	D.U. Mission Prathmik Vidyalay, Ramgarh East Part	34	Rajya Samposhit Balika Ucch Vidyalay, Ramgarh Room No. 2
14	Rastriya Ucha Path Ka Karyalay Bhawan, Naisaray	35	Ramgarh Ucha Vidyalay, Koyri Tola Room No.1
15	Anganwadi Kendra Naisaray	36	Ramgarh Ucha Vidyalay, Koyri Tola Room No.2
16	Madarsha, Naisaray	37	Ramgarh Ucha Vidyalay Koyri Tola Room No.3
17	Rajkiya Prathmik Vidhyalay, Golpar, Ramgarh Room No. 1	38	Ramgarh Ucha Vidyalay Koyri Tola Room No.4
18	Rajkiya Prathmik Vidhyalay, Golpar, Ramgarh Room No. 2	39	Ramgarh Ucha Vidyalay Koyri Tola Room No.5
19	Samudayik Bhawan, Golpar, Ramgarh	40	Agarwal Dharmshala, Gola Road Room No. 1
20	Bhagat Singh Club, Golpar, Ramgarh	41	Agarwal Dharmshala, Gola Road Room No. 2
21	Anchal Nirikshak Ka Karyalay, Jhanda Chowk, Ramgarh	42	Karyalay Jila Saksharta Samiti Ramgarh Contd



Polling Station Level Election Results

Polling Station-wise Votes Secured by Overall Top Five Parties in Ramgarh Assembly in Assembly Election (AE) under Hazaribagh Parliamentary Constituency in Jharkhand (2019)

Number of Polling Station	Winner - Mamta Devi (INC)	Runner-up - Sunita Choudhary (AJSUP)	3rd - Rananjay Kumar @ Kuntu Babu (BJP)	4th - Ajit Kumar @ Bablu Kushwaha (IND)	5th - Khurshid Ahmad Quraishi (CPI)	NOTA	Other	Total Votes Secured
36	206	244	160	15	1	2	21	649
37	94	106	192	4	2	1	24	423
38	178	75	214	4	1	1	7	480
39	188	89	232	8	4	4	18	543
40	254	134	224	25	2	2	28	669
41	117	118	260	14	3	5	6	523
42	176	109	252	5	1	4	8	555
43	163	93	182	2	1	3	22	466
44	193	163	383	5	9	3	13	769
45	172	160	220	2	1	2	19	576
46	189	148	215	6	6	1	38	603
47	147	126	330	1	0	7	19	630
48	129	149	296	4	6	5	16	605
49	116	81	236	0	3	4	11	451
50	85	75	230	0	1	4	10	405
51	456	255	212	10	3	6	35	977
52	133	84	228	6	0	3	9	463
53	97	156	211	7	2	3	13	489
54	158	90	425	3	5	2	23	706
55	97	63	323	2	1	1	19	506
56	179	173	125	11	6	2	108	604
57	191	159	92	6	4	1	45	498
58	191	241	111	10	3	2	28	586
59	197	199	195	3	2	1	48	645
60	125 213	149 132	154 86	8 5	3	2	20 36	461 485
61 62	213	234	81	14	9	13	71	651
63	273	100	86	3	14	0		503
64	2/3	58	34	3	14	3	27 28	394
65	195	31	42	0	12	1	20	394
66	135	335	28	8	3	0	23	532
67	219	175	56	5	3	2	31	492
68	347	175	82	8	5	1	54	652
69	294	95	41	3	4	0	23	460
70	229	167	133	9	13	2	80	633
		107	133		13			Contd



Polling Station Level Election Results

Winner, Runner-up and 3rd Party Position & Winning Margin According to Polling Stations in Ramgarh Assembly in Assembly Election (AE) under Hazaribagh Parliamentary Constituency in Jharkhand (2019)

Polling Station Number	Winner Party	Winner Votes (%)	Runner- up Party	Runner- up Votes (%)	Winning Margin Votes (%)	Third Party	Third Party Votes (%)	Other Votes (%)
71	AJSUP	259 (36.22)	INC	227 (31.75)	32 (4.47)	ВЈР	140 (19.58)	89 (12.45)
72	ВЈР	153 (38.83)	INC	136 (34.52)	17 (4.31)	AJSUP	90 (22.84)	15 (3.81)
73	INC	224 (49.78)	ВЈР	140 (31.11)	84 (18.67)	AJSUP	61 (13.56)	25 (5.56)
74	INC	222 (42.45)	ВЈР	166 (31.74)	56 (10.71)	AJSUP	66 (12.62)	69 (13.19)
75	INC	153 (48.88)	ВЈР	111 (35.46)	42 (13.42)	AJSUP	32 (10.22)	17 (5.43)
76	INC	303 (51.71)	AJSUP	119 (20.31)	184 (31.4)	ВЈР	114 (19.45)	50 (8.53)
77	INC	251 (46.48)	ВЈР	174 (32.22)	77 (14.26)	AJSUP	94 (17.41)	21 (3.89)
78	INC	252 (43.98)	ВЈР	179 (31.24)	73 (12.74)	AJSUP	91 (15.88)	51 (8.9)
79	INC	377 (52.29)	AJSUP	150 (20.8)	227 (31.49)	ВЈР	113 (15.67)	81 (11.23)
80	INC	277 (40.74)	AJSUP	185 (27.21)	92 (13.53)	ВЈР	102 (15)	116 (17.06)
81	AJSUP	232 (34.73)	ВЈР	199 (29.79)	33 (4.94)	INC	185 (27.69)	52 (7.78)
82	AJSUP	374 (46.46)	ВЈР	241 (29.94)	133 (16.52)	INC	116 (14.41)	74 (9.19)
83	ВЈР	331 (55.72)	AJSUP	149 (25.08)	182 (30.64)	INC	71 (11.95)	43 (7.24)
84	ВЈР	163 (61.74)	INC	42 (15.91)	121 (45.83)	AJSUP	42 (15.91)	17 (6.44)
85	AJSUP	430 (42.45)	INC	408 (40.28)	22 (2.17)	BJP	75 (7.4)	100 (9.87)
86	AJSUP	361 (41.3)	INC	353 (40.39)	8 (0.91)	IND (AK)	38 (4.35)	122 (13.96)
87	INC	339 (44.49)	AJSUP	326 (42.78)	13 (1.71)	ВЈР	20 (2.62)	77 (10.1)
88	INC	497 (61.82)	AJSUP	208 (25.87)	289 (35.95)	IND (AK)	30 (3.73)	69 (8.58)
89	INC	362 (57.37)	AJSUP	187 (29.64)	175 (27.73)	ВЈР	29 (4.6)	53 (8.4)
90	INC	321 (58.47)	AJSUP	164 (29.87)	157 (28.6)	ВЈР	13 (2.37)	51 (9.29)
91	INC	598 (57.89)	AJSUP	266 (25.75)	332 (32.14)	ВЈР	71 (6.87)	98 (9.49)
92	AJSUP	431 (51.62)	INC	305 (36.53)	126 (15.09)	ВЈР	30 (3.59)	69 (8.26)
93	INC	368 (52.57)	AJSUP	228 (32.57)	140 (20)	ВЈР	30 (4.29)	74 (10.57)
94	AJSUP	593 (56.16)	INC	313 (29.64)	280 (26.52)	ВЈР	73 (6.91)	77 (7.29)
95	AJSUP	374 (48.2)	INC	280 (36.08)	94 (12.12)	ВЈР	68 (8.76)	54 (6.96)
96	INC	317 (46.14)	AJSUP	249 (36.24)	68 (9.9)	ВЈР	74 (10.77)	47 (6.84)
97	AJSUP	384 (52.97)	INC	252 (34.76)	132 (18.21)	ВЈР	27 (3.72)	62 (8.55)
98	INC	188 (48.21)	AJSUP	124 (31.79)	64 (16.42)	ВЈР	38 (9.74)	40 (10.26)
99	INC	199 (44.82)	AJSUP	119 (26.8)	80 (18.02)	ВЈР	52 (11.71)	74 (16.67)
100	INC	285 (51.63)	AJSUP	180 (32.61)	105 (19.02)	CPI	18 (3.26)	69 (12.5)
101	AJSUP	206 (43.1)	INC	169 (35.36)	37 (7.74)	ВЈР	29 (6.07)	74 (15.48)
102	INC	371 (43.96)	AJSUP	334 (39.57)	37 (4.39)	ВЈР	33 (3.91)	106 (12.56)
103	AJSUP	247 (42.81)	INC	246 (42.63)	1 (0.18)	ВЈР	30 (5.2)	54 (9.36)
104	INC	508 (60.55)	AJSUP	172 (20.5)	336 (40.05)	ВЈР	39 (4.65)	120 (14.3)
105	INC	193 (37.99)	ВЈР	171 (33.66)	22 (4.33)	AJSUP	106 (20.87)	38 (7.48)



Socio-Economic Amenities - Rural

Access to Education Facilities

	Number of Villages (% of Population)							
Particulars	Available	Not Available	If Not Available (Distance of Nearest Facility)					
			A	В	С			
Govt. Primary School	155 (98)	13 (2)	5 (1)	6 (1)	1 (0)			
Private Primary School	20 (20)	148 (80)	0 (0)	0 (0)	0 (0)			
Govt. Middle School	79 (66)	89 (34)	57 (21)	20 (9)	1 (0)			
Private Middle School	14 (14)	154 (86)	4 (1)	0 (0)	0 (0)			
Govt. Secondary School	25 (24)	143 (76)	68 (33)	59 (33)	10 (4)			
Private Secondary School	8 (11)	160 (89)	1 (0)	1 (1)	0 (0)			
Govt. Senior Secondary School	7 (9)	161 (91)	36 (18)	59 (34)	43 (26)			
Private Senior Secondary School	5 (8)	163 (92)	6 (2)	4 (2)	0 (0)			
Govt. Arts and Science Degree College	3 (5)	165 (95)	12 (7)	26 (16)	103 (61)			
Private Arts and Science Degree College	0 (0)	168 (100)	3 (1)	13 (5)	8 (5)			
Govt. Engineering College	0 (0)	168 (100)	0 (0)	2 (1)	132 (79)			
Private Engineering College	0 (0)	168 (100)	0 (0)	0 (0)	34 (21)			
Govt. Medicine College	0 (0)	168 (100)	0 (0)	0 (0)	168 (100)			
Private Medicine College	0 (0)	168 (100)	0 (0)	0 (0)	0 (0)			
Govt. Management Institute	0 (0)	168 (100)	0 (0)	0 (0)	168 (100)			
Private Management Institute	0 (0)	168 (100)	0 (0)	0 (0)	0 (0)			
Govt. Polytechnic	0 (0)	168 (100)	0 (0)	1 (0)	167 (100)			
Private Polytechnic	0 (0)	168 (100)	0 (0)	0 (0)	0 (0)			
Govt. Vocational Training School/ITI	0 (0)	168 (100)	0 (0)	0 (0)	168 (100)			
Private Vocational Training School/ITI	0 (0)	168 (100)	0 (0)	0 (0)	0 (0)			
Govt. Non Formal Training Centre	0 (0)	168 (100)	0 (0)	8 (7)	160 (93)			
Private Non Formal Training Centre	0 (0)	168 (100)	0 (0)	0 (0)	0 (0)			
Govt. School For Disabled	1 (1)	167 (99)	0 (0)	0 (0)	0 (0)			
Private School For Disabled	0 (0)	168 (100)	0 (0)	0 (0)	0 (0)			
Government Others	0 (0)	168 (100)	2 (2)	18 (12)	145 (83)			
Private Others	1 (1)	167 (99)	0 (0)	0 (0)	2 (2)			

Note : Distance A : Less than 5 km; B : Between 5-10 km; C : 10+ km.; Source : Data Analysis is based on 2011 Census.



DISCLAIMER

The Terms of Use and Disclaimer of Datanet India Private Limited (hereinafter referred to as "Datanet") for use of this analysis report of **Ramgarh Assembly Constituency (Ramgarh Vidhan Sabha)**:-

- 1. **Assembly Factbook™** is a Registered Trade Mark owned by Datanet.
- 2. All the maps are sketched and graphical representation only and have not been drawn to the scale and also not to represent the actual geographical area or boundary of the unit.
- 3. The data for the aforesaid analysis is based on authentic sources and has been culled from the various publications of Census, CSO and NSSO for district and block level data, various central and state government departments, Central & State Elections Commissions and the concerned Returning Officers' releases, Electoral Rolls, Election results and allied publications, internal assessment, surveys, estimates and analysis. Therefore, certain adjustment of data at micro level may have been done to arrive closer to the macro data.
- 4. Data have been provided on an "As Is" and "As AVAILABLE" basis
- 5. The colours shown in the maps or diagram and charts of a particular party, alliance or AC are indicative and do not represent them.
- 6. This publication which includes maps, sheets, graphs and data would be the property under copyright of Datanet only. The user may use these for its internal study, analysis and research purposes. It's public display, re-selling or any commercial uses by the user are not allowed.
- 7. Datanet has taken due care and caution in compilation and processing of data and allied information, but does not guarantee the accuracy, adequacy or completeness of any information/analysis and will be not responsible for any errors or omissions or for the results obtained from the use of such information/analysis.
- 8. All the contents for the publication have been culled from various authentic sources and Datanet reasonably believes such sources to be reliable, but does not make any representations, express or implied as to the accuracy or fitness of use of such information. The information or contents of the information/analysis do not constitute advice and should not be relied upon in making (or refraining from making) any decision. Any reliance placed upon the information provided by Datanet is the sole responsibility and strictly at the user's risk.
- 9. In no event will Datanet be liable for any damages (including, without limitation, damages for loss of business projects, or loss of profits) arising in contract, tort or otherwise from the use of or inability to use any of its contents, or from any action taken (or refrained from being taken) as a result of using the analysis or any of its contents. Datanet its directors, owners, editors, officials, employees, distributor and agents or any associate will not be liable for any errors in the information contained or any consequences arising from the use of the contents of the provided information/analysis.
- 10. If any provision of these terms and conditions is held invalid or illegal or unenforceable for any reason by any court of competent jurisdiction, such provision shall be severed and the remainder of provisions of the terms and conditions shall continue in full force and effect as if the Term of Use had been executed with the invalid, illegal or unenforceable provision eliminated.
- 11. If there are any discrepancies in the information provided, please bring it to attention of Datanet for suitable rectification measures.

Buy Online This Complete Book At

Datanet India eBooks Store

www.indiastatpublications.com

or go directly at

http://www.indiastatpublications.com/ Assembly_factbook/Jharkhand/Hazaribagh/ Ramgarh indiastatelections

