

Jharkhand Assembly Factbook[™]

Lohardaga Assembly Constituency



Key Electoral Data of Lohardaga Assembly Constituency (Vidhan Sabha)



Jharkhand Assembly Factbook™

Lohardaga Assembly Constituency



Lohardaga Vidhan Sabha

Editor & Director

Dr. R.K. Thukral

Research Editor

Dr. Shafeeq Rahman

Compiled, Researched and Published by

Datanet India Pvt. Ltd.

D-100, 1st Floor, Okhla Industrial Area, Phase-I, New Delhi- 110020.

Ph.: 91-11- 43580781-84

Email: support@indiastatpublications.com Website: www.indiastatelections.com

Online Book Store:

www.indiastatpublications.com

Report No.: AFB/JH-72-0125

ISBN: 978-93-5301-998-3

First Edition: January, 2018

Eighth Updated Edition: January, 2025

Price: Rs. 11500/-

US\$ 310

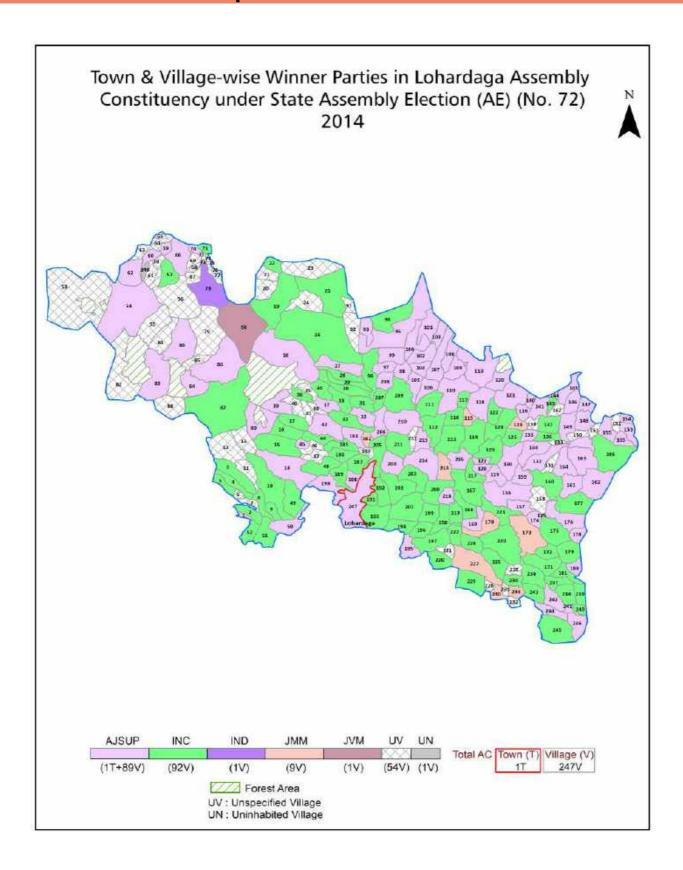
© Datanet India Pvt. Ltd.

All rights reserved. No part of this book may be reproduced, stored in a retrieval system or transmitted in any form or by any means, mechanical photocopying, photographing, scanning, recording or otherwise without the prior written permission of the publisher. Please refer to Disclaimer at page no. 220 for the use of this publication.

Printed in India

No.	Particulars	Page No.			
	Introduction				
1	Assembly Constituency - (Vidhan sabha) at a Glance Features of Assembly as per Delimitation Commission of India (2008)	1-2			
	Location and Political Maps				
2	Location Map Boundaries of Assembly Constituency - (Vidhan sabha) in District Boundaries of Assembly Constituency under Parliamentary Constituency - (Lok sabha) Town & Village-wise Winner Parties- 2024-PE, 2024-AE, 2019-PE, 2019-AE, 2014-PE, 2014-AE and 2009-PE	3-11			
	Administrative Setup (2011)				
3	District Sub-district Towns Villages Inhabited Villages Uninhabited Villages Village Panchayat Intermediate Panchayat	12-24			
	Demographics (2011)				
4	Population Households Rural/Urban Population Towns and Villages by Population Size Sex Ratio (Total & 0-6 Years) Religious Population Social Population Literacy Rate	25-26			
	Electoral Features				
5	Important Dates of Last Elections Held Electors by Gender Service Electors Voters Voters Turnout Polling Stations & Average Number of Electors per Polling Station Electors by Age Group Present Elected Representatives	27-32			
	Historical Summary Election Results				
6	Vote Share of Major Parties Winning Margin (Number & Percentage) Polarity of Parties Summary Result of Assembly Segment of Parliamentary Elections 2024, 2019, 2014, 2009 and 2004 Summary Result of Assembly Elections 2024, 2019, 2014, 2009 and 2005	33-44			
	Polling Station Level Election Results				
7	Name and Number of Polling Station 2024-PE, 2024-AE, 2019-PE, 2019-AE, 2014-PE, 2014-AE and 2009-PE Polling Station-wise Electors, Voters & Voters Turnout 2024-PE, 2024-AE, 2019-PE, 2019-AE, 2014-PE, 2014-AE and 2009-PE Polling Station wise Elections Results 2024-PE, 2024-AE, 2019-PE, 2019-AE, 2014-PE, 2014-AE and 2009-PE	45-196			
	Share of Assembly Constituency				
8	Share of Assembly Constituency - (Vidhan sabha) in State, District and Parliamentary Constituency - (Lok sabha)	197			
	Socio-Economic Amenities (2011)				
9	Access to Administrative Units Agricultural, Manufacturing and Industrial Commodities Demographic Indicators Education Health & Manpower Drinking Water Supply Sanitation Entertainment and Recreations Infrastructure Power Food Allocation Distribution and Marketing of Agriculture Commodities Infrastructure Transport and Road Infrastructure Communication Banking and Financial Services Land Use Irrigation Source				
10	Abbreviation & Sources	214-216			
11	Disclaimer	218			

Location & Political Map



Administrative Setup

List of Village Panchayat & Intermediate Panchayat (Block) Name - 2011

Village Name	Village Panchayat Name	Intermediate Panchayat Name
Agardih	Hisri	Kisko
Aine	Bagha	Lohardaga
Akasi	Akashi	Bhandra
Ambapawa	Devdariya	Peshrar
Ambera	Udrangi	Bhandra
Anandpur	Bethath	Kisko
Areya	Areya	Kisko
Arkosa	Arkosa	Lohardaga
Bagha	Bagha	Lohardaga
Baghi	Gunri	Kairo
Bagru	Bagru	Kisko
Bahabar	Siram	Kisko
Baimari	Udrangi	Bhandra
Bakarni	Bhatkhijri	Lohardaga
Baksi	Manho	Lohardaga
Bamandiha	Nigni	Lohardaga
Bamhandiha	Baragai	Bhandra
Banda	Akashi	Bhandra
Banduwa	Barki Chanpi	Kuru
Banjarkisko	Manho	Lohardaga
Banpur	Kharmi	Kisko
Baragain	Baragain	Bhandra
Barantpur	Hirhi	Lohardaga
Barchorgain	Hisri	Kisko
Bardin	Udmuru	Kuru
Bariatu	Devdariya	Peshrar
Baridih	Kolsiyari	Kuru
Barkichanpi	Badki Chanpi	Kuru
Barmartola Itra	Urumuru	Kuru

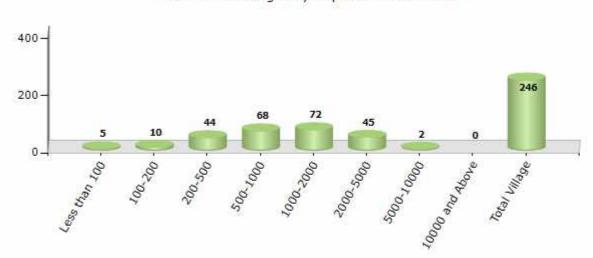


Demographics

Number of Villages by Population Size - 2011

Less than 100	100- 200	200- 500	500- 1000	1000- 2000	2000- 5000	5000- 10000	10000 and Above	Total Village
5	10	44	68	72	45	2	0	246

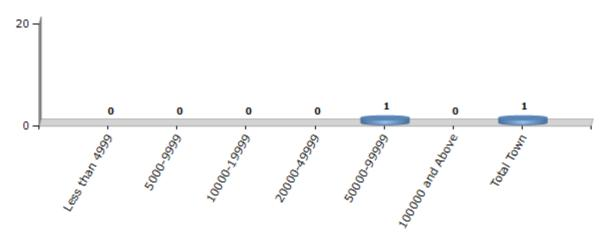
Number of Villages by Population Size - 2011



Number of Towns by Population Size - 2011

Less than	5000-9999	10000-	20000-	50000-	100000 and	Total
4999		19999	49999	99999	Above	Town
0	0	0	0	1	0	1

Number of Towns by Population Size - 2011

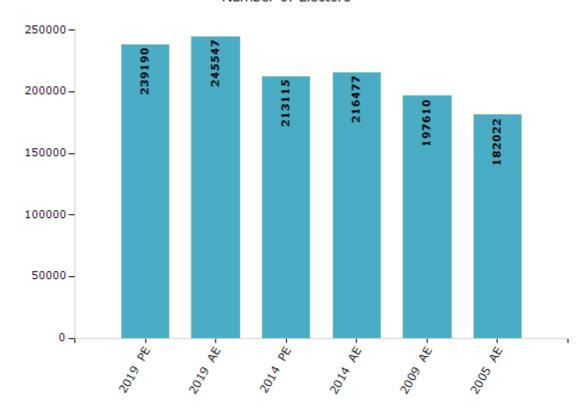


Electoral Features

Electors by Male & Female

Year	Male	Female	Others	Total	Ye	ear	Male	Female	Others	Total
2019 PE	122862	116328	0	239190	200)9 PE	-	-	-	-
2019 AE	124812	120735	0	245547	200	9 AE	100740	96870	-	197610
2014 PE	110690	102425	0	213115	200)5 AE	92618	89404	-	182022
2014 AE	112212	104265	0	216477	200)4 PE	-	-	-	-

Number of Electors



Note: AE: Assembly Election, PE: Assembly Segment of Parliamentary Election

Historical Summary Election Results

Summary Result of Assembly Election - 2014

Candidate Name	Party	Votes	Votes %
Kamal Kishore Bhagat	AJSUP	56920	38.81
Sukhdeo Bhagat	INC	56328	38.41
Sukhdeo Oraon	JMM	13510	9.21
Anita Minz	JVM	4123	2.81
Ramesh Oraon	IND	2423	1.65
Sunil Kujur	BSP	2372	1.62
Shishir Toppo	IND	1687	1.15
Rameshwar Lohra	IND	1409	0.96
Jaiwanti Bhagat	IND	1285	0.88
Ganesh Munda	CPI(ML)(L)	1012	0.69
Jagdeep Bhagat	IND	925	0.63
Biglal Oraon	IND	866	0.59
Ekus Dhan	IND	705	0.48
Parmeshwar Mahli	IND	700	0.48
Paymal Oraon	IND	534	0.36
	NOTA	1858	1.27

Polling Station Level Election Results

Number and Name of Polling Stations (PS) (2019 AE)

Number of Polling Stations	Name of Polling Stations	Number of Polling Stations	Name of Polling Stations
1	Upgraded Middle School, Sangodih	22	Upgraded Primary School, Pakhar Banglapat (South Wing)
2	Upgraded Primary School, Murmu Upar Toli	23	Primary School, Salaiya (North Wing)
3	Primary School, Manha	24	Primary School, Salaiya (South Wing)
4	Upgraded Middle School, Manchi	25	Middle School, Tisiya
5	Govt. Middle School, Siram	26	Govt. Upgraded Middle School, Nathpur (New Building)
6	Upgraded Primary School, Rubed (Old Building)	27	Upgraded Urdu Middle School, Nari (North Wing)
7	Upgraded Middle School, Bariyatu	28	Upgraded Urdu Middle School, Nari (South Wing)
8	Middle School, Makka	29	Upgraded Primary School, Durhul (Sarnatoli)
9	Upgraded Middle School, Kerar	30	Primary School, Nini
10	Middle School, Duggu	31	Urdu Primary School, Nawadih (Old Building)
11	Upgraded Middle School, Peshrar, Kani Toli	32	Govt. Middle School, Nari Nawadih (East Wing)
12	Middle School, Bondobar	33	Govt. Middle School, Nari Nawadih (West Wing)
13	Middle School, Kauwadanr	34	Primary School, Parhepat (Old Building)
14	Upgraded Middle School, Onegarha	35	Girls Middle School, Janwal Parhepat (North Wing)
15	Middle School, Rorad (North Wing)	36	Girls Middle School, Janwal Parhepat (South Wing)
16	Middle School, Rorad (South Wing)	37	Middle School, Kisko (North Wing)
17	Upgraded Middle School, Kekrang	38	Middle School, Kisko (South Wing)
18	Upgraded High School, Thakurain Dera, Kharcha	39	Upgraded Urdu Middle School, Hondaga (East Wing)
19	Upgraded Middle School, Deodariya	40	Upgraded Urdu Middle School Hondaga (West Wing)
20	Primary School, Khariya	41	Govt. Primary School, Kasiyadih
21	Upgraded Primary School, Pakhar Banglapat (North Wing)	42	Primary School, Semardih Contd



Polling Station Level Election Results

Polling Station-wise Votes Secured by Overall Top Five Parties in Lohardaga Assembly in Assembly Election (AE) under Lohardaga Parliamentary Constituency in Jharkhand (2019)

Number of Polling Station	Winner - Rameshwar Oraon (INC)	Runner-up - Sukhdeo Bhagat (BJP)	3rd - Neru Shanti Bhagat (AJSUP)	4th - Sadhnu Bhagat (BTP)	5th - Pawan Tigga (JVM)	NOTA	Other	Total Votes Secured
36	90	183	148	4	3	9	21	458
37	284	87	119	9	1	4	14	518
38	229	76	72	1	0	2	10	390
39	262	139	27	1	4	5	18	456
40	170	168	54	5	6	0	9	412
41	197	136	88	2	6	12	24	465
42	163	225	186	17	5	20	32	648
43	294	22	108	6	8	4	9	451
44	197	88	224	4	11	8	15	547
45	72	68	95	20	2	3	7	267
46	178	63	47	8	6	5	5	312
47	412	75	32	4	19	6	24	572
48	133	84	35	26	5	5	15	303
49	116	88	302	10	23	13	24	576
50	107	76	279	11	8	17	26	524
51	231	122	135	2	5	8	31	534
52	201	46	160	39	4	6	17	473
53	261	209	67	3	2	3	27	572
54	166	289	72	7	1	3	16	554
55	105	159	117	86	8	11	32	518
56	183	163	99	28	1	12	26	512
57	131	161	71	5	13	7	19	407
58	67	381	177	11	6	13	35	690
59	210	263	174	6	3	9	30	695
60	47	89	50	1	1	1	5	194
61	510	26	40	6	4	0	20	606
62	314	17	77	4	5	5	24	446
63	388	36	55	3	0	5	19	506
64	184	122	49	6	6	7	33	407
65	133	140	91	45	7	5	15	436
66	153	118	93	4	5	3	5	381
67	143	89	78	0	4	4	14	332
68	336	333	15	6	4	4	28	726
69	472	66	19	12	2	5	27	603
70	235	27	28	7	2	5	14	318



Polling Station Level Election Results

Winner, Runner-up and 3rd Party Position & Winning Margin According to Polling Stations in Lohardaga Assembly in Assembly Election (AE) under Lohardaga Parliamentary Constituency in Jharkhand (2019)

Polling Station Number	Winner Party	Winner Votes (%)	Runner- up Party	Runner- up Votes (%)	Winning Margin Votes (%)	Third Party	Third Party Votes (%)	Other Votes (%)
71	ВЈР	333 (60.99)	INC	147 (26.92)	186 (34.07)	AJSUP	27 (4.95)	39 (7.14)
72	INC	162 (46.82)	ВЈР	68 (19.65)	94 (27.17)	AJSUP	64 (18.5)	52 (15.03)
73	AJSUP	168 (53.85)	INC	91 (29.17)	77 (24.68)	ВЈР	23 (7.37)	30 (9.62)
74	AJSUP	187 (47.34)	ВЈР	93 (23.54)	94 (23.8)	INC	78 (19.75)	37 (9.37)
75	AJSUP	209 (42.39)	ВЈР	203 (41.18)	6 (1.21)	INC	25 (5.07)	56 (11.36)
76	AJSUP	208 (58.43)	INC	67 (18.82)	141 (39.61)	ВЈР	39 (10.96)	42 (11.8)
77	AJSUP	258 (53.64)	ВЈР	158 (32.85)	100 (20.79)	INC	38 (7.9)	27 (5.61)
78	AJSUP	195 (42.76)	INC	81 (17.76)	114 (25)	ВЈР	80 (17.54)	100 (21.93)
79	INC	189 (30.24)	AJSUP	174 (27.84)	15 (2.4)	ВЈР	121 (19.36)	141 (22.56)
80	AJSUP	164 (53.95)	ВЈР	94 (30.92)	70 (23.03)	INC	32 (10.53)	14 (4.61)
81	AJSUP	231 (35.54)	BTP	134 (20.62)	97 (14.92)	INC	122 (18.77)	163 (25.08)
82	INC	114 (31.49)	ВТР	107 (29.56)	7 (1.93)	ВЈР	88 (24.31)	53 (14.64)
83	AJSUP	66 (33)	BTP	51 (25.5)	15 (7.5)	ВЈР	39 (19.5)	44 (22)
84	AJSUP	310 (40.52)	ВЈР	283 (36.99)	27 (3.53)	INC	54 (7.06)	118 (15.42)
85	AJSUP	88 (47.06)	ВЈР	61 (32.62)	27 (14.44)	BTP	14 (7.49)	24 (12.83)
86	AJSUP	72 (43.11)	INC	58 (34.73)	14 (8.38)	BTP	21 (12.57)	16 (9.58)
87	AJSUP	197 (46.24)	INC	139 (32.63)	58 (13.61)	ВЈР	42 (9.86)	48 (11.27)
88	AJSUP	229 (45.98)	ВЈР	139 (27.91)	90 (18.07)	INC	49 (9.84)	81 (16.27)
89	AJSUP	138 (45.39)	INC	83 (27.3)	55 (18.09)	ВЈР	67 (22.04)	16 (5.26)
90	INC	390 (63.41)	AJSUP	184 (29.92)	206 (33.49)	ВЈР	17 (2.76)	24 (3.9)
91	INC	464 (75.94)	AJSUP	111 (18.17)	353 (57.77)	ВЈР	14 (2.29)	22 (3.6)
92	AJSUP	290 (43.28)	INC	249 (37.16)	41 (6.12)	ВЈР	99 (14.78)	32 (4.78)
93	AJSUP	376 (53.26)	ВЈР	171 (24.22)	205 (29.04)	INC	117 (16.57)	42 (5.95)
94	INC	413 (72.08)	ВЈР	90 (15.71)	323 (56.37)	AJSUP	38 (6.63)	32 (5.58)
95	INC	443 (74.96)	AJSUP	57 (9.64)	386 (65.32)	ВЈР	46 (7.78)	45 (7.61)
96	AJSUP	200 (50.89)	INC	136 (34.61)	64 (16.28)	ВЈР	39 (9.92)	18 (4.58)
97	INC	188 (49.6)	AJSUP	112 (29.55)	76 (20.05)	ВЈР	45 (11.87)	34 (8.97)
98	AJSUP	259 (56.06)	INC	94 (20.35)	165 (35.71)	ВЈР	74 (16.02)	35 (7.58)
99	INC	225 (37.07)	AJSUP	182 (29.98)	43 (7.09)	ВЈР	151 (24.88)	49 (8.07)
100	INC	239 (39.44)	AJSUP	178 (29.37)	61 (10.07)	ВЈР	129 (21.29)	60 (9.9)
101	ВЈР	211 (50.36)	AJSUP	125 (29.83)	86 (20.53)	INC	49 (11.69)	34 (8.11)
102	ВЈР	341 (63.74)	INC	96 (17.94)	245 (45.8)	AJSUP	68 (12.71)	30 (5.61)
103	INC	602 (83.26)	AJSUP	68 (9.41)	534 (73.85)	ВЈР	18 (2.49)	35 (4.84)
104	INC	392 (69.14)	ВЈР	91 (16.05)	301 (53.09)	AJSUP	60 (10.58)	24 (4.23)
105	INC	287 (63.64)	ВЈР	125 (27.72)	162 (35.92)	AJSUP	24 (5.32)	15 (3.33)



Socio-Economic Amenities - Rural

Access to Education Facilities

	Nu	Number of Villages (% of Population)							
Particulars	Available	Not Available		If Not Available (Distance of Nearest Facility)					
			A	В	С				
Govt. Primary School	230 (98)	16 (2)	14 (2)	2 (0)	0 (0)				
Private Primary School	30 (19)	216 (81)	0 (0)	0 (0)	0 (0)				
Govt. Middle School	117 (67)	129 (33)	94 (23)	27 (8)	4 (0)				
Private Middle School	18 (14)	228 (86)	0 (0)	0 (0)	1 (0)				
Govt. Secondary School	20 (13)	226 (87)	75 (30)	76 (31)	68 (21)				
Private Secondary School	13 (11)	233 (89)	1 (1)	0 (0)	0 (0)				
Govt. Senior Secondary School	6 (6)	240 (94)	30 (16)	63 (29)	115 (36)				
Private Senior Secondary School	4 (3)	242 (97)	2 (1)	12 (5)	14 (4)				
Govt. Arts and Science Degree College	0 (0)	246 (100)	2 (2)	34 (20)	207 (77)				
Private Arts and Science Degree College	0 (0)	246 (100)	0 (0)	0 (0)	3 (1)				
Govt. Engineering College	0 (0)	246 (100)	0 (0)	0 (0)	246 (100)				
Private Engineering College	0 (0)	246 (100)	0 (0)	0 (0)	0 (0)				
Govt. Medicine College	0 (0)	246 (100)	0 (0)	1 (1)	245 (99)				
Private Medicine College	0 (0)	246 (100)	0 (0)	0 (0)	0 (0)				
Govt. Management Institute	0 (0)	246 (100)	0 (0)	0 (0)	246 (100)				
Private Management Institute	0 (0)	246 (100)	0 (0)	0 (0)	0 (0)				
Govt. Polytechnic	0 (0)	246 (100)	0 (0)	1 (0)	245 (100)				
Private Polytechnic	0 (0)	246 (100)	0 (0)	0 (0)	0 (0)				
Govt. Vocational Training School/ITI	0 (0)	246 (100)	0 (0)	2 (0)	244 (100)				
Private Vocational Training School/ITI	0 (0)	246 (100)	0 (0)	0 (0)	0 (0)				
Govt. Non Formal Training Centre	0 (0)	246 (100)	0 (0)	3 (0)	243 (100)				
Private Non Formal Training Centre	0 (0)	246 (100)	0 (0)	0 (0)	0 (0)				
Govt. School For Disabled	0 (0)	246 (100)	0 (0)	2 (0)	244 (100)				
Private School For Disabled	0 (0)	246 (100)	0 (0)	0 (0)	0 (0)				
Government Others	0 (0)	246 (100)	0 (0)	0 (0)	0 (0)				
Private Others	0 (0)	246 (100)	0 (0)	10 (5)	236 (95)				

Note : Distance A : Less than 5 km; B : Between 5-10 km; C : 10+ km.; Source : Data Analysis is based on 2011 Census.



DISCLAIMER

The Terms of Use and Disclaimer of Datanet India Private Limited (hereinafter referred to as "Datanet") for use of this analysis report of **Lohardaga Assembly Constituency (Lohardaga Vidhan Sabha)**:-

- 1. **Assembly Factbook™** is a Registered Trade Mark owned by Datanet.
- 2. All the maps are sketched and graphical representation only and have not been drawn to the scale and also not to represent the actual geographical area or boundary of the unit.
- 3. The data for the aforesaid analysis is based on authentic sources and has been culled from the various publications of Census, CSO and NSSO for district and block level data, various central and state government departments, Central & State Elections Commissions and the concerned Returning Officers' releases, Electoral Rolls, Election results and allied publications, internal assessment, surveys, estimates and analysis. Therefore, certain adjustment of data at micro level may have been done to arrive closer to the macro data.
- 4. Data have been provided on an "As Is" and "As AVAILABLE" basis
- 5. The colours shown in the maps or diagram and charts of a particular party, alliance or AC are indicative and do not represent them.
- 6. This publication which includes maps, sheets, graphs and data would be the property under copyright of Datanet only. The user may use these for its internal study, analysis and research purposes. It's public display, re-selling or any commercial uses by the user are not allowed.
- 7. Datanet has taken due care and caution in compilation and processing of data and allied information, but does not guarantee the accuracy, adequacy or completeness of any information/analysis and will be not responsible for any errors or omissions or for the results obtained from the use of such information/analysis.
- 8. All the contents for the publication have been culled from various authentic sources and Datanet reasonably believes such sources to be reliable, but does not make any representations, express or implied as to the accuracy or fitness of use of such information. The information or contents of the information/analysis do not constitute advice and should not be relied upon in making (or refraining from making) any decision. Any reliance placed upon the information provided by Datanet is the sole responsibility and strictly at the user's risk.
- 9. In no event will Datanet be liable for any damages (including, without limitation, damages for loss of business projects, or loss of profits) arising in contract, tort or otherwise from the use of or inability to use any of its contents, or from any action taken (or refrained from being taken) as a result of using the analysis or any of its contents. Datanet its directors, owners, editors, officials, employees, distributor and agents or any associate will not be liable for any errors in the information contained or any consequences arising from the use of the contents of the provided information/analysis.
- 10. If any provision of these terms and conditions is held invalid or illegal or unenforceable for any reason by any court of competent jurisdiction, such provision shall be severed and the remainder of provisions of the terms and conditions shall continue in full force and effect as if the Term of Use had been executed with the invalid, illegal or unenforceable provision eliminated.
- 11. If there are any discrepancies in the information provided, please bring it to attention of Datanet for suitable rectification measures.

Buy Online This Complete Book At

Datanet India eBooks Store

www.indiastatpublications.com

or go directly at

http://www.indiastatpublications.com/ Assembly_factbook/Jharkhand/Lohardaga/ Lohardaga indiastatelections

