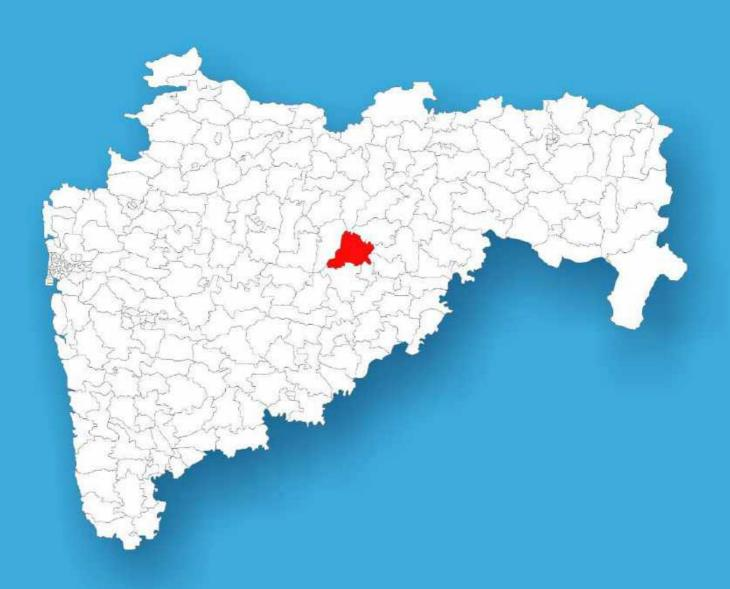


Maharashtra

Assembly Factbook™

Jintur Assembly Constituency



Key Electoral Data of Jintur Assembly Constituency (Vidhan Sabha)



Maharashtra Assembly Factbook™

Jintur Assembly Constituency



Jintur Vidhan Sabha

Editor & Director

Dr. R.K. Thukral

Research Editor

Dr. Shafeeq Rahman

Compiled, Researched and Published by

Datanet India Pvt. Ltd.

D-100, 1st Floor,

Okhla Industrial Area, Phase-I,

New Delhi- 110020.

Ph.: 91-11- 43580781-84

Email: support@indiastatpublications.com Website: www.indiastatelections.com

Online Book Store:

www.indiastatpublications.com

Report No.: AFB/MH-095-0125

ISBN: 978-93-5293-236-8

First Edition: January, 2018

Eighth Updated Edition: January, 2025

Price: Rs.11500/-

US\$ 310

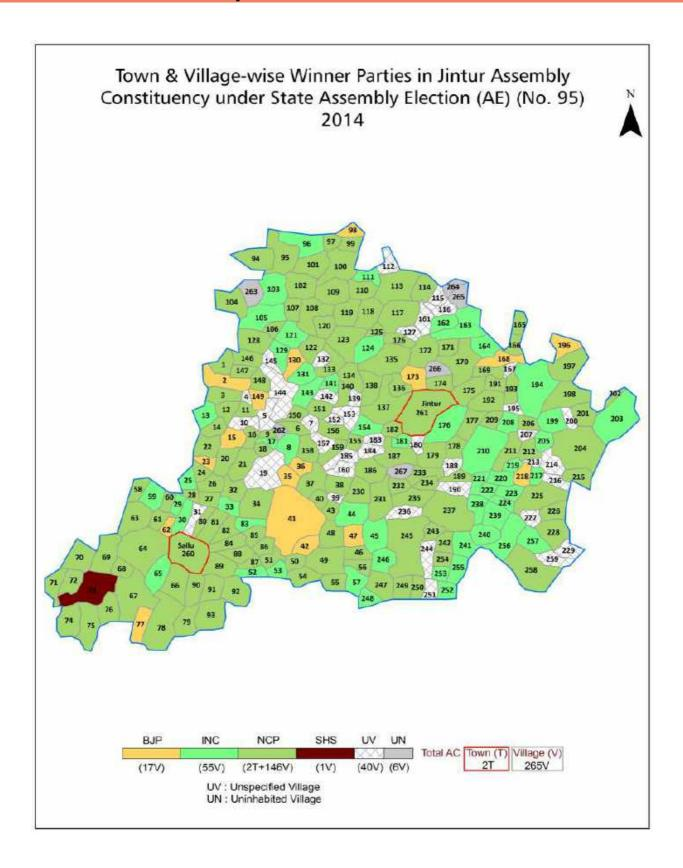
© Datanet India Pvt. Ltd.

All rights reserved. No part of this book may be reproduced, stored in a retrieval system or transmitted in any form or by any means, mechanical photocopying, photographing, scanning, recording or otherwise without the prior written permission of the publisher. Please refer to Disclaimer at page no. 232 for the use of this publication.

Printed in India

No.	Particulars	Page No.			
1	Introduction Assembly Constituency - (Vidhan Sabha) at a Glance Features of Assembly as per Delimitation Commission of India (2008)	1-2			
	Location and Political Maps				
2	Location Map Boundaries of Assembly Constituency - (Vidhan Sabha in District Boundaries of Assembly Constituency under Parliamentary Constituency - (Lok Sabha) Town & Village-wise Winner Parties- 2024-PE, 2024-AE, 2019-PE, 2019-AE, 2014-PE, 2014-AE	3-10			
	Administrative Setup (2011)				
3	District Sub-district Towns Villages Inhabited Villages Uninhabited Villages Village Panchayat Intermediate Panchayat	11-24			
	Demographics (2011)				
4	Population Households Rural/Urban Population Towns and Villages by Population Size Sex Ratio (Total & 0-6 Years) Religious Population Social Population Literacy Rate	25-26			
	Electoral Features				
5	Important Dates of Last Elections Held Electors by Gender Service Electors Voters Voters Turnout Polling Stations & Average Number of Electors per Polling Station Electors by Age Group Present Elected Representatives	27-32			
	Historical Summary Election Results				
6	Vote Share of Major Parties Winning Margin (Number & Percentage Polarity of Parties Summary Result of Assembly Segment of Parliamentary Elections 2024, 2019, 2014, 2009, 2004 and 1999 Summary Result of Assembly Elections 2024, 2019, 2014, 2009, 2004, 1999, 1995, 1990, 1985, 1980, 1978, 1972, 1967 and 1962	33-54			
	Polling Station Level Election Results				
7	Name and Number of Polling Station 2024-PE, 2024-AE, 2019-PE, 2019-AE, 2014-PE, 2014-AE Polling Station-wise Electors, Voters & Voters Turnout 2024-PE, 2024-AE, 2019-PE, 2019-AE, 2014-PE, 2014-AE Polling Station w Elections Results 2024-PE, 2024-AE, 2019-PE, 2019-AE, 2014-PE, 2014-AE	55-210 ise			
	Share of Assembly Constituency				
8	Share of Assembly Constituency - (Vidhan Sabha) in State, District and Parliamentary Constituency - (Lok Sabha)	211			
	Socio-Economic Amenities (2011)				
9	Access to Administrative Units Agricultural, Manufacturing and Industrial Commodities Demographic Indicators Education Health & Manpower Drinking Water Supply Sanitation Entertainment and Recreations Infrastructure Power Food Allocation Distribution and Marketing of Agriculture Commodities Infrastructure Transport and Road Infrastructure Communication Banking and Financial Services Land Use Irrigation Source	Education Health & Manpower tertainment and Recreations 213-227 Distribution and Marketing of Transport and Road Infrastructure			
10	Abbreviation & Sources	229-230			
11	Disclaimer	232			

Location & Political Map



Administrative Setup

List of Village Panchayat & Intermediate Panchayat (Block) Name - 2011

Village Name	Village Panchayat Name	Intermediate Panchayat Name
Adgaon[Darade]	Adgaon (Darade)	Sailu
Adgaon[Khandagale.]	Adgaon	Jintur
Aher Borgaon	-	Sailu
Akoli	Akoli	Jintur
Ambarwadi	Ambarwadi	Jintur
Ambegaon Diger	-	Sailu
Angalgaon	Angalgaon	Jintur
Angalgaon Tanda	Angalgaon Tanda	Jintur
Arsad	Pimpri Kh. Taluka Jintur	Sailu
Asegaon	Asegaon	Jintur
Asola	Asola	Jintur
Badanapur	Badanapur	Jintur
Balasa	Balasa	Jintur
Bamani Bk	Bamani Bk	Jintur
Belkheda	Umrad	Jintur
Belkheda Jintur Circle	-	Jintur
Belura	Belura	Jintur
Bhambri	Manikshwar	Jintur
Bhangapur	-	Sailu
Bhilaj	Bhilaj	Jintur
Bhogaon	Bhogaon	Jintur
Bhosi	Bhosi	Jintur
Bhusakvadi	-	Jintur
Bordi	Bordi	Jintur
Borgalwadi	Borgalwadi	Jintur
Borgaon Jahagir	-	Sailu
Bori	Bori	Jintur
Borkini	-	Sailu
Both	Wai	Sailu



Demographics

Number of Villages by Population Size - 2011

Less than 100	100- 200	200- 500	500- 1000	1000- 2000	2000- 5000	5000- 10000	10000 and Above	Total Village	
1	2	36	88	89	35	6	2	259	

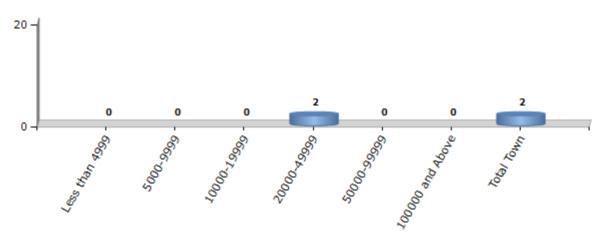
Number of Villages by Population Size - 2011

4002001 2 36 88 89 35 6 2 259

Number of Towns by Population Size - 2011

Less than	5000-9999	10000-	20000-	50000-	100000 and	Total
4999		19999	49999	99999	Above	Town
0	0	0	2	0	0	2

Number of Towns by Population Size - 2011



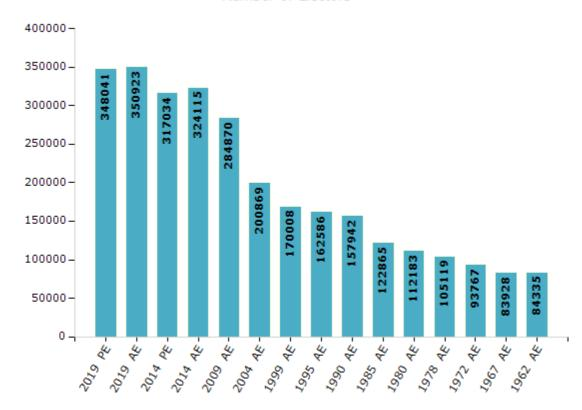
Electoral Features

Electors by Male & Female

Year	Male	Female	Others	Total
2019 PE	180482	167557	2	348041
2019 AE	181820	169100	3	350923
2014 PE	164581	152450	3	317034
2014 AE	167779	156333	3	324115
2009 PE	-	-	-	-
2009 AE	145122	139748	-	284870
2004 PE	-	-	-	-
2004 AE	101217	99652	-	200869
1999 PE	-	-	-	-

Year	Male	Female	Others	Total
1999 AE	86010	83998	-	170008
1995 AE	81266	81320	-	162586
1990 AE	78939	79003	-	157942
1985 AE	60496	62369	-	122865
1980 AE	54764	57419	-	112183
1978 AE	52295	52824	-	105119
1972 AE	46909	46858	-	93767
1967 AE	-	-	-	83928
1962 AE	-	-	-	84335

Number of Electors



 $\textbf{Note:} \ \mathsf{AE:} \ \mathsf{Assembly} \ \mathsf{Election}, \ \mathsf{PE:} \ \mathsf{Assembly} \ \mathsf{Segment} \ \mathsf{of} \ \mathsf{Parliamentary} \ \mathsf{Election}$

Historical Summary Election Results

Summary Result of Assembly Election - 2014

Candidate Name	Party	Votes	Votes %
Bhamale Vijay Manikrao	NCP	106912	44.62
Kadam Ramprasad Wamanrao (Bordikar)	INC	79554	33.2
Sanjay Narayan Sadegaonkar	ВЈР	30310	12.65
Patil (Kharabe) Ram Sukhdev	SHS	6962	2.91
Comrade Rajan Kshirsagar	CPI	2291	0.96
Bhagwan Prabhuappa Gunjkar	BSP	2179	0.91
Ad. Laxmanrao Punjaji Bansode	IND	1626	0.68
S. Rais S. Idris	IND	1490	0.62
Kailash Digambarrao Parwe Dudhgaonkar	IND	1337	0.56
Chavan Vitthal Chandu	IND	749	0.31
A. Harun A. Khuddus	IND	634	0.26
Arjun Dadarao Darade	IND	620	0.26
Sy. Dilawar Sy. Jamal Sahab	IND	596	0.25
Anil Gangadhar Watode	BMUP	573	0.24
Ad. Vishnu Dagadu Dhole	IND	458	0.19
Thite Manoj Munjabhau	IND	424	0.18
Sandip Gulabrao Chavan	PWPI	340	0.14
Yahiya Khan Zafar Khan	MBT	294	0.12
Umrao Ghansham Salve	RPI	200	0.08
	NOTA	2070	0.86



Polling Station Level Election Results

Number and Name of Polling Stations (PS) (2019 AE)

Number of Polling Stations	Name of Polling Stations	Number of Polling Stations	Name of Polling Stations
1	Jilha Parishad Prathamik Shala Handi	22	Z.P.Pra.Shala Kumbhepal Room No-1
2	Jilha Parishad Prathamik Shala Handi	23	Jilha Parishad Prathamik Shala Bamni Bu. Kholi Kra
3	Jilha Parishad Prathamik Shala Dhamadham	24	Jilha Parishad Prathamik Shala Bamni Bu. Kholi Kra
4	Jilha Parishad Prathamik Shala Vazar Bu Kholi Kram	25	Jilha Parishad Prathamik Shala Bamni Bu. Kholi Kra
5	Jilha Parishad Prathamik Shala Vazar Bu. Kholi Kra	26	Jilha Parishad Prathamik Shala Chaidharani Bu.
6	Jilha Parishad Prathamik Shala Vazar Bu. Kholi kr.	27	Jilha Parishad Prathamik Shala Ambaravadi Kholi Kr
7	Jilha Parishad Prathamik Shala Sayakheda (Ba.) Kh	28	Jilha Parishad Prathamik Shala Ambaravadi Kholi Kr
8	Jilha Parishad Prathamik Shala Umarad	29	Jilha Parishad Prathamik Shala Ambaravadi Kholi Kr
9	Jilha Parishad Prathamik Shala Sanvagi (Bhambale	30	Jilha Parishad Prathamik Shala Karanji
10	Jilha Parishad Prathamik Shala Sanvagi (Bhambale	31	Jilha Parishad Prathamik Shala Karanji
11	Jilha Parishad Prathamik Shala Asola	32	Jilha Parishad Prathamik Shala Dahegav
12	Jilha Parishad Prathamik Shala Kavada Kholi Kraman	33	Jilha Parishad Prathamik Shala Kavi
13	Jilha Parishad Prathamik Shala Kavada Kholi Kraman	34	Jilha Parishad Prathamik Shala Kavi
14	Jilha Parishad Prathamik Shala Dhanora Bu.	35	Jilha Parishad Prathamik Shala Boragalavadi
15	Jilha Parishad Prathamik Shala Vadi	36	Jilha Parishad Prathamik Shala Hanavatakheda
16	Jilha Parishad Prathamik Shala Ghagara	37	Z.P.Pra.Shala Navhati (Tanda) Kholi No-1
17	Z. P. P. S Vaghi (Dhanora) Room No 1	38	Jilha Parishad Prathamik Shala Mohadi
18	Jilha Parishad Prathamik Shala Vaghi Dhanora Kholi	39	Jilha Parishad Prathamik Shala Kotha
19	Jilha Parishad Prathamik Shala Koravadi	40	Jilha Parishad Prathamik Shala Kotha
20	Jilha Parishad Prathamik Shala Koravadi	41	Jilha Parishad Prathamik Shala Belura
21	Jilha Parishad Prathamik Shala Sankrala	42	Z.P.Pra.Shala Dagadachop Room No-1
,			Contd



Polling Station Level Election Results

Polling Station-wise Votes Secured by Overall Top Five Parties in Jintur Assembly in Assembly Election (AE) under Parbhani Parliamentary Constituency in Maharashtra (2019)

Number of Polling Station	Winner - Bordikar Meghna Deepak Sakore (BJP)	Runner-up - Bhambale Vijay Manikrao (NCP)	3rd - Manohar Rustum Wakle (VBA)	4th - Patil Ram Sukhdev (IND)	5th - Ankush Sitaram Rathod (CPI)	NOTA	Other	Total Votes Secured
36	284	220	42	8	5	3	14	576
37	230	353	1	3	0	0	15	602
38	402	370	31	26	4	0	15	848
39	81	164	159	8	2	2	9	425
40	326	178	30	2	5	2	8	551
41	173	318	18	7	2	2	8	528
42	160	123	24	2	1	0	4	314
43	414	193	22	4	8	3	16	660
44	305	115	88	6	6	1	16	537
45	325	290	85	6	12	3	28	749
46	290	202	48	3	11	3	16	573
47	264	154	86	6	4	4	8	526
48	277	305	6	8	5	1	13	615
49	197	279	6	3	6	2	21	514
50	118	77	79	3	1	0	3	281
51	326	253	193	29	5	3	17	826
52	154	128	135	4	6	2	17	446
53	247	194	277	14	4	5	21	762
54	360	208	212	2	7	5	14	808
55	231	227	1	9	3	0	6	477
56	243	204	0	2	5	0	8	462
57	364	274	89	10	7	7	25	776
58	207	250	133	5	2	0	14	611
59	494	232	37	1	10	4	17	795
60	243	69	114	4	11	2	10	453
61	127	209	33	9	4	4	13	399
62	454	322	13	18	12	5	19	843
63	412	275	67	9	8	4	23	798
64	225	413	7	6	28	6	26	711
65	456	372	53	4	9	3	30	927
66	297	225	1	3	8	2	18	554
67	247	318	2	5	2	2	11	587
68	355	441	11	7	5	0	21	840
69	271	254	116	5	2	0	13	661
70	306	255	31	2	1	1	16	612



Polling Station Level Election Results

Winner, Runner-up and 3rd Party Position & Winning Margin According to Polling Stations in Jintur Assembly in Assembly Election (AE) under Parbhani Parliamentary Constituency in Maharashtra (2019)

Polling Station Number	Winner Party	Winner Votes (%)	Runner- up Party	Runner- up Votes (%)	Winning Margin Votes (%)	Third Party	Third Party Votes (%)	Other Votes (%)
71	NCP	274 (48.41)	ВЈР	261 (46.11)	13 (2.3)	IND (RBB)	10 (1.77)	21 (3.71)
72	ВЈР	308 (55.2)	NCP	229 (41.04)	79 (14.16)	IND (RBB)	4 (0.72)	17 (3.05)
73	NCP	372 (58.95)	VBA	148 (23.45)	224 (35.5)	ВЈР	74 (11.73)	37 (5.86)
74	NCP	274 (68.84)	ВЈР	83 (20.85)	191 (47.99)	VBA	31 (7.79)	10 (2.51)
75	NCP	402 (51.8)	ВЈР	355 (45.75)	47 (6.05)	CPI	5 (0.64)	14 (1.8)
76	ВЈР	445 (51.62)	NCP	391 (45.36)	54 (6.26)	VBA	5 (0.58)	21 (2.44)
77	ВЈР	607 (58.87)	NCP	384 (37.25)	223 (21.62)	CPI	8 (0.78)	32 (3.1)
78	ВЈР	474 (62.86)	NCP	255 (33.82)	219 (29.04)	CPI	9 (1.19)	16 (2.12)
79	NCP	292 (54.17)	ВЈР	216 (40.07)	76 (14.1)	VBA	11 (2.04)	20 (3.71)
80	NCP	382 (64.31)	ВЈР	174 (29.29)	208 (35.02)	VBA	18 (3.03)	20 (3.37)
81	NCP	128 (48.67)	VBA	79 (30.04)	49 (18.63)	ВЈР	42 (15.97)	14 (5.32)
82	ВЈР	386 (58.4)	NCP	251 (37.97)	135 (20.43)	BSP	6 (0.91)	18 (2.72)
83	NCP	333 (47.17)	ВЈР	326 (46.18)	7 (0.99)	VBA	17 (2.41)	30 (4.25)
84	ВЈР	499 (51.39)	NCP	368 (37.9)	131 (13.49)	IND (PRS)	58 (5.97)	46 (4.74)
85	NCP	208 (50.98)	ВЈР	174 (42.65)	34 (8.33)	IND (PRS)	9 (2.21)	17 (4.17)
86	ВЈР	483 (51.44)	NCP	376 (40.04)	107 (11.4)	VBA	30 (3.19)	50 (5.32)
87	NCP	316 (59.96)	ВЈР	140 (26.57)	176 (33.39)	VBA	31 (5.88)	40 (7.59)
88	NCP	248 (58.63)	ВЈР	139 (32.86)	109 (25.77)	IND (PRS)	13 (3.07)	23 (5.44)
89	ВЈР	298 (54.98)	NCP	232 (42.8)	66 (12.18)	BAHUMP	4 (0.74)	8 (1.48)
90	ВЈР	155 (45.19)	NCP	135 (39.36)	20 (5.83)	VBA	14 (4.08)	39 (11.37)
91	NCP	274 (54.04)	ВЈР	213 (42.01)	61 (12.03)	VBA	12 (2.37)	8 (1.58)
92	NCP	184 (36.73)	ВЈР	150 (29.94)	34 (6.79)	VBA	128 (25.55)	39 (7.78)
93	ВЈР	215 (47.46)	NCP	174 (38.41)	41 (9.05)	VBA	34 (7.51)	30 (6.62)
94	NCP	354 (42.86)	BJP	349 (42.25)	5 (0.61)	VBA	77 (9.32)	46 (5.57)
95	NCP	456 (50.61)	BJP	402 (44.62)	54 (5.99)	VBA	23 (2.55)	20 (2.22)
96	NCP	209 (49.64)	BJP	111 (26.37)	98 (23.27)	VBA	74 (17.58)	27 (6.41)
97	NCP	357 (65.5)	ВЈР	143 (26.24)	214 (39.26)	VBA	14 (2.57)	31 (5.69)
98	NCP	416 (48.48)	BJP	320 (37.3)	96 (11.18)	VBA	86 (10.02)	36 (4.2)
99	NCP	434 (60.87)	BJP	213 (29.87)	221 (31)	VBA	13 (1.82)	53 (7.43)
100	ВЈР	560 (55.78)	NCP	362 (36.06)	198 (19.72)	CPI	22 (2.19)	60 (5.98)
101	NCP	261 (53.81)	ВЈР	163 (33.61)	98 (20.2)	VBA	34 (7.01)	27 (5.57)
102	ВЈР	358 (47.61)	NCP	219 (29.12)	139 (18.49)	VBA	111 (14.76)	64 (8.51)
103	ВЈР	389 (66.95)	NCP	159 (27.37)	230 (39.58)	VBA	9 (1.55)	24 (4.13)
104	NCP	184 (61.33)	ВЈР	94 (31.33)	90 (30)	CPI	8 (2.67)	14 (4.67)
105	NCP	516 (66.32)	ВЈР	217 (27.89)	299 (38.43)	VBA	13 (1.67)	32 (4.11)



Socio-Economic Amenities - Rural

Access to Education Facilities

	Number of Villages (% of Population)						
Particulars	Available	Not Available		If Not Available (Distance of Nearest Facility)			
			A	В	С		
Govt. Primary School	256 (100)	3 (0)	1 (0)	2 (0)	0 (0)		
Private Primary School	6 (12)	253 (88)	0 (0)	0 (0)	0 (0)		
Govt. Middle School	164 (84)	95 (16)	29 (6)	15 (2)	33 (5)		
Private Middle School	7 (11)	252 (89)	4 (0)	13 (2)	1 (0)		
Govt. Secondary School	36 (35)	223 (65)	29 (7)	58 (16)	74 (22)		
Private Secondary School	7 (10)	252 (90)	17 (4)	33 (10)	8 (3)		
Govt. Senior Secondary School	11 (18)	248 (82)	21 (6)	54 (18)	83 (26)		
Private Senior Secondary School	16 (18)	243 (82)	13 (3)	45 (14)	21 (7)		
Govt. Arts and Science Degree College	2 (7)	257 (93)	4 (1)	16 (4)	141 (53)		
Private Arts and Science Degree College	0 (0)	259 (100)	2 (1)	23 (8)	71 (26)		
Govt. Engineering College	0 (0)	259 (100)	3 (1)	6 (3)	95 (30)		
Private Engineering College	0 (0)	259 (100)	1 (0)	7 (3)	147 (63)		
Govt. Medicine College	0 (0)	259 (100)	3 (1)	1 (0)	195 (73)		
Private Medicine College	0 (0)	259 (100)	1 (0)	4 (2)	55 (23)		
Govt. Management Institute	0 (0)	259 (100)	3 (1)	1 (0)	195 (73)		
Private Management Institute	0 (0)	259 (100)	1 (0)	4 (2)	55 (23)		
Govt. Polytechnic	0 (0)	259 (100)	2 (1)	11 (5)	150 (50)		
Private Polytechnic	1 (1)	258 (99)	2 (1)	17 (6)	76 (35)		
Govt. Vocational Training School/ITI	1 (0)	258 (100)	4 (2)	34 (12)	206 (80)		
Private Vocational Training School/ITI	0 (0)	259 (100)	1 (0)	3 (1)	10 (4)		
Govt. Non Formal Training Centre	0 (0)	259 (100)	1 (0)	14 (6)	232 (89)		
Private Non Formal Training Centre	0 (0)	259 (100)	1 (0)	1 (0)	10 (5)		
Govt. School For Disabled	0 (0)	259 (100)	3 (1)	11 (5)	185 (72)		
Private School For Disabled	0 (0)	259 (100)	2 (0)	8 (2)	50 (19)		
Government Others	0 (0)	259 (100)	0 (0)	0 (0)	0 (0)		
Private Others	20 (5)	239 (95)	0 (0)	0 (0)	0 (0)		

 $Note: Distance\ A: Less\ than\ 5\ km;\ B: Between\ 5-10\ km;\ C:\ 10+\ km.;\ Source: Data\ Analysis\ is\ based\ on\ 2011\ Census.$



DISCLAIMER

The Terms of Use and Disclaimer of Datanet India Private Limited (hereinafter referred to as "Datanet") for use of this analysis report of **Jintur Assembly Constituency (Jintur Vidhan Sabha)**:-

- 1. **Assembly Factbook™** is a Registered Trade Mark owned by Datanet.
- 2. All the maps are sketched and graphical representation only and have not been drawn to the scale and also not to represent the actual geographical area or boundary of the unit.
- 3. The data for the aforesaid analysis is based on authentic sources and has been culled from the various publications of Census, CSO and NSSO for district and block level data, various central and state government departments, Central & State Elections Commissions and the concerned Returning Officers' releases, Electoral Rolls, Election results and allied publications, internal assessment, surveys, estimates and analysis. Therefore, certain adjustment of data at micro level may have been done to arrive closer to the macro data.
- 4. Data have been provided on an "As Is" and "As AVAILABLE" basis
- 5. The colours shown in the maps or diagram and charts of a particular party, alliance or AC are indicative and do not represent them.
- 6. This publication which includes maps, sheets, graphs and data would be the property under copyright of Datanet only. The user may use these for its internal study, analysis and research purposes. It's public display, re-selling or any commercial uses by the user are not allowed.
- 7. Datanet has taken due care and caution in compilation and processing of data and allied information, but does not guarantee the accuracy, adequacy or completeness of any information/analysis and will be not responsible for any errors or omissions or for the results obtained from the use of such information/analysis.
- 8. All the contents for the publication have been culled from various authentic sources and Datanet reasonably believes such sources to be reliable, but does not make any representations, express or implied as to the accuracy or fitness of use of such information. The information or contents of the information/analysis do not constitute advice and should not be relied upon in making (or refraining from making) any decision. Any reliance placed upon the information provided by Datanet is the sole responsibility and strictly at the user's risk.
- 9. In no event will Datanet be liable for any damages (including, without limitation, damages for loss of business projects, or loss of profits) arising in contract, tort or otherwise from the use of or inability to use any of its contents, or from any action taken (or refrained from being taken) as a result of using the analysis or any of its contents. Datanet its directors, owners, editors, officials, employees, distributor and agents or any associate will not be liable for any errors in the information contained or any consequences arising from the use of the contents of the provided information/analysis.
- 10. If any provision of these terms and conditions is held invalid or illegal or unenforceable for any reason by any court of competent jurisdiction, such provision shall be severed and the remainder of provisions of the terms and conditions shall continue in full force and effect as if the Term of Use had been executed with the invalid, illegal or unenforceable provision eliminated.
- 11. If there are any discrepancies in the information provided, please bring it to attention of Datanet for suitable rectification measures.

Buy Online This Complete Book At

Datanet India eBooks Store

www.indiastatpublications.com

or go directly at

http://www.indiastatpublications.com/ Assembly_factbook/Maharashtra/Parbhani/ Jintur **()** indiastatelections

