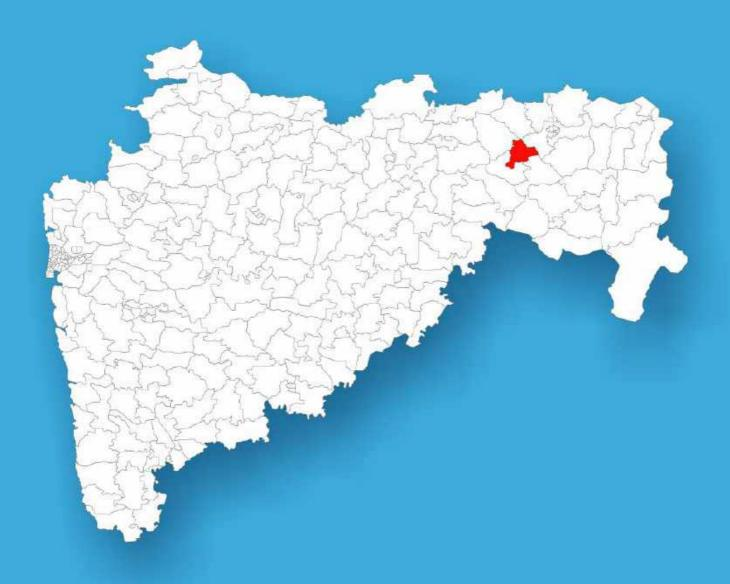


Maharashtra

Assembly Factbook™

Wardha Assembly Constituency



Key Electoral Data of Wardha Assembly Constituency (Vidhan Sabha)



indiastat publications

Maharashtra

Assembly Factbook™

Wardha Assembly Constituency



Wardha Vidhan Sabha

Editor & Director

Dr. R.K. Thukral

Research Editor

Dr. Shafeeq Rahman

Compiled, Researched and Published by

Datanet India Pvt. Ltd.

D-100, 1st Floor,

Okhla Industrial Area, Phase-I,

New Delhi- 110020.

Ph.: 91-11- 43580781-84

Email: support@indiastatpublications.com Website: www.indiastatelections.com

Online Book Store:

www.indiastatpublications.com

Report No.: AFB/MH-047-0125

ISBN: 978-93-86662-63-7

First Edition: January, 2018

Eighth Updated Edition: January, 2025

Price: Rs.11500/-

US\$ 310

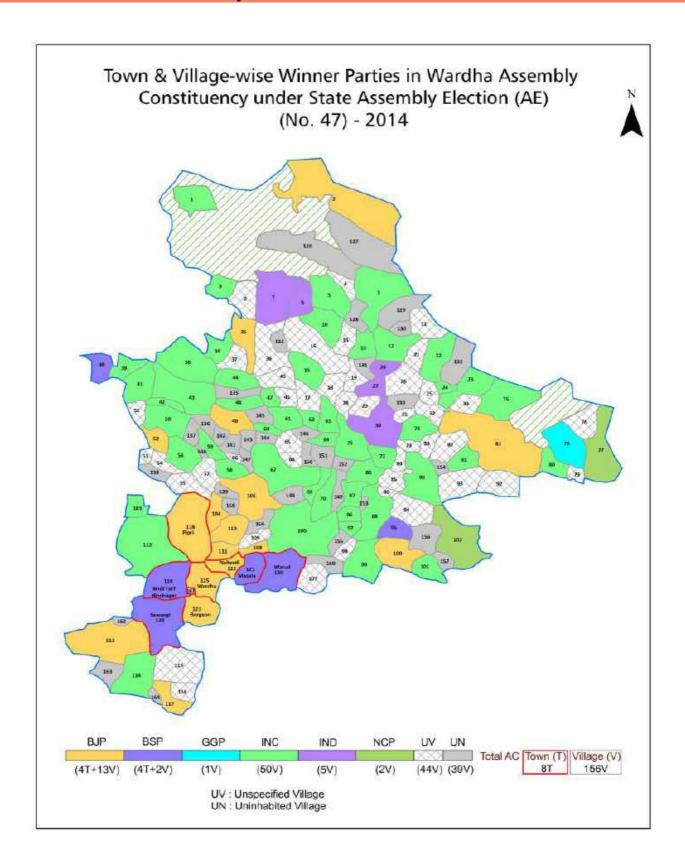
© Datanet India Pvt. Ltd.

All rights reserved. No part of this book may be reproduced, stored in a retrieval system or transmitted in any form or by any means, mechanical photocopying, photographing, scanning, recording or otherwise without the prior written permission of the publisher. Please refer to Disclaimer at page no. 209 for the use of this publication.

Printed in India

No.	Particulars	Page No.
	Introduction	
1	Assembly Constituency - (Vidhan Sabha) at a Glance Features of Assembly as per Delimitation Commission of India (2008)	1-2
	Location and Political Maps	
2	Location Map Boundaries of Assembly Constituency - (Vidhan Sabha in District Boundaries of Assembly Constituency under Parliamentary Constituency - (Lok Sabha) Town & Village-wise Winner Parties- 2024-PE, 2024-AE, 2019-PE, 2019-AE, 2014-PE, 2014-AE	3-10
	Administrative Setup (2011)	
3	District Sub-district Towns Villages Inhabited Villages Uninhabited Villages Village Panchayat Intermediate Panchayat	11-18
	Demographics (2011)	
4	Population Households Rural/Urban Population Towns and Villages by Population Size Sex Ratio (Total & 0-6 Years) Religious Population Social Population Literacy Rate	19-20
	Electoral Features	
5	Important Dates of Last Elections Held Electors by Gender Service Electors Voters Voters Turnout Polling Stations & Average Number of Electors per Polling Station Electors by Age Group Present Elected Representatives	21-26
	Historical Summary Election Results	
6	Vote Share of Major Parties Winning Margin (Number & Percentage Polarity of Parties Summary Result of Assembly Segment of Parliamentary Elections 2024, 2019, 2014, 2009, 2004 and 1999 Summary Result of Assembly Elections 2024, 2019, 2014, 2009, 2004, 1999, 1995, 1990, 1985, 1980, 1978, 1972, 1967 and 1962	27-48
	Polling Station Level Election Results	
7	Name and Number of Polling Station 2024-PE, 2024-AE, 2019-PE, 2019-AE, 2014-PE, 2014-AE Polling Station-wise Electors, Voters & Voters Turnout 20 PE, 2024-AE, 2019-PE, 2019-AE, 2014-PE, 2014-AE Polling Station wise Elections Results 2024-PE, 2024-AE, 2019-PE, 2019-AE, 2014-PE, 2014-AE	₎₂₄ 49-187
	Share of Assembly Constituency	100
8	Share of Assembly Constituency - (Vidhan Sabha) in State, District and Parliamentary Constituency - (Lok Sabha)	188
	Socio-Economic Amenities (2011)	
9	Access to Administrative Units Agricultural, Manufacturing and Industrial Commodities Demographic Indicators Education Health & Manpower Drinking Water Supply Sanitation Entertainment and Recreations Infrastructure Power Food Allocation Distribution and Marketing of Agriculture Commodities Infrastructure Transport and Road Infrastructure Communication Banking and Financial Services Land Use Irrigation Source	190-204
10	Abbreviation & Sources	206-207
11	Disclaimer	209

Location & Political Map



Administrative Setup

List of Village Panchayat & Intermediate Panchayat (Block) Name - 2011

Akoli Alodi Satoda Amgaon Amgaon Amgaon Amgaon Amgaon Amgaon Antargaon Antargaon	n	Seloo Wardha Seloo Seloo Seloo
Amgaon Amgaon Amgaon Amgaon Amgaon Amgaon Antargaon Antargaon	n	Seloo Seloo
Amgaon Amgaon Amgaon Antargaon Antargaon	n	Seloo
Amgaon Amgaon Antargaon Antargao	n	
Antargaon Antargao	n	Seloo
	n	
A 1 (1 - 1)		Seloo
Arvi (Lahan) Sukali		Seloo
Ashrafpur Kurzadi		Wardha
Babapur Babhuga	on	Seloo
Babulgaon Babulgao	n	Seloo
Belgaon Seloo		Seloo
Bhiwapur Pavnur		Wardha
Bibi Ghorad		Seloo
Bori Bori		Seloo
Borkhedi Borkhedi		Seloo
Borkhedi (Kala) Zadshi		Seloo
Bothali Borkhedi		Seloo
Bramhani Mohi		Seloo
Chargaon Zadshi		Seloo
Charmandal Charman	da	Seloo
Chichghat Sukali		Seloo
Chincholi Junagad		Seloo
Dattapur -		Wardha
Dhamangaon Hingani		Seloo
Dhanoli (Gawande) Juwadi		Seloo
Dhanoli (Meghe) Dhanoli (Me)	Seloo
Dhondgaon Amgaon	(Kh)	Seloo
Dodaki Nanbardi		Seloo
Dongargaon Dongarga	aon	Seloo

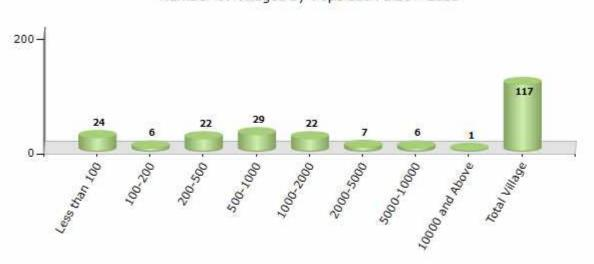


Demographics

Number of Villages by Population Size - 2011

Less than 100	100- 200	200- 500	500- 1000	1000- 2000	2000- 5000	5000- 10000	10000 and Above	Total Village
24	6	22	29	22	7	6	1	117

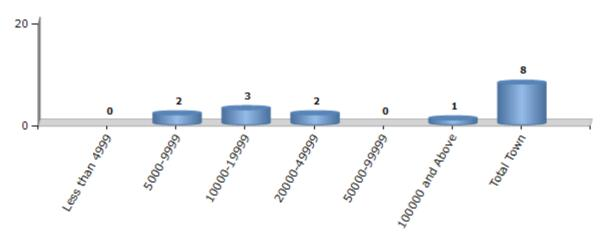
Number of Villages by Population Size - 2011



Number of Towns by Population Size - 2011

Less than	5000-9999	10000-	20000-	50000-	100000 and	Total
4999		19999	49999	99999	Above	Town
0	2	3	2	0	1	8

Number of Towns by Population Size - 2011



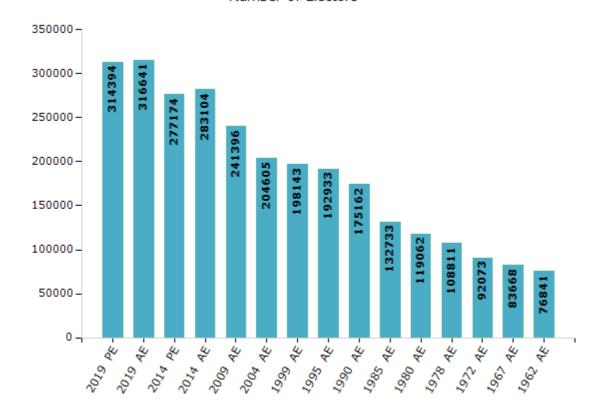
Electoral Features

Electors by Male & Female

Year	Male	Female	Others	Total
2019 PE	159320	155063	11	314394
2019 AE	160201	156428	12	316641
2014 PE	142743	134430	1	277174
2014 AE	145344	137760	0	283104
2009 PE	-	-	-	-
2009 AE	125756	115640	-	241396
2004 PE	-	-	-	-
2004 AE	106204	98401	-	204605
1999 PE	-	-	-	-

Year	Male	Female	Others	Total
1999 AE	104446	93697	-	198143
1995 AE	100658	92275	-	192933
1990 AE	93640	81522	-	175162
1985 AE	70866	61867	-	132733
1980 AE	61736	57326	-	119062
1978 AE	55548	53263	-	108811
1972 AE	46862	45211	-	92073
1967 AE	-	-	-	83668
1962 AE	-	-	-	76841

Number of Electors



 $\textbf{Note:} \ \mathsf{AE:} \ \mathsf{Assembly} \ \mathsf{Election}, \ \mathsf{PE:} \ \mathsf{Assembly} \ \mathsf{Segment} \ \mathsf{of} \ \mathsf{Parliamentary} \ \mathsf{Election}$

Historical Summary Election Results

Summary Result of Assembly Election - 2014

Candidate Name	Party	Votes	Votes %
Dr.Pankaj Rajesh Bhoyar	ВЈР	45897	27.7
Shekar Pramod Shende	INC	37347	22.54
Niraj Gulabrao Gujar	BSP	22283	13.45
Balpande Ravikant Pandurang	SHS	18867	11.39
Suresh Bapuraoji Deshmukh	NCP	18192	10.98
Rannaware Virendra Baburao	IND	13388	8.08
Shyam Shankarrao Gaikwad	IND	1554	0.94
Bhimrao Tukaramji Ade	GGP	1224	0.74
Ajay Namdevrao Hedau	MNS	1222	0.74
Balraj Ambadas Lohave	IND	1121	0.68
Rajkumar Narayanrao Bhalavi	IND	552	0.33
Rajendra Bakerao Gorde	IND	499	0.3
Kishor Rambhau Kinkar	BMUP	453	0.27
Kamble Vinod Marotrao	ARP	412	0.25
Parshuram Thorat	APoI	357	0.22
Dr. Rajendra Gulabrao Shambharkar	IND	300	0.18
Skarmish Shrirangrao Khadse	PWPI	265	0.16
Gangadhar Waman Patil	IND	249	0.15
Bhanudas Tukaram Ramteke	BSP(A)	224	0.14
Shripal Devraoji Kamble	SaRaPa	178	0.11
Narendra Shripatrao Patil	RPI	140	0.08
	NOTA	945	0.57



Polling Station Level Election Results

Number and Name of Polling Stations (PS) (2019 AE)

Number of Polling Stations	Name of Polling Stations	Number of Polling Stations	Name of Polling Stations
1	Gramapachayat Karyalaya Aamgaon Khadki Room No.1	22	Jilha Parishad Prathamik Shala kinhi
2	Jilha Parishad Kanishth Prathamik Shala garamasur	23	Jilha Parishad Uchch Prathamik Shala juvadi
3	Jilha Parishad Prathamik Shala bori	24	Jilha Parishad Prathamik Shala thakali (zadashi)
4	Gramapachayat Karyalaya salai (pevath)	25	Jilha Parishad Prathamik Shala borakhedi (kala)
5	Gramapanchayat Karyalay Sondi	26	Jilha Parishad Prathamik Shala ridhora
6	Jilha Parishad Prathamik Shala salai (kala)	27	Jilha Parishad Prathamik Shala tamasavada
7	Jilha Parishad Prathamik Shala amaganv (jangali)	28	Jilha Parishad Prathamik Shala madani (amaganv)
8	Jilha Parishad Prathamik Shala rayapur (jangali)	29	Jilha Parishad Prathamik Shala khairi
9	Jilha Parishad Prathamik Shala nanabardi	30	Jilha Parishad Prathamik Shala amaganv (madani)
10	Jilha Parishad Prathamik Shala dhamanaganv	31	Shrikrishna High School Jamani (masala)
11	Jilha Parishad Prathamik Kanya Shala uttarekadil B	32	Jilha Parishad Uchch Prathamik Kendra Shala akoli
12	Jilha Parishad Prathamik Kanya Shala hingani	33	Jilha Parishad Uchch Prathamik Kendra Shala akoli
13	Yashavaht Vidyalay Hingai Kholi Kramak 1 Dakshin B	34	K. Medilalaji Jilha Parishad Prathamik Shala (mula
14	Gramasachivalay Hingani (uttarekadil Bhag)	35	Yashavaht Vidyalay Zadashi East Bhag Room No. 1
15	Gramasachivalay Hingani (2)	36	Jilha Parishad Prathamik Shala antaraganv Navin Im
16	Yashavaht Vidyalay Hingai	37	Jilha Parishad Prathamik Shala hivara (zadashi)
17	Balavadi Shivanaganv	38	Jilha Parishad Prathamik Shala giroli (dhage)
18	Jilha Parishad Uchch Prathamik Shala junagad	39	Jilha Parishad Prathamik Shala vadaganv (khurd)
19	Jilha Parishad Prathamik Shala vadaganv (jangali)	40	Jilha Parishad Uchch Prathamik Shala vadaganv (kal
20	Jilha Parishad Prathamik Shala khapari	41	K. Tukaram Mahadu Jilha Parishad Prathamik Shala u
21	Jilha Parishad Prathamik Shala moi	42	Gaamapanchayat Karyalay Ghorad Contd



Polling Station Level Election Results

Polling Station-wise Votes Secured by Overall Top Five Parties in Wardha Assembly in Assembly Election (AE) under Wardha Parliamentary Constituency in Maharashtra (2019)

Number of Polling Station	Winner - Dr. Pankaj Rajesh Bhoyar (BJP)	Runner-up - Shekhar Pramod Shende (INC)	3rd - Anant Shamraoji Umate (VBA)	4th - Manish Devrao Pusate (BSP)	5th - Niraj Gulabrao Gujar (IND)	NOTA	Other	Total Votes Secured
36	163	301	11	22	0	3	2	502
37	153	244	8	4	2	1	3	415
38	101	211	15	3	0	2	2	334
39	388	401	2	11	0	7	10	819
40	278	394	11	37	0	8	56	784
41	362	410	3	6	0	4	6	791
42	172	260	1	4	0	2	5	444
43	219	286	6	15	0	8	7	541
44	344	390	9	32	1	5	20	801
45	311	350	6	28	0	7	19	721
46	96	137	3	5	1	1	27	270
47	215	300	3	5	3	4	76	606
48	264	254	17	27	2	6	14	584
49	295	329	3	4	0	6	39	676
50	167	155	3	0	1	5	13	344
51 52	198	293	58	50	4	4	7	614
53	184	296	3	13	0	3	21	520
54	109 330	298 196	3	9	1 2	6 4	14 22	440 565
55	265	242	5			6	12	536
56	205	409	9	3 17	3	3	18	682
57	247	264	1	30	3	5	16	566
58	247	199	10	17	2	8	28	504
59	217	187	8	38	0	6	23	479
60	179	159	10	18	0	3	10	379
61	274	205	5	7	2	8	6	507
62	333	209	5	5	1	5	4	562
63	261	305	3	2	1	4	3	579
64	284	294	5	1	0	2	7	593
65	329	252	8	4	1	8	5	607
66	235	262	3	5	0	7	8	520
67	249	297	5	3	0	15	10	579
68	224	273	5	5	0	6	4	517
69	300	244	4	1	0	12	3	564
70	154	235	4	10	4	7	2	416
								Contd



Polling Station Level Election Results

Winner, Runner-up and 3rd Party Position & Winning Margin According to Polling Stations in Wardha Assembly in Assembly Election (AE) under Wardha Parliamentary Constituency in Maharashtra (2019)

Polling Station Number	Winner Party	Winner Votes (%)	Runner- up Party	Runner- up Votes (%)	Winning Margin Votes (%)	Third Party	Third Party Votes (%)	Other Votes (%)
71	ВЈР	202 (52.06)	INC	173 (44.59)	29 (7.47)	VBA	3 (0.77)	10 (2.58)
72	INC	438 (53.28)	ВЈР	372 (45.26)	66 (8.02)	BSP	4 (0.49)	8 (0.97)
73	INC	414 (50.86)	ВЈР	338 (41.52)	76 (9.34)	BSP	28 (3.44)	34 (4.18)
74	INC	452 (53.94)	ВЈР	341 (40.69)	111 (13.25)	IND (SPR)	12 (1.43)	33 (3.94)
75	INC	290 (49.4)	ВЈР	204 (34.75)	86 (14.65)	BSP	48 (8.18)	45 (7.67)
76	INC	238 (52.65)	ВЈР	201 (44.47)	37 (8.18)	VBA	5 (1.11)	8 (1.77)
77	INC	395 (51.84)	ВЈР	328 (43.04)	67 (8.8)	BSP	14 (1.84)	25 (3.28)
78	ВЈР	351 (48.68)	INC	309 (42.86)	42 (5.82)	VBA	30 (4.16)	31 (4.3)
79	ВЈР	348 (51.63)	INC	295 (43.77)	53 (7.86)	VBA	11 (1.63)	20 (2.97)
80	INC	294 (44.61)	ВЈР	278 (42.19)	16 (2.42)	BSP	53 (8.04)	34 (5.16)
81	INC	361 (48.26)	ВЈР	337 (45.05)	24 (3.21)	BSP	18 (2.41)	32 (4.28)
82	ВЈР	198 (41.95)	INC	191 (40.47)	7 (1.48)	BSP	39 (8.26)	44 (9.32)
83	INC	245 (46.4)	ВЈР	165 (31.25)	80 (15.15)	BSP	73 (13.83)	45 (8.52)
84	ВЈР	332 (51.71)	INC	272 (42.37)	60 (9.34)	BSP	14 (2.18)	24 (3.74)
85	ВЈР	394 (53.83)	INC	201 (27.46)	193 (26.37)	GGP	73 (9.97)	64 (8.74)
86	INC	364 (50.98)	ВЈР	176 (24.65)	188 (26.33)	GGP	128 (17.93)	46 (6.44)
87	ВЈР	343 (48.04)	INC	305 (42.72)	38 (5.32)	BSP	27 (3.78)	39 (5.46)
88	INC	179 (51.14)	ВЈР	135 (38.57)	44 (12.57)	BSP	16 (4.57)	20 (5.71)
89	INC	77 (40.1)	BJP	76 (39.58)	1 (0.52)	BSP	28 (14.58)	11 (5.73)
90	INC	417 (50.98)	ВЈР	373 (45.6)	44 (5.38)	VBA	6 (0.73)	22 (2.69)
91	INC	188 (56.63)	ВЈР	124 (37.35)	64 (19.28)	BSP	9 (2.71)	11 (3.31)
92	ВЈР	350 (50.07)	INC	312 (44.64)	38 (5.43)	IND (NGG)	14 (2)	23 (3.29)
93	INC	206 (41.53)	BJP	159 (32.06)	47 (9.47)	IND (NGG)	55 (11.09)	76 (15.32)
94	ВЈР	357 (57.58)	INC	242 (39.03)	115 (18.55)	VBA	7 (1.13)	14 (2.26)
95	ВЈР	348 (61.92)	INC	202 (35.94)	146 (25.98)	VBA	6 (1.07)	6 (1.07)
96	ВЈР	472 (59)	INC	288 (36)	184 (23)	BSP	12 (1.5)	28 (3.5)
97	INC	251 (48.27)	BJP	244 (46.92)	7 (1.35)	VBA	12 (2.31)	13 (2.5)
98	ВЈР	350 (51.24)	INC	302 (44.22)	48 (7.02)	VBA	5 (0.73)	26 (3.81)
99	ВЈР	253 (45.59)	INC	234 (42.16)	19 (3.43)	VBA	31 (5.59)	37 (6.67)
100	ВЈР	390 (54.24)	INC	292 (40.61)	98 (13.63)	VBA	8 (1.11)	29 (4.03)
101	INC	254 (53.81)	ВЈР	165 (34.96)	89 (18.85)	VBA	26 (5.51)	27 (5.72)
102	INC	216 (48.87)	ВЈР	188 (42.53)	28 (6.34)	IND (NGG)	13 (2.94)	25 (5.66)
103	ВЈР	382 (52.91)	INC	255 (35.32)	127 (17.59)	BSP	24 (3.32)	61 (8.45)
104	ВЈР	320 (44.69)	INC	287 (40.08)	33 (4.61)	VBA	34 (4.75)	75 (10.47)
105	ВЈР	267 (58.94)	INC	152 (33.55)	115 (25.39)	VBA	11 (2.43)	23 (5.08)



Socio-Economic Amenities - Rural

Access to Education Facilities

	Number of Villages (% of Population)							
Particulars	Available	Not Available		If Not Available (Distance of Nearest Facility)				
			A	В	С			
Govt. Primary School	91 (99)	26 (1)	26 (1)	0 (0)	0 (0)			
Private Primary School	6 (25)	111 (75)	0 (0)	0 (0)	0 (0)			
Govt. Middle School	44 (81)	73 (19)	36 (12)	30 (4)	0 (0)			
Private Middle School	11 (36)	106 (64)	4 (2)	2 (0)	0 (0)			
Govt. Secondary School	18 (53)	99 (47)	31 (18)	32 (13)	14 (3)			
Private Secondary School	2 (7)	115 (93)	12 (10)	7 (2)	3 (1)			
Govt. Senior Secondary School	8 (39)	109 (61)	17 (11)	28 (16)	34 (12)			
Private Senior Secondary School	1 (8)	116 (92)	8 (9)	8 (4)	14 (8)			
Govt. Arts and Science Degree College	0 (0)	117 (100)	7 (5)	29 (32)	46 (33)			
Private Arts and Science Degree College	0 (0)	117 (100)	4 (7)	5 (3)	26 (21)			
Govt. Engineering College	0 (0)	117 (100)	2 (3)	23 (20)	33 (11)			
Private Engineering College	0 (0)	117 (100)	12 (17)	7 (5)	40 (43)			
Govt. Medicine College	0 (0)	117 (100)	0 (0)	4 (10)	50 (19)			
Private Medicine College	0 (0)	117 (100)	5 (13)	5 (4)	53 (53)			
Govt. Management Institute	0 (0)	117 (100)	1 (3)	6 (10)	52 (25)			
Private Management Institute	0 (0)	117 (100)	2 (6)	3 (8)	53 (49)			
Govt. Polytechnic	0 (0)	117 (100)	4 (6)	9 (18)	58 (32)			
Private Polytechnic	0 (0)	117 (100)	9 (14)	1 (2)	36 (28)			
Govt. Vocational Training School/ITI	0 (0)	117 (100)	4 (6)	8 (12)	57 (24)			
Private Vocational Training School/ITI	3 (21)	114 (79)	8 (8)	1 (2)	36 (28)			
Govt. Non Formal Training Centre	0 (0)	117 (100)	1 (3)	6 (10)	52 (25)			
Private Non Formal Training Centre	0 (0)	117 (100)	2 (6)	3 (8)	53 (49)			
Govt. School For Disabled	0 (0)	117 (100)	1 (3)	6 (10)	52 (25)			
Private School For Disabled	0 (0)	117 (100)	2 (6)	3 (8)	53 (49)			
Government Others	0 (0)	117 (100)	0 (0)	0 (0)	0 (0)			
Private Others	1 (8)	116 (92)	0 (0)	0 (0)	0 (0)			

Note : Distance A : Less than 5 km; B : Between 5-10 km; C : 10+ km.; Source : Data Analysis is based on 2011 Census.



DISCLAIMER

The Terms of Use and Disclaimer of Datanet India Private Limited (hereinafter referred to as "Datanet") for use of this analysis report of **Wardha Assembly Constituency (Wardha Vidhan Sabha)**:-

- 1. **Assembly Factbook™** is a Registered Trade Mark owned by Datanet.
- 2. All the maps are sketched and graphical representation only and have not been drawn to the scale and also not to represent the actual geographical area or boundary of the unit.
- 3. The data for the aforesaid analysis is based on authentic sources and has been culled from the various publications of Census, CSO and NSSO for district and block level data, various central and state government departments, Central & State Elections Commissions and the concerned Returning Officers' releases, Electoral Rolls, Election results and allied publications, internal assessment, surveys, estimates and analysis. Therefore, certain adjustment of data at micro level may have been done to arrive closer to the macro data.
- 4. Data have been provided on an "As Is" and "As AVAILABLE" basis
- 5. The colours shown in the maps or diagram and charts of a particular party, alliance or AC are indicative and do not represent them.
- 6. This publication which includes maps, sheets, graphs and data would be the property under copyright of Datanet only. The user may use these for its internal study, analysis and research purposes. It's public display, re-selling or any commercial uses by the user are not allowed.
- 7. Datanet has taken due care and caution in compilation and processing of data and allied information, but does not guarantee the accuracy, adequacy or completeness of any information/analysis and will be not responsible for any errors or omissions or for the results obtained from the use of such information/analysis.
- 8. All the contents for the publication have been culled from various authentic sources and Datanet reasonably believes such sources to be reliable, but does not make any representations, express or implied as to the accuracy or fitness of use of such information. The information or contents of the information/analysis do not constitute advice and should not be relied upon in making (or refraining from making) any decision. Any reliance placed upon the information provided by Datanet is the sole responsibility and strictly at the user's risk.
- 9. In no event will Datanet be liable for any damages (including, without limitation, damages for loss of business projects, or loss of profits) arising in contract, tort or otherwise from the use of or inability to use any of its contents, or from any action taken (or refrained from being taken) as a result of using the analysis or any of its contents. Datanet its directors, owners, editors, officials, employees, distributor and agents or any associate will not be liable for any errors in the information contained or any consequences arising from the use of the contents of the provided information/analysis.
- 10. If any provision of these terms and conditions is held invalid or illegal or unenforceable for any reason by any court of competent jurisdiction, such provision shall be severed and the remainder of provisions of the terms and conditions shall continue in full force and effect as if the Term of Use had been executed with the invalid, illegal or unenforceable provision eliminated.
- 11. If there are any discrepancies in the information provided, please bring it to attention of Datanet for suitable rectification measures.

Buy Online This Complete Book At

Datanet India eBooks Store

www.indiastatpublications.com

or go directly at

http://www.indiastatpublications.com/ Assembly factbook/Maharashtra/Wardha/ Wardha 1 indiastatelections

