

Rajasthan

Assembly Factbook™

Hindaun Assembly Constituency



Key Electoral Data of Hindaun Assembly Constituency (Vidhan Sabha)



(i) indiastat publications

Rajasthan Assembly Factbook™

Hindaun Assembly Constituency



Hindaun Vidhan Sabha

Editor & Director

Dr. R.K. Thukral

Research Editor

Dr. Shafeeq Rahman

Compiled, Researched and Published by

Datanet India Pvt. Ltd.

D-100, 1st Floor, Okhla Industrial Area, Phase-I, New Delhi- 110020.

Ph.: 91-11- 43580781-84

Email: support@indiastatpublications.com Website: www.indiastatelections.com

Online Book Store:

www.indiastatpublications.com

Report No.: AFB/RJ-082-0125

ISBN: 978-93-87267-82-4

First Edition: January, 2018

Eighth Updated Edition: January, 2025

Price: Rs. 11500/-

US\$ 310

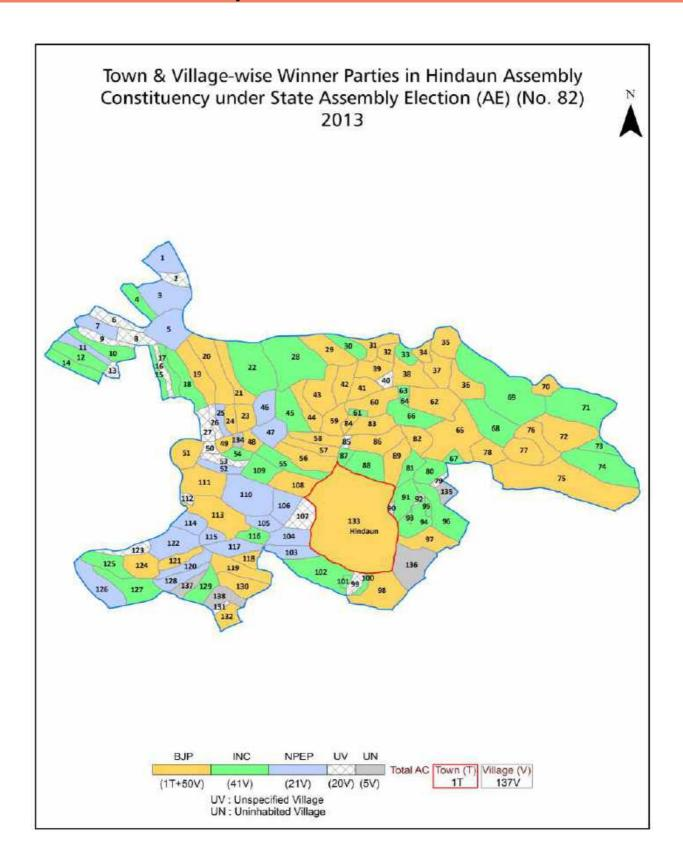
© Datanet India Pvt. Ltd.

All rights reserved. No part of this book may be reproduced, stored in a retrieval system or transmitted in any form or by any means, mechanical photocopying, photographing, scanning, recording or otherwise without the prior written permission of the publisher. Please refer to Disclaimer at page no. 216 for the use of this publication.

Printed in India

No.	Particulars	Page No.				
1	Introduction Assembly Constituency - (Vidhan Sabha) at a Glance Features of Assembly	1-2				
	as per Delimitation Commission of India (2008)					
2	Location and Political Maps Location Map Boundaries of Assembly Constituency - (Vidhan Sabha in District Boundaries of Assembly Constituency under Parliamentary Constituency - (Lok Sabha) Town & Village-wise Winner Parties- 2024, 2023, 2019, 2018, 2014, 2013, 2009 and 2008	3-11				
	Administrative Setup (2011)					
3	District Sub-district Towns Villages Inhabited Villages Uninhabited Villages Village Panchayat Intermediate Panchayat	12-19				
	Demographics (2011)					
4	Population Households Rural/Urban Population Towns and Villages by Population Size Sex Ratio (Total & 0-6 Years) Religious Population Social Population Literacy Rate	20-21				
	Electoral Features					
5	Important Dates of Last Elections Held Electors by Gender Service Electors Voters Voters Turnout Polling Stations & Average Number of Electors per Polling Station Electors by Age Group Present Elected Representatives	22-27				
	Historical Summary Election Results					
6	Vote Share of Major Parties Winning Margin (Number & Percentage Polarity of Parties Summary Result of Assembly Segment of Parliamentary Elections 2024, 2019, 2014, 2009, 2004 and 1999 Summary Result of Assembly Elections 2023, 2018, 2013, 2008, 2003, 1998, 1993, 1990, 1985, 1980, 1977, 1972, 1967, 1962 and 1952	28-50				
	Polling Station Level Election Results					
7	Name and Number of Polling Station 2024, 2023, 2019, 2018, 2014, 2013, 2009 and 2008 Polling Station-wise Electors, Voters & Voters Turnout 2024, 2023, 2019, 2018, 2014, 2013, 2009 and 2008 Polling Station wise Elections Results 2024, 2023, 2019, 2018, 2014, 2013, 2009 and 2008	51-196				
	Share of Assembly Constituency	4.07				
8	Share of Assembly Constituency - (Vidhan Sabha) in State, District and Parliamentary Constituency - (Lok Sabha)	197				
	Socio-Economic Amenities (2011)					
9	Access to Administrative Units Agricultural, Manufacturing and Industrial Commodities Demographic Indicators Education Health & Manpower Drinking Water Supply Sanitation Entertainment and Recreations Infrastructure Power Food Allocation Distribution and Marketing of Agriculture Commodities Infrastructure Transport and Road Infrastructure Communication Banking and Financial Services Land Use Irrigation Source					
10	Abbreviation & Sources	214-215				
11	Disclaimer	216				

Location & Political Map



Administrative Setup

List of Village Panchayat & Intermediate Panchayat (Block) Name - 2011

Village Name	Village Panchayat Name	Intermediate Panchayat Name
Akbarpur	Shri Mahaveerji	Hindaun
Alawara	Jat Nagala	Hindaun
Alipura	Alipura	Hindaun
Areniya Ka Pura	Jat Nagala	Hindaun
Atkoli	Kherli Goojar	Hindaun
Badleta Khurd	Kudhawal	Todabhim
Bahadurpur	Jat Nagala	Hindaun
Bai Jatt	Bai Jatt	Hindaun
Bajna Khurd	Vajna Kalan	Hindaun
Balawas	Kudhawal	Todabhim
Bandh Ka Nagla	Hukmi Khera	Hindaun
Bandh Ka Pura	Phulwara	Hindaun
Banki	Banki	Hindaun
Banwaripur	Gaonri Meena	Hindaun
Barh Karsoli	Karsoli	Hindaun
Beda Banki	Banki	Hindaun
Ber Khera	Vijaypura	Hindaun
Bholooki Kothi	Kudhawal	Todabhim
Bhukrawali	Bhukrawali	Hindaun
Binega	Nagla Meena	Hindaun
Bonl	Bonl	Todabhim
Chak Kanwar Pura	Singhniya	Todabhim
Chak Sikandarpur	Alipura	Hindaun
Chamar Pura	Phulwara	Hindaun
Chandangaon	Chandangaon	Hindaun
Chandeela	Lahchora	Hindaun
Churali	Pali	Hindaun
Danalpur	Danalpur	Hindaun
Deolen	Deolen	Todabhim

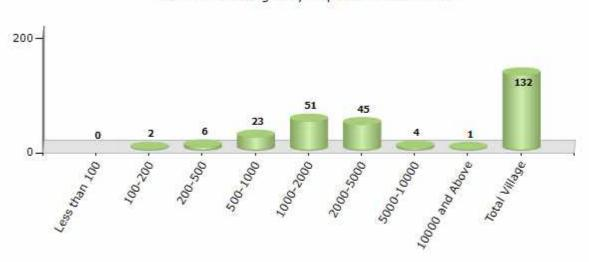


Demographic

Number of Villages by Population Size - 2011

Less than 100	100- 200	200- 500	500- 1000	1000- 2000	2000- 5000	5000- 10000	10000 and Above	Total Village
0	2	6	23	51	45	4	1	132

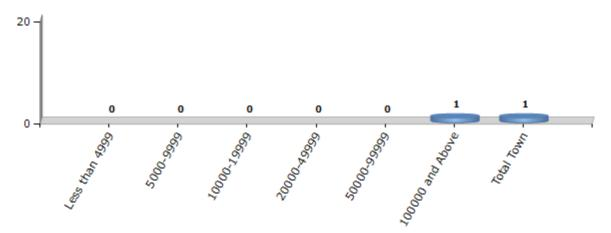




Number of Towns by Population Size - 2011

Less than	5000-9999	10000-	20000-	50000-	100000 and	Total
4999		19999	49999	99999	Above	Town
0	0	0	0	0	1	1

Number of Towns by Population Size - 2011

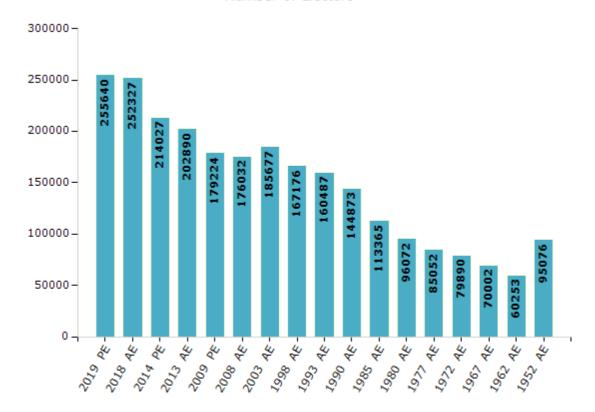


Electoral Features

Electors by Male & Female

Year	Male	Female	Others	Total	Year	Male	Female	Others	Total
2019 PE	136590	119050	0	255640	1993 AE	86614	73873	-	160487
2018 AE	134593	117734	0	252327	1990 AE	78493	66380	-	144873
2014 PE	115939	98088	0	214027	1985 AE	60273	53092	-	113365
2013 AE	110122	92768	0	202890	1980 AE	50741	45331	-	96072
2009 PE	96021	83203	-	179224	1977 AE	45999	39053	-	85052
2008 AE	94119	81913	-	176032	1972 AE	42844	37046	-	79890
2004 PE	-	-	-	-	1967 AE	-	-	-	70002
2003 AE	98972	86705	-	185677	1962 AE	-	-	-	60253
1999 PE	-	-	-	-	1957 AE	-	-	-	-
1998 AE	89997	77179	-	167176	1952 AE	-	-	-	95076

Number of Electors



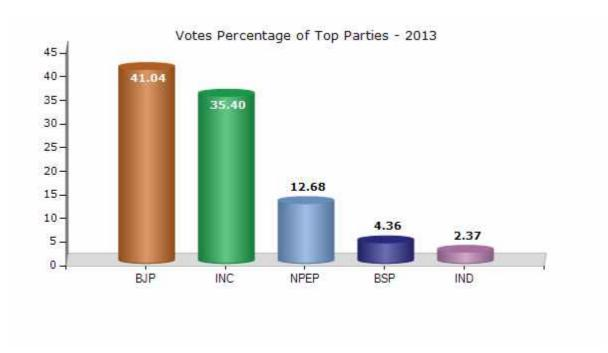
 $\textbf{Note:} \ \mathsf{AE:} \ \mathsf{Assembly} \ \mathsf{Election}, \ \mathsf{PE:} \ \mathsf{Assembly} \ \mathsf{Segment} \ \mathsf{of} \ \mathsf{Parliamentary} \ \mathsf{Election}$



Historical Summary Election Results

Summary Result of Assembly Election - 2013

Candidate Name	Party	Votes	Votes %
Rajkumari	ВЈР	59059	41.04
Bharosilal	INC	50948	35.4
Manju Khairwal	NPEP	18240	12.68
Ramkishan	BSP	6276	4.36
Sampat Koli	IND	3415	2.37
Jagdish Chandra Arya	IND	1147	0.8
Megh Lal Koli	IND	558	0.39
Gopal	RLD	453	0.31
Hukam Singh	RJVP	409	0.28
Surjo	BYS	379	0.26
Mahendra	IPGP	375	0.26
Rameshwar Jatav	SP	289	0.2
	NOTA	2354	1.64



Polling Station Level Election Results

Number and Name of Polling Stations (PS) (2018)

Number of Polling Stations	Name of Polling Stations	Number of Polling Stations	Name of Polling Stations
1	Govt. Adarsh Senior Secondary School Dorawali Room No. 1	22	Govt. Adarsh Senior Secondary School Devlen Left Side
2	Govt. Adarsh Senior Secondary School Dorawali Room No. 2	23	Govt. Utkrisht Upper Primary School Naya Gaon
3	Govt. Secondary School Vishan Pura Room No. 2	24	Govt. Secondary School Piluwa Room No. 4
4	Govt. Secondary School Vishan Pura Room No. 3	25	Govt. Secondary School Piluwa Room No. 5
5	Govt. Secondary School Jonl Right Side	26	Govt. Adarsh Sr. Secondary School Tighriya East Side
6	Govt. Secondary School Jonl Left Side	27	Govt. Adarsh Sr. Secondary School Central Part Tighriya
7	Govt. Adarsh Senior Secondary School Bounl West Side	28	Govt. Primary School Ranmalpada
8	Govt. Adarsh Senior Secondary School Bounl Room No. 1	29	Govt. Adarsh Sr. Secondary School West Side Tighriya
9	Govt. Adarsh Senior Secondary School Bounl Room No. 2	30	Govt. Primary School Mosalpur
10	Govt. Adarsh Senior Secondary School Bounl Room No. 3	31	Govt. Adarsh Sr. Secondary School Kherli Gurjar Right Part
11	Govt. Primary School Mohanpur	32	Govt. Adarsh Sr. Secondary School Kherli Gurjar Left Side
12	Govt. Adarsh Senior Secondary School Kudhawal	33	Govt. Utkrisht Upper Primary School Atkoli
13	Govt. Primary School Nagal Sultanpur	34	Govt. Adarsh Senior Secondary School Ghonsla East Side
14	Govt. Utkrisht Primary School Shankarpur	35	Govt. Adarsh Senior Secondary School Ghonsla West Side
15	Govt. Primary School Bedletakhurd	36	Govt. Adarsh Senior Secondary School Pali
16	Govt. Utkrisht Upper Primary School Karampura	37	Govt. Upper Primary School Sighan Jatt
17	Swatantrata Senani Suraj Bhan Gurjar Govt. Adarsh Senior Secondary School Jagdeeshpura	38	Govt. Utkrisht Upper Primary School Churali
18	Govt. Primary School Jai Singh Pura	39	Govt. Secondary School Sitapur
19	Govt. Adarsh Senior Secondary School Mahmadpur Room No. 1	40	Govt. Adarsh Senior Secondary School Vijaypura Room No. 1
20	Govt. Adarsh Senior Secondary School Mahmadpur Room No. 2	41	Govt. Adarsh Senior Secondary School Vijaypura Room No. 2
21	Govt. Adarsh Senior Secondary School Devlen Right Part	42	Govt. Utkrasht Upper Primary School Berkhera Room No. 1



Polling Station Level Election Results

Polling Station-wise Votes Secured by Overall Top Five Parties in Hindaun Assembly in Assembly Election (AE) under Karauli-Dholpur Parliamentary Constituency in Rajasthan (2018)

Number of Polling Station	Winner - Bharosi Lal (INC)	Runner-up - Manju Khairwal (BJP)	3rd - Shashi Dutta (RLTP)	4th - Shivnarayan (BYS)	5th - NA (NA)	NOTA	Other	Total Votes Secured
36	44	786	10	4	0	9	0	853
37	581	112	0	0	0	1	0	694
38	335	524	1	2	0	3	0	865
39	652	311	3	3	0	1	0	970
40	21	672	3	0	0	1	0	697
41	254	335	2	3	0	12	0	
42	41	649	4	4	0	5	0	703
43	488	49	2	2	0	9	0	550
44	80	473	3	7	0	16	0	
45	330	294	1	0	0	4	0	
46	604	66	2	2	0	5	0	679
47	94	418	5	1	0	3	0	
48	90	786	9	6	0	6	0	897
49	749	25	1	2	0	1	0	
50	502	468	5	4	0	4	0	983
51	516	2	0	0	0	0	0	518
52	189	527	1	0	0	0 5	0	
53 54	422 529	139 38	1	2	0	7	0	569 578
55	48	765	3	2	0	5	0	
56	745	54	2	1	0	4	0	
57	745	571	2	8	0	5	0	
58	550	251	4	1	0	6	0	812
59	215	580	6	2	0	12	0	815
60	381	599	7	13	0	6	0	
61	192	730	12	4	0	8	0	946
62	448	287	0	0	0	6	0	741
63	128	806	2	1	0	5	0	942
64	491	309	3	1	0	2	0	
65	38	671	5	3	0	3	0	720
66	599	7	0	3	0	4	0	613
67	255	620	3	10	0	13	0	
68	320	335	5	0	0	1	0	
69	407	149	3	3	0	4	0	566
70	197	440	2	0	0	1	0	640
-								Contd



Polling Station Level Election Results

Winner, Runner-up and 3rd Party Position & Winning Margin According to Polling Stations in Hindaun Assembly in Assembly Election (AE) under Karauli-Dholpur Parliamentary Constituency in Rajasthan (2018)

Polling Station Number	Winner Party	Winner Votes (%)	Runner- up Party	Runner- up Votes (%)	Winning Margin Votes (%)	Third Party	Third Party Votes (%)	Other Votes (%)
71	ВЈР	559 (78.07)	INC	148 (20.67)	411 (57.4)	RLTP	3 (0.42)	6 (0.84)
72	ВЈР	297 (67.5)	INC	136 (30.91)	161 (36.59)	RLTP	3 (0.68)	4 (0.91)
73	INC	721 (93.03)	ВЈР	42 (5.42)	679 (87.61)	RLTP	1 (0.13)	11 (1.42)
74	ВЈР	581 (70)	INC	242 (29.16)	339 (40.84)	RLTP	4 (0.48)	3 (0.36)
75	ВЈР	492 (61.42)	INC	297 (37.08)	195 (24.34)	RLTP	4 (0.5)	8 (1)
76	INC	720 (88.78)	ВЈР	83 (10.23)	637 (78.55)	RLTP	2 (0.25)	6 (0.74)
77	INC	586 (67.36)	ВЈР	270 (31.03)	316 (36.33)	RLTP	6 (0.69)	8 (0.92)
78	INC	625 (86.81)	ВЈР	87 (12.08)	538 (74.73)	RLTP	1 (0.14)	7 (0.97)
79	INC	445 (72.83)	ВЈР	156 (25.53)	289 (47.3)	BYS	4 (0.65)	6 (0.98)
80	INC	629 (89.86)	ВЈР	61 (8.71)	568 (81.15)	BYS	3 (0.43)	7 (1)
81	ВЈР	412 (53.86)	INC	331 (43.27)	81 (10.59)	BYS	8 (1.05)	14 (1.83)
82	INC	560 (76.4)	ВЈР	160 (21.83)	400 (54.57)	RLTP	4 (0.55)	9 (1.23)
83	ВЈР	681 (84.81)	INC	91 (11.33)	590 (73.48)	BYS	12 (1.49)	19 (2.37)
84	INC	508 (74.71)	ВЈР	156 (22.94)	352 (51.77)	RLTP	7 (1.03)	9 (1.32)
85	INC	523 (70.39)	ВЈР	180 (24.23)	343 (46.16)	BYS	12 (1.62)	28 (3.77)
86	INC	348 (50.07)	ВЈР	328 (47.19)	20 (2.88)	RLTP	5 (0.72)	14 (2.01)
87	ВЈР	411 (74.59)	INC	134 (24.32)	277 (50.27)	RLTP	1 (0.18)	5 (0.91)
88	INC	474 (77.32)	ВЈР	129 (21.04)	345 (56.28)	RLTP	7 (1.14)	3 (0.49)
89	INC	291 (55.32)	ВЈР	219 (41.63)	72 (13.69)	BYS	4 (0.76)	12 (2.28)
90	INC	421 (52.82)	ВЈР	351 (44.04)	70 (8.78)	BYS	4 (0.5)	21 (2.63)
91	INC	807 (98.41)	ВЈР	8 (0.98)	799 (97.43)	RLTP	1 (0.12)	4 (0.49)
92	INC	827 (93.13)	ВЈР	31 (3.49)	796 (89.64)	RLTP	9 (1.01)	21 (2.36)
93	ВЈР	325 (50.08)	INC	305 (47)	20 (3.08)	BYS	6 (0.92)	13 (2)
94	ВЈР	718 (84.77)	INC	107 (12.63)	611 (72.14)	BYS	9 (1.06)	13 (1.53)
95	INC	624 (83.87)	ВЈР	114 (15.32)	510 (68.55)	RLTP	1 (0.13)	5 (0.67)
96	INC	451 (58.42)	ВЈР	312 (40.41)	139 (18.01)	RLTP	4 (0.52)	5 (0.65)
97	INC	437 (67.33)	ВЈР	202 (31.12)	235 (36.21)	RLTP	2 (0.31)	8 (1.23)
98	ВЈР	398 (73.3)	INC	130 (23.94)	268 (49.36)	BYS	7 (1.29)	8 (1.47)
99	ВЈР	327 (85.16)	INC	56 (14.58)	271 (70.58)	RLTP	1 (0.26)	0 (0)
100	ВЈР	501 (55.6)	INC	375 (41.62)	126 (13.98)	RLTP	8 (0.89)	17 (1.89)
101	INC	639 (69.08)	ВЈР	256 (27.68)	383 (41.4)	BYS	5 (0.54)	25 (2.7)
102	INC	425 (88.17)	ВЈР	47 (9.75)	378 (78.42)	RLTP	4 (0.83)	6 (1.24)
103	ВЈР	259 (53.85)	INC	207 (43.04)	52 (10.81)	RLTP	6 (1.25)	9 (1.87)
104	ВЈР	673 (71.67)	INC	242 (25.77)	431 (45.9)	RLTP	11 (1.17)	13 (1.38)
105	INC	921 (93.6)	ВЈР	57 (5.79)	864 (87.81)	BYS	5 (0.51)	1 (0.1)



Socio-Economic Amenities - Rural

Access to Education Facilities

Govt. Secondary School 55 (65) 77 (35) 44 (21) 9 (4) 1 (0) Private Secondary School 39 (45) 93 (55) 8 (3) 4 (1) 0 (0) Govt. Senior Secondary School 15 (22) 117 (78) 59 (39) 42 (24) 6 (3) Private Senior Secondary School 12 (22) 120 (78) 3 (2) 0 (0) 0 (0) Govt. Arts and Science Degree College 0 (0) 132 (100) 13 (10) 44 (33) 69 (52)	Number of Village (% of Population)								
Govt. Primary School 125 (99) 7 (1) 0 (0) 1 (0) 0 (0) Private Primary School 86 (80) 46 (20) 6 (1) 0 (0) 0 (0) Govt. Middle School 85 (82) 47 (18) 19 (7) 5 (1) 1 (0) Private Middle School 69 (69) 63 (31) 5 (1) 3 (1) 0 (0) Govt. Secondary School 55 (65) 77 (35) 44 (21) 9 (4) 1 (0) Private Secondary School 39 (45) 93 (55) 8 (3) 4 (1) 0 (0) Govt. Senior Secondary School 15 (22) 117 (78) 59 (39) 42 (24) 6 (3) Private Senior Secondary School 12 (22) 120 (78) 3 (2) 0 (0) 0 (0) Govt. Arts and Science Degree College 0 (0) 132 (100) 13 (10) 44 (33) 69 (52) Private Arts and Science Degree College 1 (1) 131 (99) 1 (1) 3 (2) 1 (1) Govt. Engineering College 0 (0) 132 (100) 0 (0) 0 (0) 102 (71) Pr	Particulars	Available	Not Available						
Private Primary School 86 (80) 46 (20) 6 (1) 0 (0) 0 (0) Govt. Middle School 85 (82) 47 (18) 19 (7) 5 (1) 1 (0) Private Middle School 69 (69) 63 (31) 5 (1) 3 (1) 0 (0) Govt. Secondary School 55 (65) 77 (35) 44 (21) 9 (4) 1 (0) Private Secondary School 39 (45) 93 (55) 8 (3) 4 (1) 0 (0) Govt. Senior Secondary School 15 (22) 117 (78) 59 (39) 42 (24) 6 (3) Private Senior Secondary School 12 (22) 120 (78) 3 (2) 0 (0) 0 (0) Govt. Arts and Science Degree College 0 (0) 132 (100) 13 (10) 44 (33) 69 (52) Private Arts and Science Degree College 1 (1) 131 (99) 1 (1) 3 (2) 1 (1) Govt. Engineering College 0 (0) 132 (100) 0 (0) 0 (0) 102 (71) Private Engineering College 0 (0) 132 (100) 0 (0) 0 (0) 127 (92)				A	В	С			
Govt. Middle School 85 (82) 47 (18) 19 (7) 5 (1) 1 (0) Private Middle School 69 (69) 63 (31) 5 (1) 3 (1) 0 (0) Govt. Secondary School 55 (65) 77 (35) 44 (21) 9 (4) 1 (0) Private Secondary School 39 (45) 93 (55) 8 (3) 4 (1) 0 (0) Govt. Senior Secondary School 15 (22) 117 (78) 59 (39) 42 (24) 6 (3) Private Senior Secondary School 12 (22) 120 (78) 3 (2) 0 (0) 0 (0) Govt. Arts and Science Degree College 0 (0) 132 (100) 13 (10) 44 (33) 69 (52) Private Arts and Science Degree College 1 (1) 131 (99) 1 (1) 3 (2) 1 (1) Govt. Engineering College 0 (0) 132 (100) 0 (0) 0 (0) 102 (71) Private Engineering College 0 (0) 132 (100) 0 (0) 0 (0) 127 (92) Govt. Medicine College 0 (0) 132 (100) 0 (0) 0 (0) 127 (92)	Govt. Primary School	125 (99)	7 (1)	0 (0)	1 (0)	0 (0)			
Private Middle School 69 (69) 63 (31) 5 (1) 3 (1) 0 (0) Govt. Secondary School 55 (65) 77 (35) 44 (21) 9 (4) 1 (0) Private Secondary School 39 (45) 93 (55) 8 (3) 4 (1) 0 (0) Govt. Senior Secondary School 15 (22) 117 (78) 59 (39) 42 (24) 6 (3) Private Senior Secondary School 12 (22) 120 (78) 3 (2) 0 (0) 0 (0) Govt. Arts and Science Degree College 0 (0) 132 (100) 13 (10) 44 (33) 69 (52) Private Arts and Science Degree College 1 (1) 131 (99) 1 (1) 3 (2) 1 (1) Govt. Engineering College 0 (0) 132 (100) 0 (0) 0 (0) 102 (71) Private Engineering College 0 (0) 132 (100) 0 (0) 2 (2) 28 (27) Govt. Medicine College 0 (0) 132 (100) 0 (0) 0 (0) 127 (92) Private Medicine College 0 (0) 132 (100) 0 (0) 0 (0) 5 (8) <t< td=""><td>Private Primary School</td><td>86 (80)</td><td>46 (20)</td><td>6 (1)</td><td>0 (0)</td><td>0 (0)</td></t<>	Private Primary School	86 (80)	46 (20)	6 (1)	0 (0)	0 (0)			
Govt. Secondary School 55 (65) 77 (35) 44 (21) 9 (4) 1 (0) Private Secondary School 39 (45) 93 (55) 8 (3) 4 (1) 0 (0) Govt. Senior Secondary School 15 (22) 117 (78) 59 (39) 42 (24) 6 (3) Private Senior Secondary School 12 (22) 120 (78) 3 (2) 0 (0) 0 (0) Govt. Arts and Science Degree College 0 (0) 132 (100) 13 (10) 44 (33) 69 (52) Private Arts and Science Degree College 1 (1) 131 (99) 1 (1) 3 (2) 1 (1) Govt. Engineering College 0 (0) 132 (100) 0 (0) 0 (0) 102 (71) Private Engineering College 0 (0) 132 (100) 0 (0) 2 (2) 28 (27) Govt. Medicine College 0 (0) 132 (100) 0 (0) 0 (0) 127 (92) Private Medicine College 0 (0) 132 (100) 0 (0) 0 (0) 5 (8) Govt. Management Institute 0 (0) 132 (100) 0 (0) 1 (1) 1 (1) <td< td=""><td>Govt. Middle School</td><td>85 (82)</td><td>47 (18)</td><td>19 (7)</td><td>5 (1)</td><td>1 (0)</td></td<>	Govt. Middle School	85 (82)	47 (18)	19 (7)	5 (1)	1 (0)			
Private Secondary School 39 (45) 93 (55) 8 (3) 4 (1) 0 (0) Govt. Senior Secondary School 15 (22) 117 (78) 59 (39) 42 (24) 6 (3) Private Senior Secondary School 12 (22) 120 (78) 3 (2) 0 (0) 0 (0) Govt. Arts and Science Degree College 0 (0) 132 (100) 13 (10) 44 (33) 69 (52) Private Arts and Science Degree College 1 (1) 131 (99) 1 (1) 3 (2) 1 (1) Govt. Engineering College 0 (0) 132 (100) 0 (0) 0 (0) 102 (71) Private Engineering College 0 (0) 132 (100) 0 (0) 2 (2) 28 (27) Govt. Medicine College 0 (0) 132 (100) 0 (0) 0 (0) 127 (92) Private Medicine College 0 (0) 132 (100) 0 (0) 0 (0) 5 (8) Govt. Management Institute 0 (0) 132 (100) 0 (0) 1 (1) 1 (0) 107 (75) Private Management Institute 0 (0) 132 (100) 0 (0) 0 (0)	Private Middle School	69 (69)	63 (31)	5 (1)	3 (1)	0 (0)			
Govt. Senior Secondary School 15 (22) 117 (78) 59 (39) 42 (24) 6 (3) Private Senior Secondary School 12 (22) 120 (78) 3 (2) 0 (0) 0 (0) Govt. Arts and Science Degree College 0 (0) 132 (100) 13 (10) 44 (33) 69 (52) Private Arts and Science Degree College 1 (1) 131 (99) 1 (1) 3 (2) 1 (1) Govt. Engineering College 0 (0) 132 (100) 0 (0) 0 (0) 100 100 100 100 100 100 100 100 100 100 100 100 127 (92) 100 100 0 (0) 100	Govt. Secondary School	55 (65)	77 (35)	44 (21)	9 (4)	1 (0)			
Private Senior Secondary School 12 (22) 120 (78) 3 (2) 0 (0) 0 (0) Govt. Arts and Science Degree College 0 (0) 132 (100) 13 (10) 44 (33) 69 (52) Private Arts and Science Degree College 1 (1) 131 (99) 1 (1) 3 (2) 1 (1) Govt. Engineering College 0 (0) 132 (100) 0 (0) 0 (0) 102 (71) Private Engineering College 0 (0) 132 (100) 0 (0) 2 (2) 28 (27) Govt. Medicine College 0 (0) 132 (100) 0 (0) 0 (0) 127 (92) Private Medicine College 0 (0) 132 (100) 0 (0) 0 (0) 5 (8) Govt. Management Institute 0 (0) 132 (100) 0 (0) 1 (1) 1 (0) 107 (75) Private Management Institute 0 (0) 132 (100) 0 (0) 1 (1) 2 (23) Govt. Polytechnic 0 (0) 132 (100) 0 (0) 0 (0) 43 (32) Govt. Vocational Training School/ITI 0 (0) 132 (100) 5 (5) 16 (12)	Private Secondary School	39 (45)	93 (55)	8 (3)	4 (1)	0 (0)			
Govt. Arts and Science Degree College 0 (0) 132 (100) 13 (10) 44 (33) 69 (52) Private Arts and Science Degree College 1 (1) 131 (99) 1 (1) 3 (2) 1 (1) Govt. Engineering College 0 (0) 132 (100) 0 (0) 0 (0) 102 (71) Private Engineering College 0 (0) 132 (100) 0 (0) 2 (2) 28 (27) Govt. Medicine College 0 (0) 132 (100) 0 (0) 0 (0) 127 (92) Private Medicine College 0 (0) 132 (100) 0 (0) 0 (0) 5 (8) Govt. Management Institute 0 (0) 132 (100) 1 (1) 1 (0) 107 (75) Private Management Institute 0 (0) 132 (100) 0 (0) 1 (1) 22 (23) Govt. Polytechnic 0 (0) 132 (100) 0 (0) 0 (0) 89 (68) Private Polytechnic 0 (0) 132 (100) 0 (0) 0 (0) 43 (32) Govt. Vocational Training School/ITI 0 (0) 132 (100) 5 (5) 16 (12) 19 (15) </td <td>Govt. Senior Secondary School</td> <td>15 (22)</td> <td>117 (78)</td> <td>59 (39)</td> <td>42 (24)</td> <td>6 (3)</td>	Govt. Senior Secondary School	15 (22)	117 (78)	59 (39)	42 (24)	6 (3)			
Private Arts and Science Degree College 1 (1) 131 (99) 1 (1) 3 (2) 1 (1) Govt. Engineering College 0 (0) 132 (100) 0 (0) 0 (0) 102 (71) Private Engineering College 0 (0) 132 (100) 0 (0) 2 (2) 28 (27) Govt. Medicine College 0 (0) 132 (100) 0 (0) 0 (0) 127 (92) Private Medicine College 0 (0) 132 (100) 0 (0) 0 (0) 5 (8) Govt. Management Institute 0 (0) 132 (100) 1 (1) 1 (0) 107 (75) Private Management Institute 0 (0) 132 (100) 0 (0) 1 (1) 22 (23) Govt. Polytechnic 0 (0) 132 (100) 0 (0) 0 (0) 89 (68) Private Polytechnic 0 (0) 132 (100) 0 (0) 0 (0) 43 (32) Govt. Vocational Training School/ITI 0 (0) 132 (100) 5 (5) 16 (12) 19 (15)	Private Senior Secondary School	12 (22)	120 (78)	3 (2)	0 (0)	0 (0)			
Govt. Engineering College 0 (0) 132 (100) 0 (0) 0 (0) 102 (71) Private Engineering College 0 (0) 132 (100) 0 (0) 2 (2) 28 (27) Govt. Medicine College 0 (0) 132 (100) 0 (0) 0 (0) 127 (92) Private Medicine College 0 (0) 132 (100) 0 (0) 0 (0) 5 (8) Govt. Management Institute 0 (0) 132 (100) 1 (1) 1 (0) 107 (75) Private Management Institute 0 (0) 132 (100) 0 (0) 1 (1) 22 (23) Govt. Polytechnic 0 (0) 132 (100) 0 (0) 0 (0) 89 (68) Private Polytechnic 0 (0) 132 (100) 0 (0) 0 (0) 43 (32) Govt. Vocational Training School/ITI 0 (0) 132 (100) 5 (5) 16 (12) 19 (15)	Govt. Arts and Science Degree College	0 (0)	132 (100)	13 (10)	44 (33)	69 (52)			
Private Engineering College 0 (0) 132 (100) 0 (0) 2 (2) 28 (27) Govt. Medicine College 0 (0) 132 (100) 0 (0) 0 (0) 127 (92) Private Medicine College 0 (0) 132 (100) 0 (0) 0 (0) 5 (8) Govt. Management Institute 0 (0) 132 (100) 1 (1) 1 (0) 107 (75) Private Management Institute 0 (0) 132 (100) 0 (0) 1 (1) 22 (23) Govt. Polytechnic 0 (0) 132 (100) 0 (0) 0 (0) 89 (68) Private Polytechnic 0 (0) 132 (100) 0 (0) 0 (0) 43 (32) Govt. Vocational Training School/ITI 0 (0) 132 (100) 5 (5) 16 (12) 19 (15)	Private Arts and Science Degree College	1 (1)	131 (99)	1 (1)	3 (2)	1 (1)			
Govt. Medicine College 0 (0) 132 (100) 0 (0) 0 (0) 127 (92) Private Medicine College 0 (0) 132 (100) 0 (0) 0 (0) 5 (8) Govt. Management Institute 0 (0) 132 (100) 1 (1) 1 (0) 107 (75) Private Management Institute 0 (0) 132 (100) 0 (0) 1 (1) 22 (23) Govt. Polytechnic 0 (0) 132 (100) 0 (0) 0 (0) 89 (68) Private Polytechnic 0 (0) 132 (100) 0 (0) 0 (0) 43 (32) Govt. Vocational Training School/ITI 0 (0) 132 (100) 5 (5) 16 (12) 19 (15)	Govt. Engineering College	0 (0)	132 (100)	0 (0)	0 (0)	102 (71)			
Private Medicine College 0 (0) 132 (100) 0 (0) 0 (0) 5 (8) Govt. Management Institute 0 (0) 132 (100) 1 (1) 1 (0) 107 (75) Private Management Institute 0 (0) 132 (100) 0 (0) 1 (1) 22 (23) Govt. Polytechnic 0 (0) 132 (100) 0 (0) 0 (0) 89 (68) Private Polytechnic 0 (0) 132 (100) 0 (0) 0 (0) 43 (32) Govt. Vocational Training School/ITI 0 (0) 132 (100) 5 (5) 16 (12) 19 (15)	Private Engineering College	0 (0)	132 (100)	0 (0)	2 (2)	28 (27)			
Govt. Management Institute 0 (0) 132 (100) 1 (1) 1 (0) 107 (75) Private Management Institute 0 (0) 132 (100) 0 (0) 1 (1) 22 (23) Govt. Polytechnic 0 (0) 132 (100) 0 (0) 0 (0) 89 (68) Private Polytechnic 0 (0) 132 (100) 0 (0) 0 (0) 43 (32) Govt. Vocational Training School/ITI 0 (0) 132 (100) 5 (5) 16 (12) 19 (15)	Govt. Medicine College	0 (0)	132 (100)	0 (0)	0 (0)	127 (92)			
Private Management Institute 0 (0) 132 (100) 0 (0) 1 (1) 22 (23) Govt. Polytechnic 0 (0) 132 (100) 0 (0) 0 (0) 89 (68) Private Polytechnic 0 (0) 132 (100) 0 (0) 0 (0) 43 (32) Govt. Vocational Training School/ITI 0 (0) 132 (100) 5 (5) 16 (12) 19 (15)	Private Medicine College	0 (0)	132 (100)	0 (0)	0 (0)	5 (8)			
Govt. Polytechnic 0 (0) 132 (100) 0 (0) 0 (0) 89 (68) Private Polytechnic 0 (0) 132 (100) 0 (0) 0 (0) 43 (32) Govt. Vocational Training School/ITI 0 (0) 132 (100) 5 (5) 16 (12) 19 (15)	Govt. Management Institute	0 (0)	132 (100)	1 (1)	1 (0)	107 (75)			
Private Polytechnic 0 (0) 132 (100) 0 (0) 0 (0) 43 (32) Govt. Vocational Training School/ITI 0 (0) 132 (100) 5 (5) 16 (12) 19 (15)	Private Management Institute	0 (0)	132 (100)	0 (0)	1 (1)	22 (23)			
Govt. Vocational Training School/ITI 0 (0) 132 (100) 5 (5) 16 (12) 19 (15)	Govt. Polytechnic	0 (0)	132 (100)	0 (0)	0 (0)	89 (68)			
	Private Polytechnic	0 (0)	132 (100)	0 (0)	0 (0)	43 (32)			
Private Vocational Training School/ITI 1 (1) 131 (99) 18 (14) 38 (27) 31 (22)	Govt. Vocational Training School/ITI	0 (0)	132 (100)	5 (5)	16 (12)	19 (15)			
	Private Vocational Training School/ITI	1 (1)	131 (99)	18 (14)	38 (27)	31 (22)			
Govt. Non Formal Training Centre 0 (0) 132 (100) 7 (6) 30 (20) 51 (33)	Govt. Non Formal Training Centre	0 (0)	132 (100)	7 (6)	30 (20)	51 (33)			
Private Non Formal Training Centre 0 (0) 132 (100) 4 (3) 12 (13) 28 (25)	Private Non Formal Training Centre	0 (0)	132 (100)	4 (3)	12 (13)	28 (25)			
Govt. School For Disabled 0 (0) 132 (100) 0 (0) 0 (0) 113 (77)	Govt. School For Disabled	0 (0)	132 (100)	0 (0)	0 (0)	113 (77)			
Private School For Disabled 0 (0) 132 (100) 0 (0) 0 (0) 19 (23)	Private School For Disabled	0 (0)	132 (100)	0 (0)	0 (0)	19 (23)			
Government Others 0 (0) 132 (100) 0 (0) 0 (0) 0 (0)	Government Others	0 (0)	132 (100)	0 (0)	0 (0)	0 (0)			
Private Others 0 (0) 132 (100) 0 (0) 0 (0) 0 (0)	Private Others	0 (0)	132 (100)	0 (0)	0 (0)	0 (0)			

Note : Distance A : Less than 5 km; B : Between 5-10 km; C : 10+ km.; Source : Data Analysis is based on 2011 Census.



DISCLAIMER

The Terms of Use and Disclaimer of Datanet India Private Limited (hereinafter referred to as "Datanet") for use of this analysis report of **Hindaun Assembly Constituency (Hindaun Vidhan Sabha)**:-

- 1. **Assembly Factbook™** is a Registered Trade Mark owned by Datanet.
- 2. All the maps are sketched and graphical representation only and have not been drawn to the scale and also not to represent the actual geographical area or boundary of the unit.
- 3. The data for the aforesaid analysis is based on authentic sources and has been culled from the various publications of Census, CSO and NSSO for district and block level data, various central and state government departments, Central & State Elections Commissions and the concerned Returning Officers' releases, Electoral Rolls, Election results and allied publications, internal assessment, surveys, estimates and analysis. Therefore, certain adjustment of data at micro level may have been done to arrive closer to the macro data.
- 4. Data have been provided on an "As Is" and "As AVAILABLE" basis
- 5. The colours shown in the maps or diagram and charts of a particular party, alliance or AC are indicative and do not represent them.
- 6. This publication which includes maps, sheets, graphs and data would be the property under copyright of Datanet only. The user may use these for its internal study, analysis and research purposes. It's public display, re-selling or any commercial uses by the user are not allowed.
- 7. Datanet has taken due care and caution in compilation and processing of data and allied information, but does not guarantee the accuracy, adequacy or completeness of any information/analysis and will be not responsible for any errors or omissions or for the results obtained from the use of such information/analysis.
- 8. All the contents for the publication have been culled from various authentic sources and Datanet reasonably believes such sources to be reliable, but does not make any representations, express or implied as to the accuracy or fitness of use of such information. The information or contents of the information/analysis do not constitute advice and should not be relied upon in making (or refraining from making) any decision. Any reliance placed upon the information provided by Datanet is the sole responsibility and strictly at the user's risk.
- 9. In no event will Datanet be liable for any damages (including, without limitation, damages for loss of business projects, or loss of profits) arising in contract, tort or otherwise from the use of or inability to use any of its contents, or from any action taken (or refrained from being taken) as a result of using the analysis or any of its contents. Datanet its directors, owners, editors, officials, employees, distributor and agents or any associate will not be liable for any errors in the information contained or any consequences arising from the use of the contents of the provided information/analysis.
- 10. If any provision of these terms and conditions is held invalid or illegal or unenforceable for any reason by any court of competent jurisdiction, such provision shall be severed and the remainder of provisions of the terms and conditions shall continue in full force and effect as if the Term of Use had been executed with the invalid, illegal or unenforceable provision eliminated.
- 11. If there are any discrepancies in the information provided, please bring it to attention of Datanet for suitable rectification measures.

Buy Online This Complete Book At

Datanet India eBooks Store

www.indiastatpublications.com

or go directly at

http://www.indiastatpublications.com/ Assembly factbook/Rajasthan/Karauli-Dholpur/ Hindaun () indiastatelections

