

# Bihar **Assembly Factbook**<sup>™</sup> Harlakhi Assembly Constituency



Key Electoral Data of Harlakhi Assembly Constituency (Vidhan Sabha)



# Bihar Assembly Factbook<sup>™</sup>

### Harlakhi Assembly Constituency



### Harlakhi Vidhan Sabha

#### **Editor & Director**

Dr. R.K. Thukral

#### **Research Editor**

Dr. Shafeeq Rahman

#### Compiled, Researched and Published by

Datanet India Pvt. Ltd. D-100, 1st Floor, Okhla Industrial Area, Phase-I, New Delhi- 110020. Ph.: 91-11- 43580781-84 Email : support@indiastatpublications.com Website : www.indiastatelections.com

#### **Online Book Store :**

www.indiastatpublications.com

Report No. : AFB/BR-031-0125

**ISBN :** 978-93-5313-087-9

First Edition : January, 2018

#### Eighth Updated Edition : January, 2025

Price : Rs. 11500/-

US\$ 310

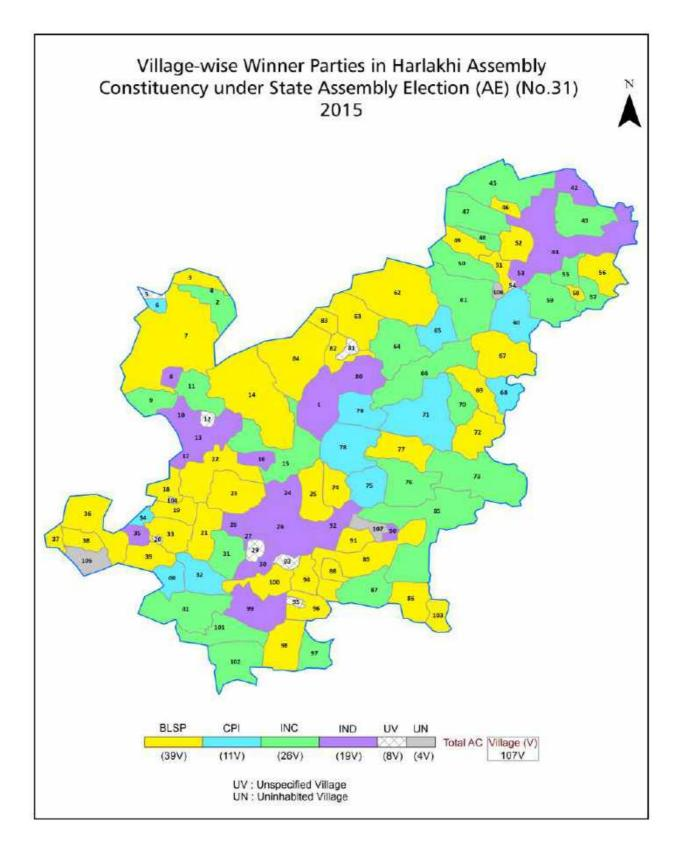
#### © Datanet India Pvt. Ltd.

All rights reserved. No part of this book may be reproduced, stored in a retrieval system or transmitted in any form or by any means, mechanical photocopying, photographing, scanning, recording or otherwise without the prior written permission of the publisher. Please refer to Disclaimer at page no. 234 for the use of this publication.

Printed in India

No.	Particulars	Page No.
1	<b>Introduction</b> Assembly Constituency - (Vidhan Sabha) at a Glance   Features of Assembly as per Delimitation Commission of India (2008)	1-2
	Location and Political Maps	
2	Location Map   Boundaries of Assembly Constituency - (Vidhan Sabha) in District   Boundaries of Assembly Constituency under Parliamentary Constituency - (Lok Sabha)   Village-wise Winner Parties- 2024, 2020, 2019, 2015, 2014, 2010 and 2009	3-11
	Administrative Setup (2011)	
3	District   Sub-district   Towns   Villages   Inhabited Villages   Uninhabited Villages   Village Panchayat   Intermediate Panchayat	12-18
	Demographics (2011)	
4	Population   Households   Rural/Urban Population   Villages by Population Size   Sex Ratio (Total & 0-6 Years)   Religious Population   Social Population   Literacy Rate	19-20
	Electoral Features	
5	Important Dates of Last Elections Held   Electors by Gender   Service Electors   Voters   Voters Turnout   Polling Stations & Average Number of Electors per Polling Station   Electors by Age Group   Present Elected Representatives	21-26
	Historical Summary Election Results	
6	Vote Share of Major Parties   Winning Margin (Number & Percentage)   Polarity of Parties   Summary Result of Assembly Segment of Parliamentary Elections 2024, 2019, 2014, 2009, 2004 and 1999   Summary Result of Assembly Elections 2020, 2015, 2010, 2005 (Oct), 2005 (Feb), 2000, 1995, 1990, 1985, 1980, 1977, 1972, 1969, 1967, 1962 and 1952	27-51
	Polling Station Level Election Results	
7	Name and Number of Polling Station 2024, 2020, 2019, 2015, 2014, 2010 and 2009   Polling Station-wise Electors, Voters & Voters Turnout 2024, 2020, 2019, 2015, 2014, 2010 and 2009   Polling Station wise Elections Results 2024, 2020, 2019, 2015, 2014, 2010 and 2009	52-213
	Share of Assembly Constituency	
8	Share of Assembly Constituency - (Vidhan Sabha) in State, District and Parliamentary Constituency - (Lok Sabha)	214
	Socio-Economic Amenities (2011)	
9	Access to Administrative Units   Agricultural, Manufacturing and Industrial Commodities   Demographic Indicators   Education   Health & Manpower   Drinking Water Supply   Sanitation   Entertainment and Recreations Infrastructure   Power   Food Allocation Distribution and Marketing of Agriculture Commodities Infrastructure   Transport and Road Infrastructure   Communication   Banking and Financial Services   Land Use   Irrigation Source	216-230
10	Abbreviation & Sources	231-233
11	Disclaimer	234

#### **Location & Political Map**





#### **Administrative Setup**

#### List of Village Panchayat & Intermediate Panchayat (Block) Name - 2011

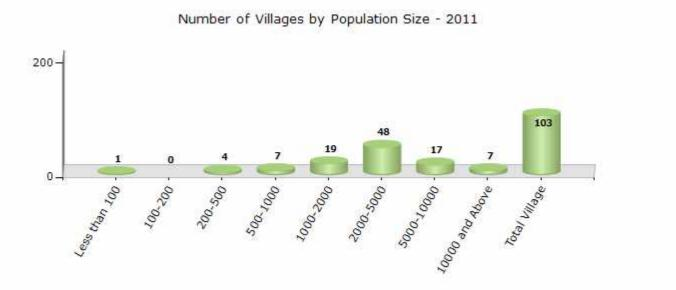
Village Name	Village Panchayat Name	Intermediate Panchayat Name
Adhwari	Adhwari	Benipatti
Akaha	Akaha	Madhwapur
Andauli	Andauli	Madhwapur
Arazi Uchaith	Arazi Uchaith	Benipatti
Aura	Aura	Madhwapur
Awari	Awari	Madhwapur
Awari Inamak	Awari Inamak	Madhwapur
Baingra	Baingra	Madhwapur
Baingra	Baingra	Harlakhi
Bairwa	Bairwa	Madhwapur
Balwa	Balwa	Madhwapur
Balwaha	Balwaha	Harlakhi
Barantpur	Barantpur	Benipatti
Basuki Bihari	Basuki Bihari	Madhwapur
Baswaria	Baswaria	Madhwapur
Baurhar	Baurhar	Harlakhi
Beta Parsa	Beta Parsa	Harlakhi
Betauna	Betauna	Benipatti
Birta	Birta	Harlakhi
Bisaul	Bisaul	Harlakhi
Bishunpur	Bishunpur	Madhwapur
Bituhar	Bituhar	Harlakhi
Depura	Depura	Benipatti
Deuri	Deuri	Benipatti
Dhanauja	Dhanauja	Benipatti
Dumra	Dumra	Madhwapur
Durgapatti	Durgapatti	Madhwapur
Ekari	Ekari	Madhwapur
Gangaur	Gangaur	Harlakhi



#### **Demographics**

#### Number of Villages by Population Size - 2011

Less than 100	100- 200	200- 500	500- 1000	1000- 2000	2000- 5000	5000- 10000	10000 and Above	Total Village
1	0	4	7	19	48	17	7	103



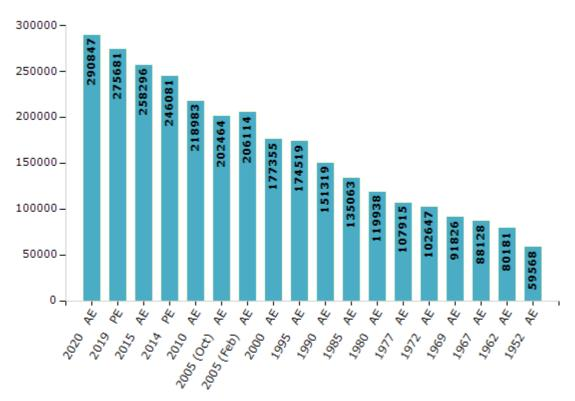


#### **Electoral Features**

#### **Electors by Male & Female**

Year	Male	Female	Others	Total	Year	Male	Female	Others	Tot
2020 AE	152505	138322	20	290847	1995 AE	88456	86063	-	1745
2019 PE	144680	130994	7	275681	1990 AE	72694	78625	-	1513
2015 AE	135504	122784	8	258296	1985 AE	69788	65275	-	1350
2014 PE	131546	114535	0	246081	1980 AE	60845	59093	-	1199
2010 AE	117183	101800	0	218983	1977 AE	54280	53635	-	1079
2009 PE	-	-	-	-	1972 AE	50860	51787	-	1026
2005 (Oct) AE	108504	93960	-	202464	1969 AE	45876	45950	-	918
2005 (Feb) AE	110923	95191	-	206114	1967 AE	-	-	-	881
2004 PE	-	-	-	-	1962 AE	-	-	-	8018
2000 AE	93365	83990	-	177355	1957 AE	-	-	-	
1999 PE	-	-	-	-	1952 AE	-	-	-	5956

Number of Electors



#### Note : AE : Assembly Election, PE : Assembly Segment of Parliamentary Election



#### **Historical Summary Election Results**

#### **Summary Result of Assembly Election - 2015**

Candidate Name	Party	Votes	Votes %
Basant Kumar	BLSP	40468	27.93
Mohammad Shabbir	INC	36576	25.25
Ram Naresh Pandey	СРІ	22709	15.68
Ramashish Yadav	IND	21670	14.96
Madan Chandra Jha	IND	5085	3.51
Vishweshwar Chaupal	IND	3054	2.11
Hiralal Sah	BSP	2109	1.46
Rajnish Ram	SHS	1608	1.11
Purushottam Jha	IND	1512	1.04
Shaligram Yadav	SP	1474	1.02
Bhagirath Jha	SKLP	1210	0.84
Asha Devi	IND	944	0.65
Chhedi Mandal	IND	923	0.64
Sanjay Paswan	GJDS	763	0.53
Vijay Gandhi	AVIRP	704	0.49
Priya Ranjan	AMiP	668	0.46
Bechu Mishra	BaJaP	579	0.4
	NOTA	2810	1.94



#### **Polling Station Level Election Results**

#### Number and Name of Polling Stations (PS) (2020)

Number of Polling Stations	Name of Polling Stations
1	Madhya Vidhyalaya, Madhwapur, Uttar Bhag
1A	Madhya Vidhyalaya, Madhwapur, Uttar Bhag
2	Madhya Vidhyalaya, Madhwapur, Madhya Bhag
2A	Madhya Vidhyalaya, Madhwapur, Madhya Bhag
3	Madhya Vidhyalaya, Madhawapur, Purab Bhag
ЗА	Madhya Vidhyalaya, Madhawapur, Purab Bhag
4	Kanya Madhya Vidhyalaya, Madhawapur
4A	Kanya Madhya Vidhyalaya, Madhawapur
5	Kanya Prathmik Vidhyalaya, Ramapur Daya Bhag
6	Kanya Prathmik Vidhyalaya, Ramapur Baya Bhag
7	Madhya Vidhyalaya, Ramapur Purab Bhag
7A	Madhya Vidhyalaya, Ramapur Purab Bhag
8	Madhya Vidhyalaya, Basuki Bihari, Uttar Bhag
9	Utkramit Uchch Vidhyalaya, Basuki Bihari, Madhya Bhag
10	Utkramit Uchch Vidhyalaya, Basuki Bihari, Dakshin Bhag
10A	Utkramit Uchch Vidhyalaya, Basuki Bihari, Dakshin Bhag
11	Panchayat Bhavan, Bihari, Uttari Bhag
11A	Panchayat Bhavan, Bihari, Uttari Bhag
12	Panchayat Bhavan, Bihari, Purab Bhag
12A	Panchayat Bhavan, Bihari, Purab Bhag
13	Panchayat Bhavan, Bihari, Madhya Bhag

Number of Polling Stations	Name of Polling Stations
14	Utkramit Madhya Vidhyalaya, Ramanagar, Kazra
15	Prathmik Vidhyalaya, Babhanipatti Daya Bhag
16	Prathmik Vidhyalaya, Babhanipatti, Baya Bhag
17	Utakramit Madhya Vidhyalaya Brahamapuri
18	Madhya Vidhyalaya, Basuki Bihari, Purab Bhag
19	Madhya Vidhyalaya, Basuki Bihari, Pashchim Bhag
19A	Madhya Vidhyalaya, Basuki Bihari, Pashchim Bhag
20	Utakramit Madhya Vidhyalaya Durgapatti, Purab Bhag
20A	Utakramit Madhya Vidhyalaya Durgapatti, Purab Bhag
21	Buniyadi Vidhyalaya, Raima, Baya Bhag
21A	Buniyadi Vidhyalaya, Raima, Baya Bhag
22	Buniyadi Vidhyalaya Raima, Uttar Daya Bhag
22A	Buniyadi Vidhyalaya Raima, Uttar Daya Bhag
23	Buniyadi Vidhyalaya, Raima, Paschimi Daya Bhag
23A	Buniyadi Vidhyalaya, Raima, Paschimi Daya Bhag
24	Prathmik Vidhyalaya, Mukhiyapatti, Mushahari Tol Baya Bhag
24A	Prathmik Vidhyalaya, Mukhiyapatti, Mushahari Tol Baya Bhag
25	Panchayat Bhavan, Mukhiyapatti Baya Bhag
25A	Panchayat Bhavan, Mukhiyapatti Baya Bhag
26	Madhya Vidhyalaya, Mukhiyapatti, Baya Bhag
27	Madhya Vidhyalaya Mukhiyapatti, Daya Bhag



#### **Polling Station Level Election Results**

#### Polling Station-wise Votes Secured by Overall Top Five Parties in Harlakhi Assembly in Assembly Election (AE) under Madhubani Parliamentary Constituency in Bihar (2020)

Number of Polling Station	Winner - Sudhanshu Shekhar (JD(U))	Runner-up - Ram Naresh Pandey (CPI)	3rd - Md. Shabbir (IND)	4th - Santosh Kumar Singh (RLSP)	5th - Vikash Kumar Mishra (LJP)	ΝΟΤΑ	Other	Total Votes Secured
23A	138	52	69	9	9	5	58	340
24	58	288	47	16	4	2	30	445
24A	200	75	65	45	19	3	50	457
25	38	58	86	6	38	2	181	409
25A	109	63	109	23	30	2	56	392
26	228	21	86	24	9	3	166	537
27	155	64	74	21	10	2	134	460
28	177	98	59	24	12	5	52	427
28A	196	70	115	32	5	5	85	508
29	86	81	116	13	12	1	25	334
29A	150	56	51	10	6	5	37	315
30	112	155	9	2	3	1	25	307
30A	126	42	31	12	29	4	78	322
31	14	66	107	6	5	0	32	230
31A	97	108	37	9	3	4	30	288
32	27	215	50	9	26	6	43	376
32A	63	130	47	7	38	1	40	326
33	86	148	44	14	58	3	47	400
33A	25	201	105	15	9	1	24	380
34	47	91	124	13	9	7	56	347
34A	68	102	144	18	4	2	30	368
35	216	26	11	36	4	4	59	356
35A	78	193	76	23	19	3	72	464
36	138	36	163	26	0	4	47	414
36A	104	24	143	16	26	0	32	345
37	100	212	216	26	8	1	98	661
38	241	142	157	20	4	1	37	602
39	145	49	160	31	4	4	95	488
39A	160	41	160	27	9	1	63	461
40	71	5	287	23	6	4	35	431
40A	273	42	116	38	4	5	59	537
41	147	199	58	17	5	0	67	493
42	118	219	38	15	15	3	38	446
43	270	181	85	25	5	2	99	667
44	210	318	34	12	3	4	68	649





#### **Polling Station Level Election Results**

#### Winner, Runner-up and 3rd Party Position & Winning Margin According to Polling Stations in Harlakhi Assembly in Assembly Election (AE) under Madhubani Parliamentary Constituency in Bihar (2020)

Polling Station Number	Winner Party	Winner Votes (%)	Runner- up Party	Runner- up Votes (%)	Winning Margin Votes (%)	Third Party	Third Party Votes (%)	Other Votes (%)
45	JD(U)	193 (39.71)	CPI	186 (38.27)	7 (1.44)	IND (MS)	40 (8.23)	67 (13.79)
46	JD(U)	219 (48.99)	CPI	76 (17)	143 (31.99)	IND (MS)	69 (15.44)	83 (18.57)
47	CPI	268 (53.07)	JD(U)	79 (15.64)	189 (37.43)	IND (MS)	52 (10.3)	106 (20.99)
48	JD(U)	143 (34.29)	IND (MS)	106 (25.42)	37 (8.87)	LJP	47 (11.27)	121 (29.02)
48A	JD(U)	136 (37.78)	CPI	117 (32.5)	19 (5.28)	LJP	39 (10.83)	68 (18.89)
49	IND (MS)	184 (57.32)	JD(U)	76 (23.68)	108 (33.64)	CPI	17 (5.3)	44 (13.71)
49A	IND (MS)	195 (63.31)	JD(U)	44 (14.29)	151 (49.02)	RLSP	20 (6.49)	49 (15.91)
50	IND (MS)	374 (75.86)	CPI	29 (5.88)	345 (69.98)	JD(U)	15 (3.04)	75 (15.21)
51	JD(U)	291 (52.43)	CPI	85 (15.32)	206 (37.11)	IND (MS)	83 (14.95)	96 (17.3)
52	JD(U)	276 (48.42)	CPI	185 (32.46)	91 (15.96)	IND (MS)	26 (4.56)	83 (14.56)
53	CPI	147 (39.62)	IND (MS)	72 (19.41)	75 (20.21)	JD(U)	57 (15.36)	95 (25.61)
53A	JD(U)	144 (38.4)	CPI	87 (23.2)	57 (15.2)	IND (MS)	53 (14.13)	91 (24.27)
54	CPI	252 (46.24)	JD(U)	132 (24.22)	120 (22.02)	JAPL	55 (10.09)	106 (19.45)
55	CPI	344 (54.86)	IND (MS)	63 (10.05)	281 (44.81)	JAPL	61 (9.73)	159 (25.36)
56	JD(U)	206 (44.78)	LJP	102 (22.17)	104 (22.61)	CPI	55 (11.96)	97 (21.09)
57	JD(U)	221 (49.11)	CPI	103 (22.89)	118 (26.22)	LJP	45 (10)	81 (18)
58	CPI	105 (38.46)	IND (MS)	71 (26.01)	34 (12.45)	JD(U)	53 (19.41)	44 (16.12)
58A	JD(U)	133 (48.19)	CPI	45 (16.3)	88 (31.89)	IND (MS)	41 (14.86)	57 (20.65)
59	JD(U)	221 (68.85)	IND (MS)	22 (6.85)	199 (62)	CPI	18 (5.61)	60 (18.69)
59A	JD(U)	152 (55.88)	CPI	34 (12.5)	118 (43.38)	IND (MS)	19 (6.99)	67 (24.63)
60	JD(U)	185 (64.01)	IND (MS)	39 (13.49)	146 (50.52)	CPI	12 (4.15)	53 (18.34)
60A	JD(U)	212 (67.95)	IND (MS)	53 (16.99)	159 (50.96)	RLSP	9 (2.88)	38 (12.18)
61	JD(U)	170 (52.63)	IND (MS)	72 (22.29)	98 (30.34)	RLSP	22 (6.81)	59 (18.27)
61A	JD(U)	126 (40.38)	IND (MS)	106 (33.97)	20 (6.41)	CPI	17 (5.45)	63 (20.19)
62	JD(U)	221 (62.08)	IND (MS)	28 (7.87)	193 (54.21)	CPI	22 (6.18)	85 (23.88)
62A	JD(U)	224 (67.07)	LJP	29 (8.68)	195 (58.39)	CPI	28 (8.38)	53 (15.87)
63	IND (SKY)	117 (34.93)	CPI	86 (25.67)	31 (9.26)	IND (MS)	46 (13.73)	86 (25.67)
63A	IND (SKY)	91 (26.69)	JD(U)	90 (26.39)	1 (0.3)	CPI	88 (25.81)	72 (21.11)
64	JD(U)	158 (34.57)	IND (SKY)	89 (19.47)	69 (15.1)	IND (MS)	87 (19.04)	123 (26.91)
65	IND (MS)	136 (31.34)	IND (SKY)	120 (27.65)	16 (3.69)	CPI	75 (17.28)	103 (23.73)
66	JD(U)	136 (48.92)	IND (MS)	59 (21.22)	77 (27.7)	CPI	22 (7.91)	61 (21.94)
66A	IND (MS)	123 (38.32)	JD(U)	81 (25.23)	42 (13.09)	RLSP	24 (7.48)	93 (28.97)
67	IND (MS)	189 (48.59)	JD(U)	59 (15.17)	130 (33.42)	CPI	53 (13.62)	88 (22.62)
67A	JD(U)	138 (36.9)	LJP	53 (14.17)	85 (22.73)	IND (MS)	52 (13.9)	131 (35.03)
68	IND (MS)	83 (28.42)	JD(U)	82 (28.08)	1 (0.34)	CPI	56 (19.18)	71 (24.32)

#### **Socio-Economic Amenities - Rural**

#### **Access to Education Facilities**

	Number of Villages (% of Population)								
Particulars	Available	Available Not Available (Distance o			t Available f Nearest Facility)				
			Α	В	С				
Govt. Primary School	100 (100)	3 (0)	3 (0)	0 (0)	0 (0)				
Private Primary School	10 (17)	93 (83)	0 (0)	0 (0)	0 (0)				
Govt. Middle School	74 (87)	29 (13)	21 (10)	6 (3)	0 (0)				
Private Middle School	7 (8)	96 (92)	0 (0)	0 (0)	0 (0)				
Govt. Secondary School	15 (23)	88 (77)	26 (21)	31 (29)	30 (25)				
Private Secondary School	2 (6)	101 (94)	0 (0)	0 (0)	0 (0)				
Govt. Senior Secondary School	5 (6)	98 (94)	0 (0)	4 (3)	89 (81)				
Private Senior Secondary School	3 (7)	100 (93)	0 (0)	0 (0)	2 (3)				
Govt. Arts and Science Degree College	3 (2)	100 (98)	16 (13)	15 (13)	35 (37)				
Private Arts and Science Degree College	2 (3)	101 (97)	3 (3)	0 (0)	29 (29)				
Govt. Engineering College	0 (0)	103 (100)	0 (0)	0 (0)	0 (0)				
Private Engineering College	0 (0)	103 (100)	1 (1)	1 (0)	101 (99)				
Govt. Medicine College	0 (0)	103 (100)	0 (0)	2 (1)	100 (97)				
Private Medicine College	0 (0)	103 (100)	0 (0)	0 (0)	1 (2)				
Govt. Management Institute	0 (0)	103 (100)	2 (2)	0 (0)	50 (48)				
Private Management Institute	0 (0)	103 (100)	0 (0)	2 (1)	49 (49)				
Govt. Polytechnic	0 (0)	103 (100)	2 (1)	2 (1)	98 (96)				
Private Polytechnic	0 (0)	103 (100)	0 (0)	0 (0)	1 (2)				
Govt. Vocational Training School/ITI	0 (0)	103 (100)	1 (1)	0 (0)	101 (97)				
Private Vocational Training School/ITI	1 (3)	102 (97)	0 (0)	0 (0)	0 (0)				
Govt. Non Formal Training Centre	0 (0)	103 (100)	1 (1)	0 (0)	100 (96)				
Private Non Formal Training Centre	2 (3)	101 (97)	0 (0)	0 (0)	0 (0)				
Govt. School For Disabled	0 (0)	103 (100)	1 (1)	0 (0)	100 (96)				
Private School For Disabled	2 (3)	101 (97)	0 (0)	0 (0)	0 (0)				
Government Others	0 (0)	103 (100)	1 (1)	0 (0)	34 (32)				
Private Others	0 (0)	103 (100)	0 (0)	0 (0)	0 (0)				

Note : Distance A : Less than 5 km; B : Between 5-10 km; C : 10+ km.; Source : Data Analysis is based on 2011 Census.



#### DISCLAIMER

The Terms of Use and Disclaimer of Datanet India Private Limited (hereinafter referred to as "Datanet") for use of this analysis report of **Harlakhi Assembly Constituency (Harlakhi Vidhan Sabha)** :-

- 1. **Assembly Factbook**<sup>™</sup> is a Registered Trade Mark owned by Datanet.
- 2. All the maps are sketched and graphical representation only and have not been drawn to the scale and also not to represent the actual geographical area or boundary of the unit.
- 3. The data for the aforesaid analysis is based on authentic sources and has been culled from the various publications of Census, CSO and NSSO for district and block level data, various central and state government departments, Central & State Elections Commissions and the concerned Returning Officers' releases, Electoral Rolls, Election results and allied publications, internal assessment, surveys, estimates and analysis. Therefore, certain adjustment of data at micro level may have been done to arrive closer to the macro data.
- 4. Data have been provided on an "As Is" and "As AVAILABLE" basis
- 5. The colours shown in the maps or diagram and charts of a particular party, alliance or AC are indicative and do not represent them.
- 6. This publication which includes maps, sheets, graphs and data would be the property under copyright of Datanet only. The user may use these for its internal study, analysis and research purposes. It's public display, re-selling or any commercial uses by the user are not allowed.
- 7. Datanet has taken due care and caution in compilation and processing of data and allied information, but does not guarantee the accuracy, adequacy or completeness of any information/analysis and will be not responsible for any errors or omissions or for the results obtained from the use of such information/analysis.
- 8. All the contents for the publication have been culled from various authentic sources and Datanet reasonably believes such sources to be reliable, but does not make any representations, express or implied as to the accuracy or fitness of use of such information. The information or contents of the information/analysis do not constitute advice and should not be relied upon in making (or refraining from making) any decision. Any reliance placed upon the information provided by Datanet is the sole responsibility and strictly at the user's risk.
- 9. In no event will Datanet be liable for any damages (including, without limitation, damages for loss of business projects, or loss of profits) arising in contract, tort or otherwise from the use of or inability to use any of its contents, or from any action taken (or refrained from being taken) as a result of using the analysis or any of its contents. Datanet its directors, owners, editors, officials, employees, distributor and agents or any associate will not be liable for any errors in the information contained or any consequences arising from the use of the contents of the provided information/analysis.
- 10. If any provision of these terms and conditions is held invalid or illegal or unenforceable for any reason by any court of competent jurisdiction, such provision shall be severed and the remainder of provisions of the terms and conditions shall continue in full force and effect as if the Term of Use had been executed with the invalid, illegal or unenforceable provision eliminated.
- 11. If there are any discrepancies in the information provided, please bring it to attention of Datanet for suitable rectification measures.

### **Buy Online This Complete Book At**

### **Datanet India eBooks Store**

#### www.indiastatpublications.com

or go directly at

http://www.indiastatpublications.com/ Assembly\_factbook/Bihar/Madhubani/ Harlakhi

## () indiastatelections

