

Uttar Pradesh **Assembly Factbook**[™] Gorakhpur Urban Assembly Constituency

Key Electoral Data of Gorakhpur Urban Assembly Constituency (Vidhan Sabha)

(i) indiastat publications

Uttar Pradesh **Assembly Factbook**[™] Gorakhpur Urban Assembly Constituency



Gorakhpur Urban Vidhan Sabha

Editor & Director

Dr. R.K. Thukral

Research Editor

Dr. Shafeeq Rahman

Compiled, Researched and Published by

Datanet India Pvt. Ltd.

D-100, 1st Floor, Okhla Industrial Area, Phase-I, New Delhi- 110020. Ph.: 91-11- 43580781-84 Email : support@indiastatpublications.com Website : www.indiastatelections.com

Online Book Store :

www.indiastatpublications.com

Report No. : AFB/UP-322-0125

ISBN: 978-93-5802-613-9

First Edition : January, 2018

Eighth Updated Edition : January, 2025

Price : Rs.11500/-

US\$ 310

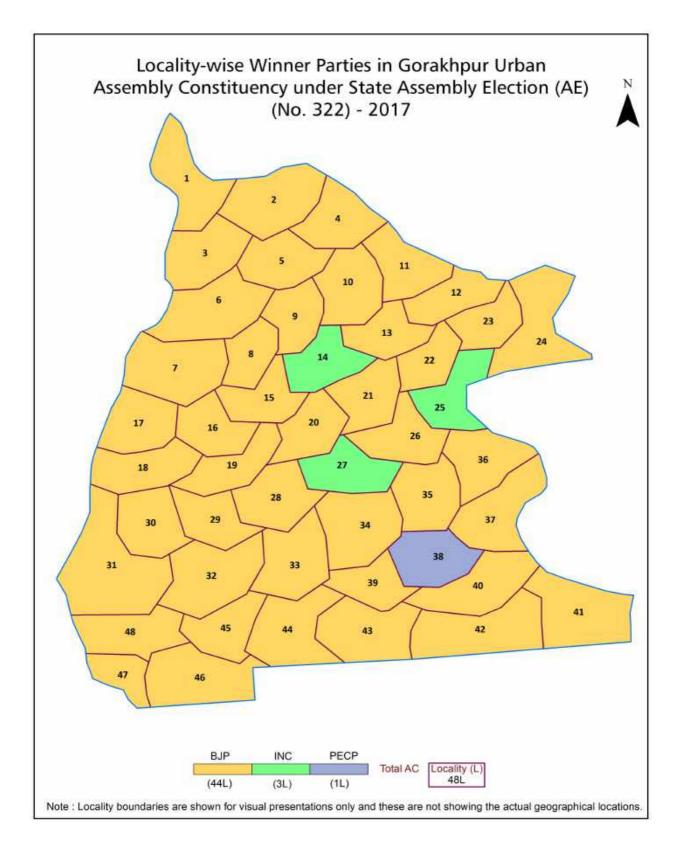
© Datanet India Pvt. Ltd.

All rights reserved. No part of this book may be reproduced, stored in a retrieval system or transmitted in any form or by any means, mechanical photocopying, photographing, scanning, recording or otherwise without the prior written permission of the publisher. Please refer to Disclaimer at page no. 334 for the use of this publication.

Printed in India

No.	Particulars	Page No.				
	Introduction	1-2				
1	Assembly Constituency - (Vidhan Sabha) at a Glance Features of Assembly as per Delimitation Commission of India (2008)					
	Location and Political Maps					
2	Location Map Boundaries of Assembly Constituency - (Vidhan Sabha) in District Boundaries of Assembly Constituency under Parliamentary Constituency - (Lok Sabha) Locality Winner Parties-2024, 2022, 2019, 2017, 2014, 2012 and 2009					
_	Administrative Setup (2011)					
3	District Sub-district Towns Villages Inhabited Villages Uninhabited Villages Village Panchayat Intermediate Panchayat	12				
	Demographics (2011)	4.5				
4	Population Households Rural/Urban Population Sex Ratio (Total & 0-6 Years) Religious Population Social Population Literacy Rate	13				
	Electoral Features					
5	mportant Dates of Last Elections Held Electors by Gender Service Electors Voters Voters Turnout Polling Stations & Average Number of Electors per Polling Station Electors by Age Group Present Elected Representatives					
	Historical Summary Election Results					
6	Vote Share of Major Parties Winning Margin (Number & Percentage) Polarity of Parties Summary Result of Assembly Segment of Parliamentary Election 2024, 2019, 2014, 2009, 2004 and 1999 Summary Result of Assembly Elections 2022, 2017, 2012, 2007, 2002, 1996, 1993, 1991, 1989, 1985, 1980, 1977, 1974, 1969, 1967, 1962, 1957 and 1952	20-50				
	Polling Station Level Election Results					
7	Name and Number of Polling Station 2024, 2022, 2019, 2017, 2014, 2012 and 2009 Polling Station-wise Electors, Voters & Voters Turnout 2024, 2022, 2019, 2017, 2014, 2012 and 2009 Polling Station wise Elections Results 2024, 2022, 2019, 2017, 2014, 2012 and 2009	51-324				
8	Panchayat and Local Bodies Election Results	325-327				
5	Urban Local Bodies Result 2012	515 517				
9	Share of Assembly Constituency	328				
	Share of Assembly Constituency - (Vidhan Sabha) in State, District and Parliamentary Constituency - (Lok Sabha)	520				
10	Abbreviation & Sources	330-333				
11	Disclaimer	334				

Location & Political Map

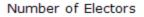


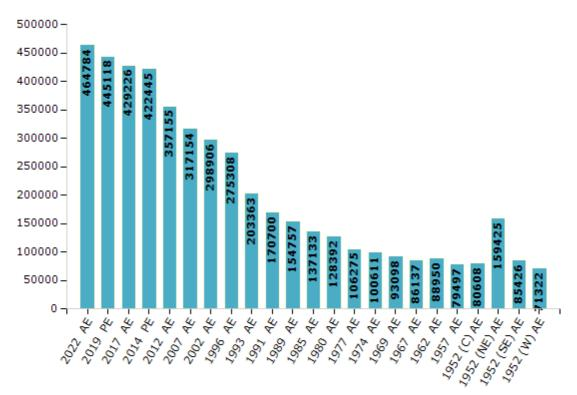


Electoral Features

Electors by Male & Female

Year	Male	Female	Others	Total	Year	Male	Female	Others	
2022 AE	248663	216041	80	464784	1989 AE	86905	67852	-	
2019 PE	242144	202888	86	445118	1985 AE	75353	61780	-	
2017 AE	235184	193983	59	429226	1980 AE	70597	57795	-	
2014 PE	232195	190192	58	422445	1977 AE	58624	47651	-	
2012 AE	199986	157134	35	357155	1974 AE	53173	47438	-	
2009 PE	-	-	-	-	1969 AE	48719	44379	-	
2007 AE	174547	142607	-	317154	1967 AE	-	-	-	
2004 PE	-	-	-	-	1962 AE	-	-	-	
2002 AE	167458	131448	-	298906	1957 AE	-	-	-	
1999 PE	-	-	-	-	1952 (C) AE	-	-	-	
1996 AE	155814	119494	-	275308	1952 (NE) AE	-	-	-	
1993 AE	111469	91894	-	203363	1952 (SE) AE	-	-	-	
1991 AE	97050	73650	-	170700	1952 (W) AE	-	-	-	





Note : AE : Assembly Election, PE : Assembly Segment of Parliamentary Election

indiastatelections

Historical Summary Election Results

Summary Result of Assembly Election - 2017

Candidate Name	Party	Votes	Votes %
Dr. Radha Mohan Das Agrawal	BJP	122221	55.85
Rana Rahul Singh	INC	61491	28.1
Janardan Choudhari	BSP	24297	11.1
Arun Kumar Shrivastava	PECP	2252	1.03
Vinod Kumar Rai	RLD	946	0.43
Prabal Pratap Shahi	IND	851	0.39
Anil	IND	705	0.32
Mohan Das Agrawal	IND	620	0.28
Satya Prakash	IND	606	0.28
Vindu Devi	IND	469	0.21
Shailesh Kumar	IND	393	0.18
Nanda Singh	SATKP	385	0.18
Mohit Jaysawal	IND	343	0.16
Ajay Pandey	SABHP	334	0.15
Vinod Kumar Bhartiya	BMUP	305	0.14
Mina Tripathi	BSCP	291	0.13
Arun Kumar	IND	280	0.13
Amrendra	GGP	269	0.12
Kishan Chand	IND	232	0.11
Ram Davan Maurya	JANADIP	205	0.09
Shatrughan Kumar	IND	182	0.08
Seshnath Pandey	RAJAP	172	0.08
Vinay Kumar Pandey	IND	143	0.07
	NOTA	839	0.38





Polling Station Level Election Results

Number and Name of Polling Stations (PS) (2022)

Number of Polling Stations	Name of Polling Stations
1	Lal Bahadur Shastri Pu.Ma.Vid.Mohripur Room.No.1
2	Lal Bahadur Shastri Pu.Ma.Vid.Mohripur Room.No.2
3	P.Vid.Moharipur.Gorakhpur
4	P.Vid.Moharipur.Gorakhpur
5	P.Vid.Moharipur.Gorakhpur
6	Lalbahadur Shastri Pu.Ma.Vid.Mohripur Room.No.3
7	Lalbahadur Shastri Pu.Ma.Vid.Mohripur Room.No.4
8	Lalbahadur Shastri Pu.Ma.Vid.Mohripur Room.No.5
9	Madhan Mohan Malviya I.Coll.Bhagwanpur Room.No.1
10	Madan Mohan Malviya I.Coll.Bhagwanpur Room.No.2
11	Madan Mohan Malviya I.Coll.Bhagwanpur Room.No.3
12	Madan Mohan Malviya I.Coll.Bhagwanpur Room.No.5
13	Madan Mohan Malviya I.Coll.Bhagwanpur Room.No.5
14	Madan Mohan Malviya I.Coll.Bhagwanpur Room.No.6
15	Madan Mohan Malviya I.Coll.Bhagwanpur Room.No.7
16	P.VidJan.Nakha.No.02 Room.No.1.Poorab
17	P.VidJan.Nakha.No.02 Room.No.2.Paschim
18	P.VidJan.Nakha.No.02 Room.No.2.Paschim
19	P.VidJan.Nakha.No.03 Room.No.4.Paschim
20	P.VidJan.Nakha.No.02 Room.No.5.Paschim
21	P.Vid.Bargadwa Room.No.1

Number of Polling Stations	Name of Polling Stations
22	P.Vid.Bargadwa Room.No.2
23	S.K.D.Education Academy Bargadwa Gorakhpur
24	Kendriya.Vid.Fertilizer.Room.No.1
25	Kendriya.Vid.Fertilizer.Room.No.2
26	P.Vid.Manbela.Room.No.01
27	P.Vid.Manbela.Room.No.02
28	P.Vid.Manbela.Room.No.03
29	P.Vid.Manbela.Room.No.4
30	P.Vid.Manbela.Room.No.5
31	Sarswati Sishu Mandir Hayer Secondry School Rail Vihar Rapti Nagar
32	Janta .I.Coll.Chargavaon Room.No.02
33	Janta .I.Coll.Chargavaon Room.No.03
34	Sarswati Sishu Mandir Hayer Secondry School Rail Vihar Rapti Nagar
35	Janta .I.Coll.Chargavaon.Room.No.4
36	Janta .I.Coll.Chargavaon.Room.No.4
37	Janta .I.Coll.Chargavaon.Room.No.5
38	Janta .I.Coll.Chargavaon.Room.No.6
39	Janta .I.Coll.Chargavaon.Room.No.6
40	Sarswati Sishu Mandir Hayer Secondry School Rail Vihar Rapti Nagar
41	Sarswati Sishu Mandir Hayer Secondry School Rail Vihar Rapti Nagar Room No 4
42	Sarswati Sishu Mandir Hayer Secondry School Rail Vihar Rapti Nagar Room No 4

Contd....





Polling Station Level Election Results

Polling Station-wise Votes Secured by Overall Top Five Parties in Gorakhpur Urban Assembly in Assembly Election (AE) under Gorakhpur Parliamentary Constituency in Uttar Pradesh (2022)

		Runner-up						
Number of Polling Station	Winner - Adityanath (BJP)	- Subhawati Upendra Dutt Shukla (SP)	3rd - Khwaja Shamsuddin (BSP)	4th - Chandra Shekhar (ASPKR)	5th - Dr. Chetna Pandey (INC)	ΝΟΤΑ	Other	Total Votes Secured
36	336	79	22	13	10	2	1	463
37	453	99	12	10	14	3	5	596
38	474	104	8	16	9	0	6	617
39	400	101	6	9	4	2	6	528
40	430	175	37	31	10	4	5	692
41	427	125	37	31	7	3	6	636
42	327	73	5	9	6	3	1	424
43	440	47	41	62	1	2	11	604
44	348	39	4	12	6	2	4	415
45 46	625 355	126	35 29	14 22	7	2	8	817 528
46 47	224	114 115	68	74	3	2	3 13	528 497
47	85	478	38	64	1	2	13	681
49	56	484	11	24	2	3	7	587
49 50	421	179	13	9	5	3	, 5	635
51	93	104	5	13	0	0	2	217
52	306	135	16	14	1	3	3	478
53	362	66	27	120	1	2	12	590
54	390	122	82	19	- 7	9	13	642
55	599	188	52	20	5	5	9	878
56	348	133	14	16	4	6	5	526
57	329	252	8	10	8	4	12	623
58	515	121	7	10	8	3	10	674
59	583	81	12	9	5	10	9	709
60	547	59	8	22	2	3	14	655
61	511	80	16	13	5	3	9	637
62	503	68	21	10	6	2	8	618
63	502	69	10	8	10	2	5	606
64	496	65	25	37	2	2	8	635
65	486	79	13	10	9	2	0	599
66	416	127	57	46	8	0	8	662
67	360	108	61	31	13	2	10	585
68	418	135	35	10	5	4	5	612
69	496	60	29	23	5	5	4	622
70	498	63	46	53	7	1	8	676

Contd....





Polling Station Level Election Results

Winner, Runner-up and 3rd Party Position & Winning Margin According to Polling Stations in Gorakhpur Urban Assembly in Assembly Election (AE) under Gorakhpur Parliamentary Constituency in Uttar Pradesh (2022)

Polling Station Number	Winner Party	Winner Votes (%)	Runner- up Party	Runner- up Votes (%)	Winning Margin Votes (%)	Third Party	Third Party Votes (%)	Other Votes (%)
71	BJP	443 (66.62)	SP	160 (24.06)	283 (42.56)	BSP	23 (3.46)	39 (5.86)
72	BJP	349 (54.87)	SP	204 (32.08)	145 (22.79)	BSP	38 (5.97)	45 (7.08)
73	BJP	403 (67.5)	SP	139 (23.28)	264 (44.22)	ASPKR	23 (3.85)	32 (5.36)
74	BJP	362 (61.56)	SP	167 (28.4)	195 (33.16)	BSP	23 (3.91)	36 (6.12)
75	BJP	417 (70.92)	SP	134 (22.79)	283 (48.13)	BSP	14 (2.38)	23 (3.91)
76	BJP	463 (80.52)	SP	84 (14.61)	379 (65.91)	BSP	14 (2.43)	14 (2.43)
77	BJP	427 (66.2)	SP	176 (27.29)	251 (38.91)	ASPKR	16 (2.48)	26 (4.03)
78	BJP	287 (55.62)	SP	149 (28.88)	138 (26.74)	BSP	44 (8.53)	36 (6.98)
79	BJP	304 (48.25)	SP	211 (33.49)	93 (14.76)	BSP	64 (10.16)	51 (8.1)
80	BJP	304 (44.9)	SP	176 (26)	128 (18.9)	BSP	119 (17.58)	78 (11.52)
81	SP	298 (42.39)	BJP	241 (34.28)	57 (8.11)	BSP	84 (11.95)	80 (11.38)
82	BJP	237 (46.2)	SP	195 (38.01)	42 (8.19)	BSP	36 (7.02)	45 (8.77)
83	BJP	256 (45.71)	SP	199 (35.54)	57 (10.17)	BSP	63 (11.25)	42 (7.5)
84	BJP	411 (68.05)	SP	135 (22.35)	276 (45.7)	BSP	34 (5.63)	24 (3.97)
85	BJP	424 (64.15)	SP	141 (21.33)	283 (42.82)	BSP	50 (7.56)	46 (6.96)
86	BJP	449 (67.12)	SP	170 (25.41)	279 (41.71)	BSP	24 (3.59)	26 (3.89)
87	BJP	443 (61.36)	SP	156 (21.61)	287 (39.75)	ASPKR	57 (7.89)	66 (9.14)
88	BJP	468 (70.91)	SP	136 (20.61)	332 (50.3)	BSP	19 (2.88)	37 (5.61)
89	BJP	306 (65.38)	SP	133 (28.42)	173 (36.96)	BSP	10 (2.14)	19 (4.06)
90	BJP	447 (75.13)	SP	98 (16.47)	349 (58.66)	BSP	20 (3.36)	30 (5.04)
91	BJP	350 (57.28)	SP	218 (35.68)	132 (21.6)	BSP	23 (3.76)	20 (3.27)
92	BJP	452 (68.28)	SP	151 (22.81)	301 (45.47)	BSP	24 (3.63)	35 (5.29)
93	BJP	382 (59.59)	SP	220 (34.32)	162 (25.27)	ASPKR	15 (2.34)	24 (3.74)
94	BJP	452 (76.48)	SP	96 (16.24)	356 (60.24)	BSP	22 (3.72)	21 (3.55)
95	BJP	509 (84.83)	SP	70 (11.67)	439 (73.16)	BSP	5 (0.83)	16 (2.67)
96	BJP	418 (79.92)	SP	87 (16.63)	331 (63.29)	BSP	6 (1.15)	12 (2.29)
97	BJP	418 (67.2)	SP	175 (28.14)	243 (39.06)	BSP	7 (1.13)	22 (3.54)
98	BJP	330 (71.9)	SP	84 (18.3)	246 (53.6)	BSP	19 (4.14)	26 (5.66)
99	BJP	469 (81.14)	SP	85 (14.71)	384 (66.43)	BSP	7 (1.21)	17 (2.94)
100	BJP	366 (73.35)	SP	106 (21.24)	260 (52.11)	ASPKR	9 (1.8)	18 (3.61)
101	BJP	339 (75)	SP	85 (18.81)	254 (56.19)	BSP	14 (3.1)	14 (3.1)
102	BJP	325 (79.08)	SP	60 (14.6)	265 (64.48)	ASPKR	10 (2.43)	16 (3.89)
103	BJP	297 (58.93)	SP	175 (34.72)	122 (24.21)	BSP	12 (2.38)	20 (3.97)
104	BJP	447 (78.42)	SP	66 (11.58)	381 (66.84)	BSP	24 (4.21)	33 (5.79)
105	BJP	418 (81.64)	SP	76 (14.84)	342 (66.8)	INC	8 (1.56)	10 (1.95)
-								Contd

DISCLAIMER

The Terms of Use and Disclaimer of Datanet India Private Limited (hereinafter referred to as "Datanet") for use of this analysis report of **Gorakhpur Urban Assembly Constituency (Gorakhpur Urban Vidhan Sabha)** :-

- 1. **Assembly Factbook**[™] is a Registered Trade Mark owned by Datanet.
- 2. All the maps are sketched and graphical representation only and have not been drawn to the scale and also not to represent the actual geographical area or boundary of the unit.
- 3. The data for the aforesaid analysis is based on authentic sources and has been culled from the various publications of Census, CSO and NSSO for district and block level data, various central and state government departments, Central & State Elections Commissions and the concerned Returning Officers' releases, Electoral Rolls, Election results and allied publications, internal assessment, surveys, estimates and analysis. Therefore, certain adjustment of data at micro level may have been done to arrive closer to the macro data.
- 4. Data have been provided on an "As Is" and "As AVAILABLE" basis
- 5. The colours shown in the maps or diagram and charts of a particular party, alliance or AC are indicative and do not represent them.
- 6. This publication which includes maps, sheets, graphs and data would be the property under copyright of Datanet only. The user may use these for its internal study, analysis and research purposes. It's public display, re-selling or any commercial uses by the user are not allowed.
- 7. Datanet has taken due care and caution in compilation and processing of data and allied information, but does not guarantee the accuracy, adequacy or completeness of any information/analysis and will be not responsible for any errors or omissions or for the results obtained from the use of such information/analysis.
- 8. All the contents for the publication have been culled from various authentic sources and Datanet reasonably believes such sources to be reliable, but does not make any representations, express or implied as to the accuracy or fitness of use of such information. The information or contents of the information/analysis do not constitute advice and should not be relied upon in making (or refraining from making) any decision. Any reliance placed upon the information provided by Datanet is the sole responsibility and strictly at the user's risk.
- 9. In no event will Datanet be liable for any damages (including, without limitation, damages for loss of business projects, or loss of profits) arising in contract, tort or otherwise from the use of or inability to use any of its contents, or from any action taken (or refrained from being taken) as a result of using the analysis or any of its contents. Datanet its directors, owners, editors, officials, employees, distributor and agents or any associate will not be liable for any errors in the information contained or any consequences arising from the use of the contents of the provided information/analysis.
- 10. If any provision of these terms and conditions is held invalid or illegal or unenforceable for any reason by any court of competent jurisdiction, such provision shall be severed and the remainder of provisions of the terms and conditions shall continue in full force and effect as if the Term of Use had been executed with the invalid, illegal or unenforceable provision eliminated.
- 11. If there are any discrepancies in the information provided, please bring it to attention of Datanet for suitable rectification measures.

Buy Online This Complete Book At

Datanet India eBooks Store

www.indiastatpublications.com

or go directly at

http://www.indiastatpublications.com/ Assembly_factbook/Uttar Pradesh/Gorakhpur/ Gorakhpur_Urban

indiastatelections

