

Uttar Pradesh

Assembly Factbook™

Muzaffar Nagar Assembly Constituency



Key Electoral Data of Muzaffar Nagar Assembly Constituency (Vidhan Sabha)



Uttar Pradesh Assembly Factbook™

Muzaffar Nagar Assembly Constituency



Muzaffar Nagar Vidhan Sabha

Editor & Director

Dr. R.K. Thukral

Research Editor

Dr. Shafeeq Rahman

Compiled, Researched and Published by

Datanet India Pvt. Ltd.

D-100, 1st Floor, Okhla Industrial Area, Phase-I, New Delhi- 110020.

Ph.: 91-11- 43580781-84

Email: support@indiastatpublications.com Website: www.indiastatelections.com

Online Book Store:

www.indiastatpublications.com

Report No. : AFB/UP-014-0125

ISBN: 978-93-5822-619-5

First Edition: January, 2018

Eighth Updated Edition: January, 2025

Price: Rs.11500/-

US\$ 310

© Datanet India Pvt. Ltd.

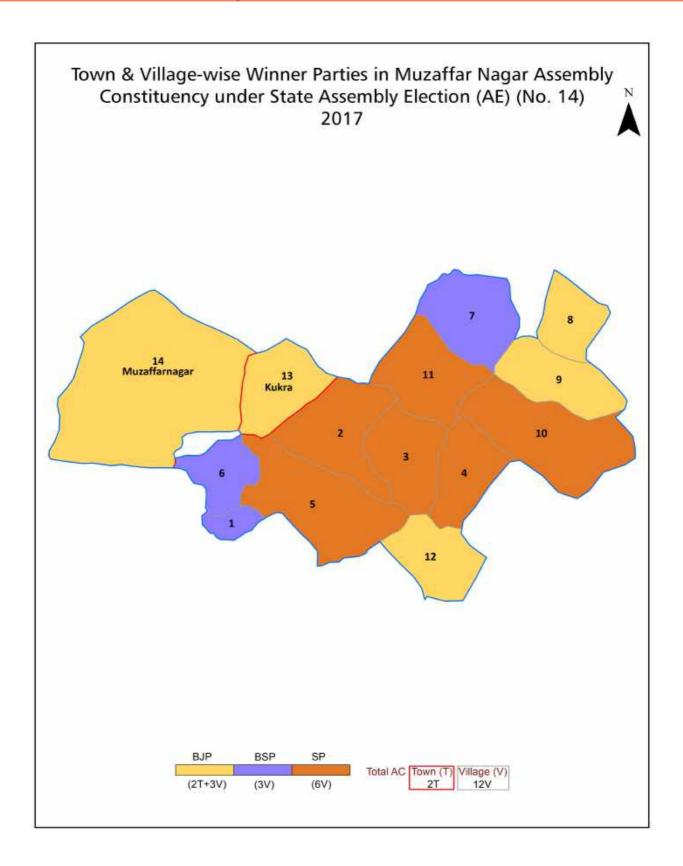
All rights reserved. No part of this book may be reproduced, stored in a retrieval system or transmitted in any form or by any means, mechanical photocopying, photographing, scanning, recording or otherwise without the prior written permission of the publisher. Please refer to Disclaimer at page no. 277 for the use of this publication.

Printed in India

Contents

No.	Particulars	Page No.				
1	Introduction Assembly Constituency - (Vidhan Sabha) at a Glance Features of Assembly as per Delimitation Commission of India (2008)	1-2				
	Location and Political Maps					
2	Location Map Boundaries of Assembly Constituency - (Vidhan Sabha) in District Boundaries of Assembly Constituency under Parliamentary Constituency - (Lok Sabha) Town & Village-wise Winner Parties-2024, 2022, 2019, 2017, 2014, 2012 and 2009	3-11				
	Administrative Setup (2011)					
3	District Sub-district Towns Villages Inhabited Villages Uninhabited Villages Village Panchayat Intermediate Panchayat	12-13				
	Demographics (2011)					
4	Population Households Rural/Urban Population Towns and Villages by Population Size Sex Ratio (Total & 0-6 Years) Religious Population Social Population Literacy Rate	14-15				
	Electoral Features					
5	Important Dates of Last Elections Held Electors by Gender Service Electors Voters Voters Turnout Polling Stations & Average Number of Electors per Polling Station Electors by Age Group Present Elected Representatives	16-21				
	Historical Summary Election Results					
6	Vote Share of Major Parties Winning Margin (Number & Percentage) Polarity of Parties Summary Result of Assembly Segment of Parliamentary Election 2024, 2019, 2014, 2009, 2004 and 1999 Summary Result of Assembly Elections 2022, 2017, 2012, 2007, 2002, 1996, 1993, 1991, 1989, 1985, 1980, 1977, 1974, 1969, 1967, 1962, 1957 and 1952					
	Polling Station Level Election Results					
7	Name and Number of Polling Station 2024, 2022, 2019, 2017, 2014, 2012 and 2009 Polling Station-wise Electors, Voters & Voters Turnout 2024, 2022, 2019, 2017, 2014, 2012 and 2009 Polling Station wise Elections Results 2024, 2022, 2019, 2017, 2014, 2012 and 2009	53-250				
8	Panchayat and Local Bodies Election Results	251-255				
	Panchayat Result 2015 Urban Local Bodies Result 2012	231 233				
9	Share of Assembly Constituency Share of Assembly Constituency - (Vidhan Sabha) in State, District and Parliamentary Constituency - (Lok Sabha)	256				
	Socio-Economic Amenities (2011)					
10	Access to Administrative Units Agricultural, Manufacturing and Industrial Commodities Demographic Indicators Education Health & Manpower					
11	Abbreviation & Sources	273-276				
12	Disclaimer	277				

Location & Political Map



Administrative Setup

List of Village Panchayat & Intermediate Panchayat (Block) Name - 2011

Village Name	Village Panchayat Name	Intermediate Panchayat Name
Bhandura	-	Muzaffarnagar
Bhikki	-	Muzaffarnagar
Bibipur	-	Muzaffarnagar
Bilaspur	Bilaspur 0189	Muzaffarnagar
Chandpur	-	Muzaffarnagar
Dhandhera	-	Muzaffarnagar
Jatmajhra	-	Muzaffarnagar
Makhyali	-	Muzaffarnagar
Sahaoli	-	Muzaffarnagar
Shernagar	-	Muzaffarnagar
Sikhreda	-	Muzaffarnagar
Tigri	-	Muzaffarnagar

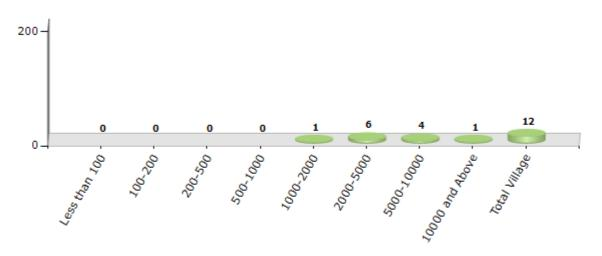


Demographics

Number of Villages by Population Size - 2011

Less than 100	100- 200	200- 500	500- 1000	1000- 2000	2000- 5000	5000- 10000	10000 and Above	Total Village
0	0	0	0	1	6	4	1	12

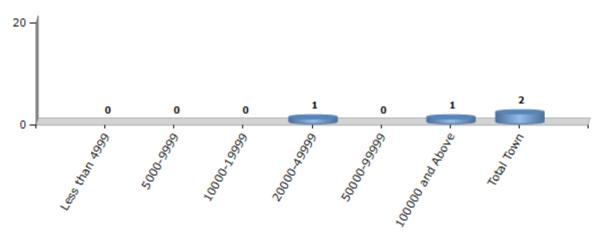
Number of Villages by Population Size - 2011



Number of Towns by Population Size - 2011

Less than	5000-9999	10000-	20000-	50000-	100000 and	Total
4999		19999	49999	99999	Above	Town
0	0	0	1	0	1	2

Number of Towns by Population Size - 2011



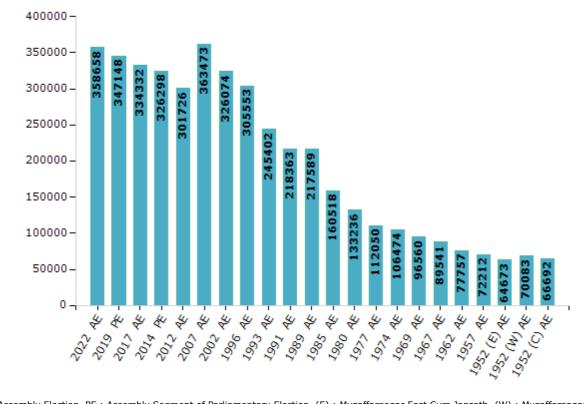
Electoral Features

Electors by Male & Female

Year	Male	Female	Others	Total
2022 AE	191325	167290	43	358658
2019 PE	186884	160237	27	347148
2017 AE	181616	152691	25	334332
2014 PE	178517	147752	29	326298
2012 AE	165013	136685	28	301726
2009 PE	-	-	-	-
2007 AE	195741	167732	-	363473
2004 PE	-	-	-	-
2002 AE	179999	146075	-	326074
1999 PE	-	-	-	-
1996 AE	168145	137408	-	305553
1993 AE	133484	111918	-	245402
1991 AE	130941	87422	-	218363

Year	Male	Female	Others	Total
1989 AE	130540	87049	-	217589
1985 AE	89022	71496	-	160518
1980 AE	72838	60398	-	133236
1977 AE	60981	51069	-	112050
1974 AE	56679	49795	-	106474
1969 AE	53146	43414	-	96560
1967 AE	-	-	-	89541
1962 AE	-	-	-	77757
1957 AE	-	-	-	72212
1952 (E) AE	-	-	-	64673
1952 (W) AE	-	-	-	70083
1952 (C) AE	-	-	-	66692

Number of Electors



Note: AE: Assembly Election, PE: Assembly Segment of Parliamentary Election, (E): Muzaffarnagar East Cum Jansath, (W): Muzaffarnagar West, (C): Muzaffarnagar Central



Historical Summary Election Results

Summary Result of Assembly Election - 2017

Candidate Name	Party	Votes	Votes %
Kapil Dev Agarwal	ВЈР	97838	45.38
Gaurav Swarup Bansal	SP	87134	40.41
Rakesh Kumar Sharma	BSP	21038	9.76
Payal Maheshwari	RLD	5640	2.62
Sangita	IND	1008	0.47
Murtaza Salmani	CPI	491	0.23
Shahzama Khan	IND	249	0.12
Zakir Ali Rana	IND	240	0.11
Raj Kishor	IND	199	0.09
Krishan Pal Singh	BLOKSP	177	0.08
Jamshed	IND	131	0.06
Karan Singh Saini	JSP	92	0.04
Reenu Alias Sakshi	АВНМ	81	0.04
Babita	BRJ	55	0.03
Sanjay Kumar	BJD(T)	52	0.02
Rishi Ram	IND	44	0.02
	NOTA	1133	0.53

Polling Station Level Election Results

Number and Name of Polling Stations (PS) (2022)

Number of Polling Stations	Name of Polling Stations	Number of Polling Stations	Name of Polling Stations
1	D A V Inter College Haal Kamre Se Purva Me Kamra No 1	22	Islamiya Inter College Kamra Number 11
2	D A V Inter College Kamra No 2	23	Islamiya Inter College Dakshin Me Kamra Number 12
3	D A V Inter College Kamra No 3	24	Islamiya Inter College Kamra Number 13
4	D A V Inter College Kamra No 6	25	Islamiya Inter College Kamra Number 15
5	D A V Inter College Kamra No 4	26	Azad Junior High School Kamra Number 1
6	D A V Inter College Kamra No 5	27	Azad Junior High School Kamra Number 3
7	Purusharthi Kanya Pathshala Shikshak Colony Kamra No 1	28	Azad Junior High School Kamra Number 4
8	Purusharthi Kanya Pathshala Shikshak Colony Kamra No 2	29	Azad Junior High School Kamra Number 6
9	Chaudhary Chhotu Ram Degree Kamra Number 1	30	Jain Kanya P G College Kamra Number 12 Meerut Road
10	Chaudhary Chhotu Ram Degree Kamra Number 3	31	Jain Kanya P G College Kamra Number 13 Meerut Road
11	Chaudhary Chhotu Ram Degree Kamra Number 4	32	Arvacheen Public School Rampuram Kamra Number-1
12	Chaudhary Chhotu Ram Degree Kamra Number 6	33	Arvacheen Public School Rampuram Kamra Number-2
13	Chaudhary Chhotu Ram Degree College Dakshin Ki Line Me Kamra Number 7	34	Arvacheen Public School Rampuram Kamra Number-3
14	Chaudhary Chhotu Ram Degree College Dakshin Ki Line Me Kamra Number 8	35	Jain Kanya P G College Kamra Number 24 Meerut Road
15	Chaudhary Chhotu Ram Inter College Dakshin Ki Line Me Kamra Number 3	36	Jain Kanya P G College Kamra Number 12 Meerut Road
16	Chaudhary Chhotu Ram Inter College Dakshin Ki Line Me Kamra Number 5	37	Jain Kanya P G College Kamra Number-24 Meerut Riad
17	Chaudhary Chhotu Ram Inter College Dakshin Ki Line Me Kamra Number 4	38	Jain Kanya P G College Kamra Number- 12 Meerut Riad
18	S F D A V Pubic School Avas Vikas Colony Shakuntlam Kamra Number 3	39	Primary Pathshala Nikar Jain Inter College Kamra Number 1
19	S F D A V Pubic School Avas Vikas Colony Shakuntlam Kamra Number 5	40	Primary Pathshala Nikar Jain Inter College Kamra Number 2
20	S F D A V Pubic School Avas Vikas Colony Shakuntlam Kamra Number 4	41	Jain Inter College Khalapar Uttari Bhag Me Purav Ka Kamra Number 1
21	Islamiya Inter College Kamra Number 7	42	Jain Inter College Khalapar Uttari Bhag Me Pachim Ka Kamra Number 2

Contd....



Polling Station Level Election Results

Polling Station-wise Votes Secured by Overall Top Five Parties in Muzaffar Nagar Assembly in Assembly Election (AE) under Muzaffarnagar Parliamentary Constituency in Uttar Pradesh (2022)

Number of Polling Station	Dev Agarwal (BJP)	Runner-up - Saurabh (RLD)	Deepak (BSP)	4th - Mohammed Intezar (AIMIM)	5th - Subhodh Sharma (INC)		Other	Total Votes Secured
36	142	449	2	33	9	1	18	654
37	218 56	380 543	5	24	4	1	9	640
38 39	22	691	3	39 24	1 13	0	7	651 760
40	20	554	0	22	13	2	4	603
41	94	538	2	26	0	2	7	669
42	94	414	3	8	4	1	10	534
43	8	640	2	16	4	1	19	690
44	16	738	0	15	6	3	14	792
45	21	584	2	32	9	1	14	663
46	24	738	2	22	8	2	8	804
47	10	637	4	35	6	0	6	698
48	9	629	1	15	1	0	6	661
49	11	620	2	22	2	1	15	673
50	13	632	3	8	3	3	16	678
51	23	596	2	31	6	2	13	673
52	8	472	0	16	0	1	5	502
53	14	611	2	49	2	6	15	699
54	8	582	2	38	3	2	18	653
55	8	644	1	46	4	2	13	718
56	12	673	0	39	1	0	20	745
57	8	646	0	35	1	2	20	712
58	11	660	1	28	1	3	8	712
59	16	554	2	24	4	1	10	611
60	11	543	5	14	8	2	10	593
61	7	376	4	36	0	1	12	436
62	12	441	2	22	2	1	12	492
63 63A	13 5	352 295	0	16 19	4	0	15 13	400
63A	6	295 540	1		5	2		337
65	7	322	2	37 32	5		24 9	615
65A	9	268	1	21	3	1	6	378 309
66	18	623	8	62	3	7	35	756
67	10	629	1	34	1	0	14	689
68	17	685	1	32	4	1	14	754
	17	003	1	32		1	14	Contd

Contd....



Polling Station Level Election Results

Winner, Runner-up and 3rd Party Position & Winning Margin According to Polling Stations in Muzaffar Nagar Assembly in Assembly Election (AE) under Muzaffarnagar Parliamentary Constituency in Uttar Pradesh (2022)

Polling Station Number	Winner Party	Winner Votes (%)	Runner- up Party	Runner- up Votes (%)	Winning Margin Votes (%)	Third Party	Third Party Votes (%)	Other Votes (%)
69	RLD	555 (90.24)	AIMIM	21 (3.41)	534 (86.83)	IND (DK)	12 (1.95)	27 (4.39)
70	RLD	584 (92.11)	AIMIM	20 (3.15)	564 (88.96)	ВЈР	19 (3)	11 (1.74)
71	RLD	658 (93.2)	ВЈР	29 (4.11)	629 (89.09)	IND (DK)	6 (0.85)	13 (1.84)
72	RLD	600 (90.77)	AIMIM	29 (4.39)	571 (86.38)	ВЈР	18 (2.72)	14 (2.12)
73	RLD	472 (89.22)	AIMIM	41 (7.75)	431 (81.47)	ВЈР	7 (1.32)	9 (1.7)
74	RLD	509 (91.06)	AIMIM	34 (6.08)	475 (84.98)	ВЈР	6 (1.07)	10 (1.79)
75	ВЈР	400 (80)	RLD	88 (17.6)	312 (62.4)	BSP	3 (0.6)	9 (1.8)
76	ВЈР	592 (90.38)	RLD	49 (7.48)	543 (82.9)	INC	5 (0.76)	9 (1.37)
77	ВЈР	514 (88.62)	RLD	53 (9.14)	461 (79.48)	INC	6 (1.03)	7 (1.21)
78	ВЈР	590 (83.69)	RLD	97 (13.76)	493 (69.93)	BSP	11 (1.56)	7 (0.99)
79	ВЈР	301 (50.5)	RLD	272 (45.64)	29 (4.86)	BSP	10 (1.68)	13 (2.18)
80	RLD	257 (36.56)	BSP	233 (33.14)	24 (3.42)	ВЈР	199 (28.31)	14 (1.99)
81	RLD	566 (65.51)	ВЈР	225 (26.04)	341 (39.47)	BSP	43 (4.98)	30 (3.47)
82	RLD	648 (89.75)	ВЈР	26 (3.6)	622 (86.15)	AIMIM	25 (3.46)	23 (3.19)
83	RLD	809 (93.42)	AIMIM	29 (3.35)	780 (90.07)	ВЈР	8 (0.92)	20 (2.31)
84	ВЈР	372 (58.58)	BSP	221 (34.8)	151 (23.78)	RLD	28 (4.41)	14 (2.2)
85	ВЈР	500 (97.85)	RLD	10 (1.96)	490 (95.89)	IND (RKJ)	1 (0.2)	0 (0)
86	ВЈР	533 (88.25)	RLD	63 (10.43)	470 (77.82)	INC	3 (0.5)	5 (0.83)
87	ВЈР	504 (91.64)	RLD	35 (6.36)	469 (85.28)	BSP	4 (0.73)	7 (1.27)
88	ВЈР	575 (89.01)	RLD	57 (8.82)	518 (80.19)	INC	5 (0.77)	9 (1.39)
89	ВЈР	402 (89.14)	RLD	30 (6.65)	372 (82.49)	BSP	14 (3.1)	5 (1.11)
90	ВЈР	715 (93.83)	RLD	26 (3.41)	689 (90.42)	INC	10 (1.31)	11 (1.44)
91	ВЈР	582 (82.67)	RLD	80 (11.36)	502 (71.31)	BSP	22 (3.13)	20 (2.84)
92	ВЈР	543 (75.73)	RLD	134 (18.69)	409 (57.04)	BSP	31 (4.32)	9 (1.26)
93	ВЈР	440 (83.81)	BSP	41 (7.81)	399 (76)	RLD	35 (6.67)	9 (1.71)
94	ВЈР	633 (86.48)	RLD	60 (8.2)	573 (78.28)	BSP	30 (4.1)	9 (1.23)
95	RLD	480 (72.51)	ВЈР	147 (22.21)	333 (50.3)	BSP	12 (1.81)	23 (3.47)
96	ВЈР	208 (50.73)	RLD	183 (44.63)	25 (6.1)	BSP	6 (1.46)	13 (3.17)
96A	ВЈР	223 (63.53)	RLD	117 (33.33)	106 (30.2)	BSP	5 (1.42)	6 (1.71)
97	ВЈР	523 (81.72)	RLD	69 (10.78)	454 (70.94)	BSP	40 (6.25)	8 (1.25)
98	ВЈР	375 (82.78)	RLD	57 (12.58)	318 (70.2)	BSP	13 (2.87)	8 (1.77)
99	RLD	710 (92.93)	ВЈР	33 (4.32)	677 (88.61)	AIMIM	9 (1.18)	12 (1.57)
100	RLD	423 (56.03)	ВЈР	307 (40.66)	116 (15.37)	AIMIM	12 (1.59)	13 (1.72)
101	ВЈР	643 (89.68)	RLD	70 (9.76)	573 (79.92)	AAP	2 (0.28)	2 (0.28)
102	ВЈР	567 (84.12)	RLD	99 (14.69)	468 (69.43)	INC	3 (0.45)	5 (0.74)

Contd....



Socio-Economic Amenities - Rural

Access to Education Facilities

	es (% of Population)						
Particulars	Available	Not Available		If Not Available (Distance of Nearest Facility)			
			A	В	С		
Govt. Primary School	12 (100)	0 (0)	0 (0)	0 (0)	0 (0)		
Private Primary School	12 (100)	0 (0)	0 (0)	0 (0)	0 (0)		
Govt. Middle School	8 (70)	4 (30)	0 (0)	0 (0)	0 (0)		
Private Middle School	11 (94)	1 (6)	1 (6)	0 (0)	0 (0)		
Govt. Secondary School	0 (0)	12 (100)	1 (5)	1 (14)	0 (0)		
Private Secondary School	4 (27)	8 (73)	4 (42)	0 (0)	0 (0)		
Govt. Senior Secondary School	0 (0)	12 (100)	1 (5)	1 (14)	0 (0)		
Private Senior Secondary School	3 (25)	9 (75)	5 (44)	0 (0)	0 (0)		
Govt. Arts and Science Degree College	0 (0)	12 (100)	0 (0)	5 (37)	1 (12)		
Private Arts and Science Degree College	0 (0)	12 (100)	2 (8)	2 (31)	2 (12)		
Govt. Engineering College	0 (0)	12 (100)	0 (0)	3 (23)	1 (12)		
Private Engineering College	1 (6)	11 (94)	2 (20)	3 (27)	2 (12)		
Govt. Medicine College	0 (0)	12 (100)	0 (0)	0 (0)	0 (0)		
Private Medicine College	0 (0)	12 (100)	2 (8)	7 (67)	3 (24)		
Govt. Management Institute	0 (0)	12 (100)	1 (2)	0 (0)	0 (0)		
Private Management Institute	2 (19)	10 (81)	1 (18)	4 (33)	4 (28)		
Govt. Polytechnic	0 (0)	12 (100)	1 (6)	4 (34)	1 (6)		
Private Polytechnic	1 (13)	11 (87)	0 (0)	3 (23)	2 (18)		
Govt. Vocational Training School/ITI	0 (0)	12 (100)	2 (8)	7 (67)	3 (24)		
Private Vocational Training School/ITI	0 (0)	12 (100)	0 (0)	0 (0)	0 (0)		
Govt. Non Formal Training Centre	0 (0)	12 (100)	1 (6)	6 (60)	3 (24)		
Private Non Formal Training Centre	1 (2)	11 (98)	0 (0)	0 (0)	0 (0)		
Govt. School For Disabled	0 (0)	12 (100)	0 (0)	1 (14)	3 (24)		
Private School For Disabled	0 (0)	12 (100)	2 (24)	2 (19)	0 (0)		
Government Others	0 (0)	12 (100)	0 (0)	0 (0)	0 (0)		
Private Others	0 (0)	12 (100)	1 (14)	1 (5)	2 (18)		

Note : Distance A : Less than 5 km; B : Between 5-10 km; C : 10+ km.; Source : Data Analysis is based on 2011 Census.



DISCLAIMER

The Terms of Use and Disclaimer of Datanet India Private Limited (hereinafter referred to as "Datanet") for use of this analysis report of **Muzaffar Nagar Assembly Constituency (Muzaffar Nagar Vidhan Sabha)**:-

- 1. **Assembly Factbook™** is a Registered Trade Mark owned by Datanet.
- 2. All the maps are sketched and graphical representation only and have not been drawn to the scale and also not to represent the actual geographical area or boundary of the unit.
- 3. The data for the aforesaid analysis is based on authentic sources and has been culled from the various publications of Census, CSO and NSSO for district and block level data, various central and state government departments, Central & State Elections Commissions and the concerned Returning Officers' releases, Electoral Rolls, Election results and allied publications, internal assessment, surveys, estimates and analysis. Therefore, certain adjustment of data at micro level may have been done to arrive closer to the macro data.
- 4. Data have been provided on an "As Is" and "As AVAILABLE" basis
- 5. The colours shown in the maps or diagram and charts of a particular party, alliance or AC are indicative and do not represent them.
- 6. This publication which includes maps, sheets, graphs and data would be the property under copyright of Datanet only. The user may use these for its internal study, analysis and research purposes. It's public display, re-selling or any commercial uses by the user are not allowed.
- 7. Datanet has taken due care and caution in compilation and processing of data and allied information, but does not guarantee the accuracy, adequacy or completeness of any information/analysis and will be not responsible for any errors or omissions or for the results obtained from the use of such information/analysis.
- 8. All the contents for the publication have been culled from various authentic sources and Datanet reasonably believes such sources to be reliable, but does not make any representations, express or implied as to the accuracy or fitness of use of such information. The information or contents of the information/analysis do not constitute advice and should not be relied upon in making (or refraining from making) any decision. Any reliance placed upon the information provided by Datanet is the sole responsibility and strictly at the user's risk.
- 9. In no event will Datanet be liable for any damages (including, without limitation, damages for loss of business projects, or loss of profits) arising in contract, tort or otherwise from the use of or inability to use any of its contents, or from any action taken (or refrained from being taken) as a result of using the analysis or any of its contents. Datanet its directors, owners, editors, officials, employees, distributor and agents or any associate will not be liable for any errors in the information contained or any consequences arising from the use of the contents of the provided information/analysis.
- 10. If any provision of these terms and conditions is held invalid or illegal or unenforceable for any reason by any court of competent jurisdiction, such provision shall be severed and the remainder of provisions of the terms and conditions shall continue in full force and effect as if the Term of Use had been executed with the invalid, illegal or unenforceable provision eliminated.
- 11. If there are any discrepancies in the information provided, please bring it to attention of Datanet for suitable rectification measures.

Buy Online This Complete Book At

Datanet India eBooks Store

www.indiastatpublications.com

or go directly at

http://www.indiastatpublications.com/
Assembly_factbook/Uttar Pradesh/Muzaffarnagar/
Muzaffar_Nagar

indiastatelections

