

Goa

# **Assembly Factbook**™

**Pernem Assembly Constituency** 



Key Electoral Data of Pernem Assembly Constituency (Vidhan Sabha)



# Goa Assembly Factbook™

**Pernem Assembly Constituency** 



Pernem Vidhan Sabha

#### **Editor & Director**

Dr. R.K. Thukral

#### **Research Editor**

Dr. Shafeeq Rahman

# Compiled, Researched and Published by

#### **Datanet India Pvt. Ltd.**

D-100, 1st Floor, Okhla Industrial Area, Phase-I, New Delhi- 110020.

Ph.: 91-11- 43580781-84

Email: support@indiastatpublications.com Website: www.indiastatelections.com

#### **Online Book Store:**

www.indiastatpublications.com

**Report No. :** AFB/GA-02-0125

**ISBN**: 978-93-5905-256-4

First Edition: January, 2018

**Eighth Updated Edition:** January, 2025

Price: Rs.11500/-

US\$ 310

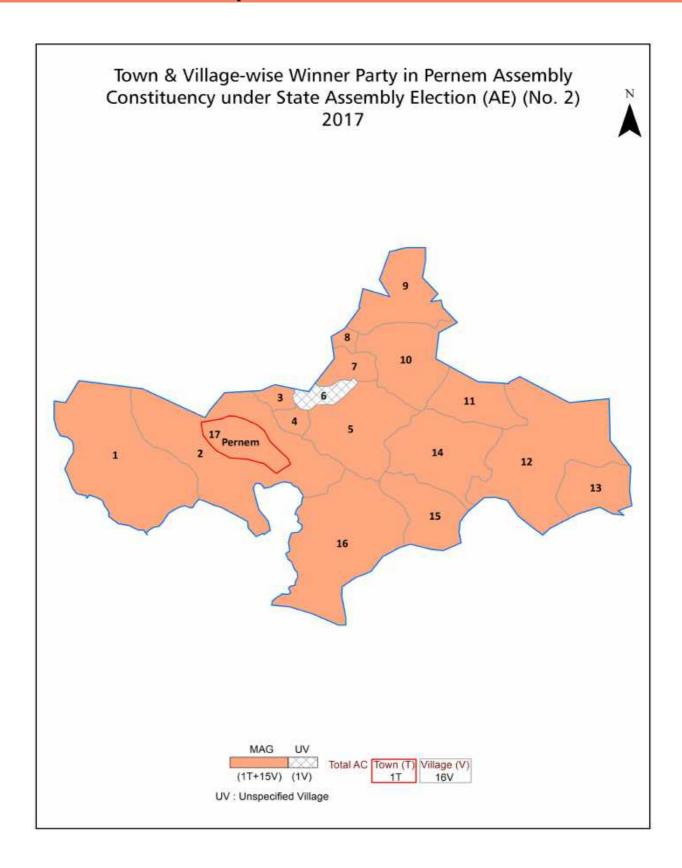
#### © Datanet India Pvt. Ltd.

All rights reserved. No part of this book may be reproduced, stored in a retrieval system or transmitted in any form or by any means, mechanical photocopying, photographing, scanning, recording or otherwise without the prior written permission of the publisher. Please refer to Disclaimer at page no. 104 for the use of this publication.

Printed in India

No.	Particulars	Page No.			
1	Introduction  Assembly Constituency - (Vidhan Sabha) at a Glance   Features of Assembly as per Delimitation Commission of India (2008)	1-2			
2	Location and Political Maps  Location Map   Boundaries of Assembly Constituency - (Vidhan Sabha) in District   Boundaries of Assembly Constituency under Parliamentary Constituency - (Lok Sabha)   Town & Village-wise Winner Parties- 2024, 2022, 2019, 2017, 2014, 2012 and 2009	3-11			
3	Administrative Setup (2011)  District   Sub-district   Towns   Villages   Inhabited Villages   Uninhabited Villages   Village Panchayat   Intermediate Panchayat	12-13			
4	<b>Demographics (2011)</b> Population   Households   Rural/Urban Population   Towns and Villages by Population Size   Sex Ratio (Total & 0-6 Years)   Religious Population   Social Population   Literacy Rate	14-15			
5	Electoral Features  Important Dates of Last Elections Held   Electors by Gender   Service Electors   Voters   Voters Turnout   Polling Stations & Average Number of Electors per Polling Station   Electors by Age Group   Present Elected Representatives	16-21			
6	Historical Summary Election Results  Vote Share of Major Parties   Winning Margin (Number & Percentage)   Polarity of Parties   Summary Result of Assembly Segment of Parliamentary Elections 2024, 2019, 2014, 2009, 2004 and 1999   Summary Result of Assembly Elections 2022, 2017, 2012, 2007, 2002, 1999, 1994, 1989, 1984, 1980, 1977, 1972 and 1967	22-43			
7	Polling Station Level Election Results  Name and Number of Polling Station 2024, 2022, 2019, 2017, 2014, 2012 and 2009   Polling Station-wise Electors, Voters & Voters Turnout 2024, 2022, 2019, 2017, 2014, 2012 and 2009   Polling Station wise Elections Results 2024, 2022, 2019, 2017, 2014, 2012 and 2009	44-84			
8	Share of Assembly Constituency Share of Assembly Constituency - (Vidhan Sabha) in State, District and Parliamentary Constituency - (Lok Sabha)	85			
9	Socio-Economic Amenities (2011)  Access to Administrative Units   Agricultural, Manufacturing and Industrial Commodities   Demographic Indicators   Education   Health & Manpower   Drinking Water Supply   Sanitation   Entertainment and Recreations Infrastructure   Power   Food Allocation Distribution and Marketing of Agriculture Commodities Infrastructure   Transport and Road Infrastructure   Communication   Banking and Financial Services   Land Use   Irrigation Source				
10	Abbreviation & Sources	103-103			
11	Disclaimer	104			

# **Location & Political Map**





# **Administrative Setup**

# List of Village Panchayat & Intermediate Panchayat (Block) Name - 2011

Village Name	Village Panchayat Name	Intermediate Panchayat Name
Alorna	Alorna	Pernem
Amberem	Casnem, Amberem, Poroscodem	Pernem
Cansarvornem	Kasarvanem	Pernem
Casnem	Casnem, Amberem, Poroscodem	Pernem
Chandel	Chandel Hasapur	Pernem
Corgao	Corgao	Pernem
Dargalim	Dhargal	Pernem
Ibrampur	Ibrampur	Pernem
Мора	Tamboxem, Mopa, Uguem	Pernem
Ozorim	Ozarim	Pernem
Pernem	-	Pernem
Poroscodem	Casnem, Amberem, Poroscodem	Pernem
Tamboxem	Tamboxem, Mopa, Uguem	Pernem
Torxem	Torxem	Pernem
Uguem	Tamboxem, Mopa, Uguem	Pernem
Varconda	Varkhand Nagzar	Pernem

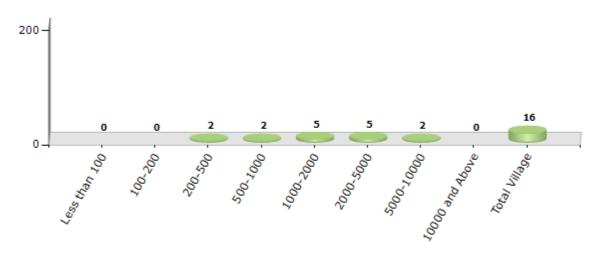


# **Demographics**

#### Number of Villages by Population Size - 2011

Less than 100	100- 200	200- 500	500- 1000	1000- 2000	2000- 5000	5000- 10000	10000 and Above	Total Village
0	0	2	2	5	5	2	0	16

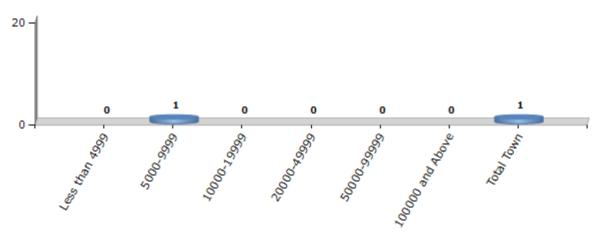
Number of Villages by Population Size - 2011



#### **Number of Towns by Population Size - 2011**

Less than	5000-9999	10000-	20000-	50000-	100000 and	Total
4999		19999	49999	99999	Above	Town
0	1	0	0	0	0	1

Number of Towns by Population Size - 2011

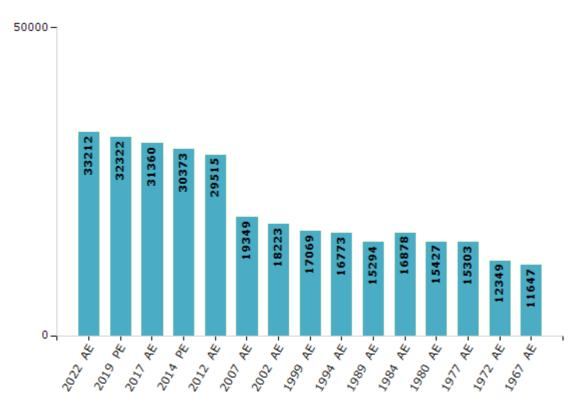


#### **Electoral Features**

#### **Electors by Male & Female**

Year	Male	Female	Others	Total	Year	Male	Female	Others	Total
2022 AE	16567	16645	0	33212	1999 PE	-	-	-	-
2019 PE	16212	16110	0	32322	1999 AE	8691	8378	-	17069
2017 AE	15869	15491	0	31360	1994 AE	8534	8239	-	16773
2014 PE	15485	14888	-	30373	1989 AE	7773	7521	-	15294
2012 AE	15040	14475	0	29515	1984 AE	8461	8417	-	16878
2009 PE	-	-	-	-	1980 AE	7459	7968	-	15427
2007 AE	9771	9578	-	19349	1977 AE	7454	7849	-	15303
2004 PE	-	-	-	-	1972 AE	5826	6523	-	12349
2002 AE	9325	8898	-	18223	1967 AE	-	-	-	11647

#### Number of Electors



 $\textbf{Note:} \ \mathsf{AE:} \ \mathsf{Assembly} \ \mathsf{Election}, \ \mathsf{PE:} \ \mathsf{Assembly} \ \mathsf{Segment} \ \mathsf{of} \ \mathsf{Parliamentary} \ \mathsf{Election}$ 

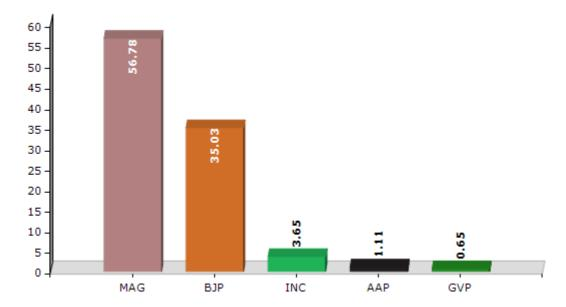


# **Historical Summary Election Results**

#### **Summary Result of Assembly Election - 2017**

Candidate Name	Party	Votes	Votes %
Ajgaonkar Manohar Trimbak	MAG	15745	56.78
Rajendra Arlekar	ВЈР	9715	35.03
Vikesh Ramesh Assotikar	INC	1013	3.65
Shivanand Krishna Pilarnkar	AAP	308	1.11
Gopaldas Anant Arlekar	GVP	180	0.65
Santosh Shankar Mandrekar	NCP	124	0.45
Nitin Mohan Chopdekar	ВМИР	105	0.38
Dnyaneswar S Varkhankar	GOPRP	71	0.26
	NOTA	469	1.69

### Votes Percentage of Top Parties - 2017



# **Polling Station Level Election Results**

# Number and Name of Polling Stations (PS) (2022)

Number of Polling Stations	Name of Polling Stations	Number of Polling Stations	Name of Polling Stations
1	Govt. Primary School, Manshiwada Corgao	22	Govt. Primary School, Parabwada, Torxem (West Wing)
2	Govt. Primary School, Konadi, Corgao	23	Govt. Primary School, Parabwada, Torxem (East Wing)
3	Govt. Primary School, Deusu, Corgao	24	Shahid Karnal Singh Banipal Government Primary School Patradevi Torxem
4	Govt. Primary School (North West Wing), Deulwada, Corgao	25	Govt. Primary School, Sakral, Torxem
5	Govt. Primary School (North East Wing), Deulwada, Corgao	26	Govt. Primary & Middle School, Gauthanwada, Mopa
6	Govt. Primary School, Bhatwadi, Corgao	27	Govt. Primary & Middle School, Varkhand (West North)
7	Govt. Primary School, Bhaidwada, Corgao	28	Govt. Primary & Middle School, Varkhand (West South)
8	Govt. Primary School, Pethechawada, Corgao (West South Wing)	29	Govt. Primary & Middle School, Nagzar
9	Govt. Primary School, Pethechawada, Corgao (West North Wing)	30	Govt. Primary School, Malpem (South West)
10	Govt. Primary School, Parastem, Pernem	31	Govt. Primary School, Malpem (South East)
11	Govt. Primary School Bhironda, Pernem	32	Govt. Primary School, Oxelbag, Dhargal
12	Hutatma Manohar Pednekar Govt. Primary School (East), Surbanwada, Pernem	33	Govt. Primary School, Arabo, Dhargal
13	Asst. District Education Inspector Conference Hall, Pernem	34	Govt. Primary School, Dhareshwar, Dhargal
14	Hutama Manohar Pednekar Govt. Primary School (West), Surbanwada, Pernem	35	Govt. Primary School, Dhareshwar, Dhargal (West North)
15	Government Higher Secondary School, Pernem	36	Govt. Primary School, Deulwada, Dhargal (South Wing)
16	Govt. Primary School, Naibag	37	Govt. Primary School, Deulwada, Dhargal (North Wing)
17	Government Primary & Middle School, Poroscadem	38	Govt. Primary School, Chinchulawada, Dhargal
18	Govt. Primary School, Bhatpauni	39	Government Primary & Middle School, Dadachiwadi, Dhargal
19	Govt. Primary School, Uguem (East South)	40	Govt. Primary School, Gothanwada, Ozari
20	Govt. Primary School, Uguem (East North)	41	Government Primary School, Madkaiwada, Ozorim
21	Govt. Primary School, Tamboxem	42	Govt. Primary And Middle School, Casarvarnem (East South)
,			Contd



# **Polling Station Level Election Results**

Polling Station-wise Votes Secured by Overall Top Five Parties in Pernem Assembly in Assembly Election (AE) under North Goa Parliamentary Constituency in Goa (2022)

Number of Polling Station	Winner - Pravin Prabhakar Arlekar (BJP)	Runner-up - Rajan Babuso Korgaonkar (MAG)	3rd - Sujay D. Mhapsekar (RVLTGONP)	4th - Jitendra Yeshwant Gaonkar (INC)	5th - Vishnudas Korgaonkar (IND)	NOTA	Other	Total Votes Secured
36	159	102	31	7	1	1	9	310
37	250	59	162	30	3	6	9	519
38	300	109	46	57	9	9	9	539
39	356	177	76	19	33	6	26	693
40	399	256	29	8	34	7	17	750
41	301	234	55	35	31	13	11	680
42	202	141	36	24	9	6	13	431
43	242	211	12	20	9	7	14	515
44	416	254	42	26	9	14	7	768
45	363	249	40	24	17	10	27	730
46	312	112	14	17	10	3	5	473
47	263	113	55	13	10	5	14	473
48	169	170	11	20	3	3	7	383
49	276	195	27	34	21	9	17	579
50	333	205	17	4	10	6	12	587
51	177	140	43	67	6	7	8	448
Total Pernem AC	12614	9326	2735	1801	855	361	679	28371

# **Polling Station Level Election Results**

Winner, Runner-up and 3rd Party Position & Winning Margin According to Polling Stations in Pernem Assembly in Assembly Election (AE) under North Goa Parliamentary Constituency in Goa (2022)

Polling Station Number	Winner Party	Winner Votes (%)	Runner- up Party	Runner- up Votes (%)	Winning Margin Votes (%)	Third Party	Third Party Votes (%)	Other Votes (%)
36	ВЈР	159 (51.29)	MAG	102 (32.9)	57 (18.39)	RVLTGONP	31 (10)	18 (5.81)
37	ВЈР	250 (48.17)	RVLTGONP	162 (31.21)	88 (16.96)	MAG	59 (11.37)	48 (9.25)
38	ВЈР	300 (55.66)	MAG	109 (20.22)	191 (35.44)	INC	57 (10.58)	73 (13.54)
39	ВЈР	356 (51.37)	MAG	177 (25.54)	179 (25.83)	RVLTGONP	76 (10.97)	84 (12.12)
40	ВЈР	399 (53.2)	MAG	256 (34.13)	143 (19.07)	IND (VK)	34 (4.53)	61 (8.13)
41	ВЈР	301 (44.26)	MAG	234 (34.41)	67 (9.85)	RVLTGONP	55 (8.09)	90 (13.24)
42	ВЈР	202 (46.87)	MAG	141 (32.71)	61 (14.16)	RVLTGONP	36 (8.35)	52 (12.06)
43	ВЈР	242 (46.99)	MAG	211 (40.97)	31 (6.02)	INC	20 (3.88)	42 (8.16)
44	ВЈР	416 (54.17)	MAG	254 (33.07)	162 (21.1)	RVLTGONP	42 (5.47)	56 (7.29)
45	ВЈР	363 (49.73)	MAG	249 (34.11)	114 (15.62)	RVLTGONP	40 (5.48)	78 (10.68)
46	ВЈР	312 (65.96)	MAG	112 (23.68)	200 (42.28)	INC	17 (3.59)	32 (6.77)
47	ВЈР	263 (55.6)	MAG	113 (23.89)	150 (31.71)	RVLTGONP	55 (11.63)	42 (8.88)
48	MAG	170 (44.39)	ВЈР	169 (44.13)	1 (0.26)	INC	20 (5.22)	24 (6.27)
49	ВЈР	276 (47.67)	MAG	195 (33.68)	81 (13.99)	INC	34 (5.87)	74 (12.78)
50	ВЈР	333 (56.73)	MAG	205 (34.92)	128 (21.81)	RVLTGONP	17 (2.9)	32 (5.45)
51	ВЈР	177 (39.51)	MAG	140 (31.25)	37 (8.26)	INC	67 (14.96)	64 (14.29)
Total Pernem AC	ВЈР	12614 (44.46)	MAG	9326 (32.87)	3288 (11.59)	RVLTGONP	2735 (9.64)	3696 (13.03)

Note: IND - VK: Vishnudas Korgaonkar

#### **Socio-Economic Amenities - Rural**

#### **Access to Education Facilities**

	Number of Villages (% of Population)						
Particulars	Available	Not Available		If Not Available (Distance of Nearest Facility)			
			A	В	С		
Govt. Primary School	15 (99)	1 (1)	1 (1)	0 (0)	0 (0)		
Private Primary School	2 (28)	14 (72)	0 (0)	0 (0)	0 (0)		
Govt. Middle School	11 (68)	5 (32)	2 (3)	0 (0)	0 (0)		
Private Middle School	4 (52)	12 (48)	1 (8)	1 (1)	0 (0)		
Govt. Secondary School	5 (40)	11 (60)	3 (8)	4 (8)	0 (0)		
Private Secondary School	6 (67)	10 (33)	1 (8)	0 (0)	0 (0)		
Govt. Senior Secondary School	0 (0)	16 (100)	1 (8)	6 (32)	7 (39)		
Private Senior Secondary School	1 (20)	15 (80)	0 (0)	1 (1)	0 (0)		
Govt. Arts and Science Degree College	1 (8)	15 (92)	0 (0)	7 (33)	7 (39)		
Private Arts and Science Degree College	0 (0)	16 (100)	0 (0)	0 (0)	1 (20)		
Govt. Engineering College	0 (0)	16 (100)	0 (0)	0 (0)	16 (100)		
Private Engineering College	0 (0)	16 (100)	0 (0)	0 (0)	0 (0)		
Govt. Medicine College	0 (0)	16 (100)	0 (0)	0 (0)	16 (100)		
Private Medicine College	0 (0)	16 (100)	0 (0)	0 (0)	0 (0)		
Govt. Management Institute	0 (0)	16 (100)	0 (0)	0 (0)	15 (93)		
Private Management Institute	0 (0)	16 (100)	0 (0)	0 (0)	1 (7)		
Govt. Polytechnic	0 (0)	16 (100)	0 (0)	0 (0)	16 (100)		
Private Polytechnic	0 (0)	16 (100)	0 (0)	0 (0)	0 (0)		
Govt. Vocational Training School/ITI	0 (0)	16 (100)	0 (0)	2 (37)	14 (63)		
Private Vocational Training School/ITI	0 (0)	16 (100)	0 (0)	0 (0)	0 (0)		
Govt. Non Formal Training Centre	0 (0)	16 (100)	1 (8)	7 (51)	8 (40)		
Private Non Formal Training Centre	0 (0)	16 (100)	0 (0)	0 (0)	0 (0)		
Govt. School For Disabled	0 (0)	16 (100)	0 (0)	0 (0)	16 (100)		
Private School For Disabled	0 (0)	16 (100)	0 (0)	0 (0)	0 (0)		
Government Others	0 (0)	16 (100)	0 (0)	0 (0)	0 (0)		
Private Others	0 (0)	16 (100)	0 (0)	0 (0)	0 (0)		

Note : Distance A : Less than 5 km; B : Between 5-10 km; C : 10+ km.; Source : Data Analysis is based on 2011 Census.



#### **DISCLAIMER**

The Terms of Use and Disclaimer of Datanet India Private Limited (hereinafter referred to as "Datanet") for use of this analysis report of **Pernem Assembly Constituency (Pernem Vidhan Sabha)**:-

- 1. **Assembly Factbook™** is a Registered Trade Mark owned by Datanet.
- 2. All the maps are sketched and graphical representation only and have not been drawn to the scale and also not to represent the actual geographical area or boundary of the unit.
- 3. The data for the aforesaid analysis is based on authentic sources and has been culled from the various publications of Census, CSO and NSSO for district and block level data, various central and state government departments, Central & State Elections Commissions and the concerned Returning Officers' releases, Electoral Rolls, Election results and allied publications, internal assessment, surveys, estimates and analysis. Therefore, certain adjustment of data at micro level may have been done to arrive closer to the macro data.
- 4. Data have been provided on an "As Is" and "As AVAILABLE" basis
- 5. The colours shown in the maps or diagram and charts of a particular party, alliance or AC are indicative and do not represent them.
- 6. This publication which includes maps, sheets, graphs and data would be the property under copyright of Datanet only. The user may use these for its internal study, analysis and research purposes. It's public display, re-selling or any commercial uses by the user are not allowed.
- 7. Datanet has taken due care and caution in compilation and processing of data and allied information, but does not guarantee the accuracy, adequacy or completeness of any information/analysis and will be not responsible for any errors or omissions or for the results obtained from the use of such information/analysis.
- 8. All the contents for the publication have been culled from various authentic sources and Datanet reasonably believes such sources to be reliable, but does not make any representations, express or implied as to the accuracy or fitness of use of such information. The information or contents of the information/analysis do not constitute advice and should not be relied upon in making (or refraining from making) any decision. Any reliance placed upon the information provided by Datanet is the sole responsibility and strictly at the user's risk.
- 9. In no event will Datanet be liable for any damages (including, without limitation, damages for loss of business projects, or loss of profits) arising in contract, tort or otherwise from the use of or inability to use any of its contents, or from any action taken (or refrained from being taken) as a result of using the analysis or any of its contents. Datanet its directors, owners, editors, officials, employees, distributor and agents or any associate will not be liable for any errors in the information contained or any consequences arising from the use of the contents of the provided information/analysis.
- 10. If any provision of these terms and conditions is held invalid or illegal or unenforceable for any reason by any court of competent jurisdiction, such provision shall be severed and the remainder of provisions of the terms and conditions shall continue in full force and effect as if the Term of Use had been executed with the invalid, illegal or unenforceable provision eliminated.
- 11. If there are any discrepancies in the information provided, please bring it to attention of Datanet for suitable rectification measures.

# **Buy Online This Complete Book At**

# **Datanet India eBooks Store**

www.indiastatpublications.com

or go directly at

http://www.indiastatpublications.com/ Assembly\_factbook/Goa/North\_Goa/ Pernem indiastatelections

