

### Goa

# **Assembly Factbook**<sup>™</sup> Quepem Assembly Constituency



Key Electoral Data of Quepem Assembly Constituency (Vidhan Sabha)



### Goa

# Assembly Factbook<sup>™</sup>

### **Quepem Assembly Constituency**



### Quepem Vidhan Sabha

#### **Editor & Director**

Dr. R.K. Thukral

#### **Research Editor**

Dr. Shafeeq Rahman

#### Compiled, Researched and Published by

Datanet India Pvt. Ltd.

D-100, 1st Floor, Okhla Industrial Area, Phase-I, New Delhi- 110020. Ph.: 91-11- 43580781-84 Email : support@indiastatpublications.com Website : www.indiastatelections.com

#### **Online Book Store :**

www.indiastatpublications.com

Report No. : AFB/GA-36-0125

**ISBN**: 978-93-5905-037-9

First Edition : January, 2018

#### Eighth Updated Edition : January, 2025

Price : Rs.11500/-

US\$ 310

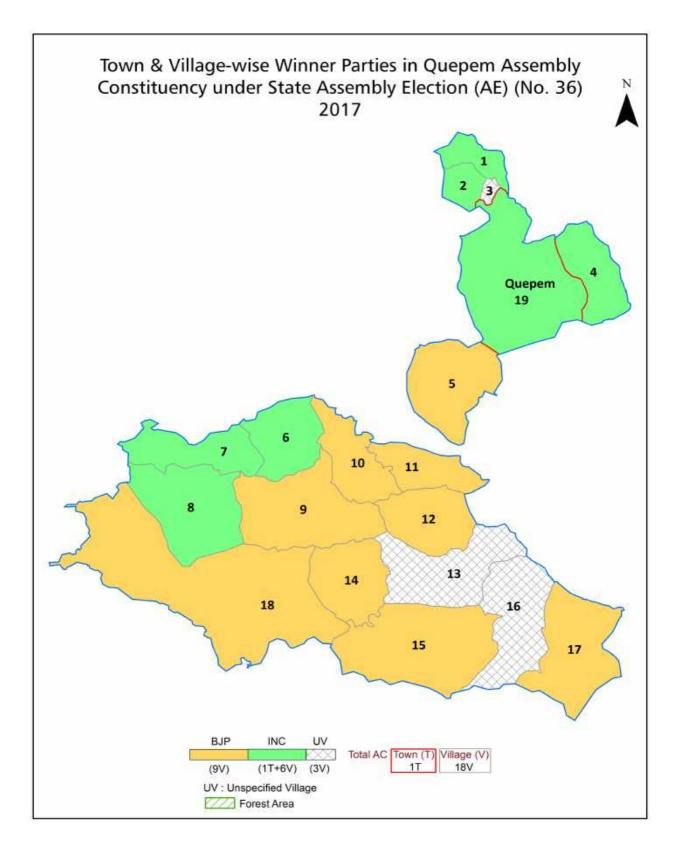
#### © Datanet India Pvt. Ltd.

All rights reserved. No part of this book may be reproduced, stored in a retrieval system or transmitted in any form or by any means, mechanical photocopying, photographing, scanning, recording or otherwise without the prior written permission of the publisher. Please refer to Disclaimer at page no. 104 for the use of this publication.

Printed in India

No.	Particulars	Page No.	
1	<b>Introduction</b> Assembly Constituency - (Vidhan Sabha) at a Glance   Features of Assembly as per Delimitation Commission of India (2008)	1-2	
	Location and Political Maps		
2	Location Map   Boundaries of Assembly Constituency - (Vidhan Sabha) in District   Boundaries of Assembly Constituency under Parliamentary Constituency - (Lok Sabha)   Town & Village-wise Winner Parties- 2024, 2022, 2019, 2017, 2014, 2012 and 2009	3-11	
	Administrative Setup (2011)		
3	District   Sub-district   Towns   Villages   Inhabited Villages   Uninhabited Villages   Village Panchayat   Intermediate Panchayat	12-13	
	Demographics (2011)		
4	Population   Households   Rural/Urban Population   Towns and Villages by Population Size   Sex Ratio (Total & 0-6 Years)   Religious Population   Social Population   Literacy Rate	14-15	
	Electoral Features		
5	Important Dates of Last Elections Held   Electors by Gender   Service Electors   Voters   Voters Turnout   Polling Stations & Average Number of Electors per Polling Station   Electors by Age Group   Present Elected Representatives	16-21	
	Historical Summary Election Results		
6	Vote Share of Major Parties   Winning Margin (Number & Percentage)   Polarity of Parties   Summary Result of Assembly Segment of Parliamentary Elections 2024, 2019, 2014, 2009, 2004 and 1999   Summary Result of Assembly Elections 2022, 2017, 2012, 2007, 2002, 1999, 1994, 1989, 1984, 1980, 1977, 1972 and 1967	22-43	
	Polling Station Level Election Results		
7	Name and Number of Polling Station 2024, 2022, 2019, 2017, 2014, 2012 and 2009   Polling Station-wise Electors, Voters & Voters Turnout 2024, 2022, 2019, 2017, 2014, 2012 and 2009   Polling Station wise Elections Results 2024, 2022, 2019, 2017, 2014, 2012 and 2009	44-84	
-	Share of Assembly Constituency		
8	Share of Assembly Constituency - (Vidhan Sabha) in State, District and Parliamentary Constituency - (Lok Sabha)	85	
	Socio-Economic Amenities (2011)		
9	Access to Administrative Units   Agricultural, Manufacturing and Industrial Commodities   Demographic Indicators   Education   Health & Manpower   Drinking Water Supply   Sanitation   Entertainment and Recreations Infrastructure   Power   Food Allocation Distribution and Marketing of Agriculture Commodities Infrastructure   Transport and Road Infrastructure   Communication   Banking and Financial Services   Land Use   Irrigation Source		
10	Abbreviation & Sources	103-103	
11	Disclaimer	104	

#### **Location & Political Map**





#### **Administrative Setup**

#### List of Village Panchayat & Intermediate Panchayat (Block) Name - 2011

Village Name	Village Panchayat Name	Intermediate Panchayat Name
Adnem	Balli-Adnem	Quepem
Avedem	Avedem-Cotombi	Quepem
Barcem	Barcem	Quepem
Bendordem	Balli-Adnem	Quepem
Chaifi	Avedem-Cotombi	Quepem
Cola	Cola	Canacona
Cordem	Balli-Adnem	Quepem
Cotombi	Avedem-Cotombi	Quepem
Fatorpa	Fatorpa-Quitol	Quepem
Gocoldem	Barcem	Quepem
Morpila	Morpirla	Quepem
Naquerim	Naqueri-Betul	Quepem
Padi	Barcem	Quepem
Quedem	Barcem	Quepem
Quisconda	Barcem	Quepem
Quitol	Naqueri-Betul	Quepem
Sirvoi	Xeldem	Quepem
Tiloi	Balli-Adnem	Quepem



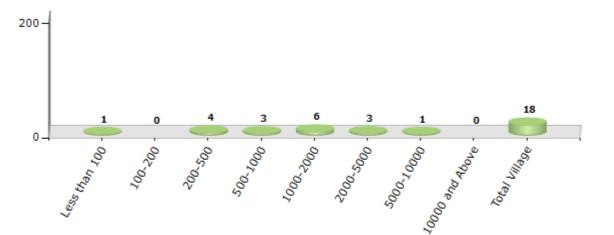


#### Demographics

#### Number of Villages by Population Size - 2011

Less than 100	100- 200	200- 500	500- 1000	1000- 2000	2000- 5000	5000- 10000	10000 and Above	Total Village
1	0	4	3	6	3	1	0	18

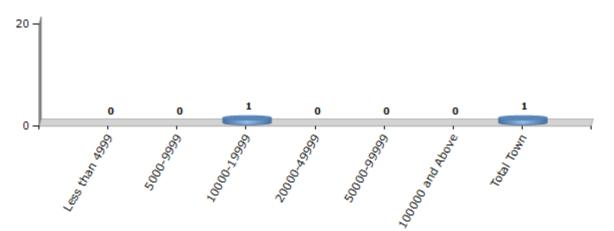
Number of Villages by Population Size - 2011



#### Number of Towns by Population Size - 2011

Less than	5000-9999	10000-	20000-	50000-	100000 and	Total
4999		19999	49999	99999	Above	Town
0	0	1	0	0	0	1

Number of Towns by Population Size - 2011





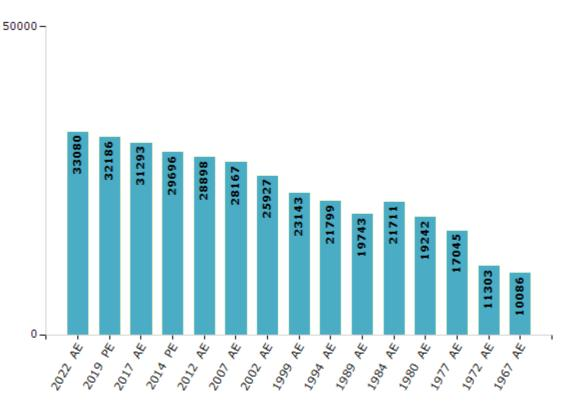


#### **Electoral Features**

#### **Electors by Male & Female**

Year	Male	Female	Others	Total	Year	Male	Female	Others	Total
2022 AE	16139	16941	0	33080	1999 PE	-	-	-	-
2019 PE	15837	16349	0	32186	1999 AE	11414	11729	-	23143
2017 AE	15478	15815	0	31293	1994 AE	10967	10832	-	21799
2014 PE	14892	14804	-	29696	1989 AE	10175	9568	-	19743
2012 AE	14582	14316	0	28898	1984 AE	11100	10611	-	21711
2009 PE	-	-	-	-	1980 AE	9903	9339	-	19242
2007 AE	14109	14058	-	28167	1977 AE	8846	8199	-	17045
2004 PE	-	-	-	-	1972 AE	5591	5712	-	11303
2002 AE	13101	12826	-	25927	1967 AE	-	-	-	10086

Number of Electors



Note : AE : Assembly Election, PE : Assembly Segment of Parliamentary Election





#### **Historical Summary Election Results**

#### **Summary Result of Assembly Election - 2017**

Candidate Name	Party	Votes	Votes %
Chandrakant (Babu) Kavlekar	INC	13525	50.73
Prakash Shankar Velip	ВЈР	10933	41.01
Joao Fernandes	AAP	1385	5.19
Charles D'Silva	GSRP	251	0.94
Sudesh Gaude	MAG	211	0.79
	NOTA	357	1.34



#### Votes Percentage of Top Parties - 2017



#### **Polling Station Level Election Results**

#### Number and Name of Polling Stations (PS) (2022)

Number of Polling Stations	Name of Polling Stations
1	Govt. Primary School, Cottombi, Quepem Goa
2	Govt. Primary School, Avedem, Quepem Goa.
3	Old Govt. Bldg, Avedem, Quepem Goa.
4	Office Of the Inspector Of Survey & Land Records, Quepem Goa
5	Government Office Complex, (New Bldg.) Ground Floor, Garage, Quepem Goa.
6	Government Primary School, (West Wing), Deao - Cusmon, Quepem Goa
7	Government Primary School, (East Wing) Deao - Cusmon, Quepem Goa
8	Government Primary School, Gaonkarwada, Deao, Quepem Goa.
9	Quepem Municipal Council Meeting Hall Quepem Goa.
10	Quepem Municipal Council - Administrative Block, Quepem Goa.
11	Government Primary School (North Wing), Ambaulim - Quepem Goa
12	Government Primary School, South Wing, Ambaulim - Quepem Goa
13	Government Primary School, Kumbhar - Wada, Sirvoi, Quepem Goa
14	Old Office of the Assistant Engineer SD I / WD XII (PHE) / PWD, Padamol - Sirvoi, Quepem, Goa
15	Govt Primary School Deulmol, Quepem Goa
16	Government Primary School (East Wing) Borimol, Quepem Goa
17	O/o Assistant Engineer, Sub Division I work Division XIV, Command Area Development Authority, C.A.D.A. Quepem Goa
18	Government Primary School (East Wing), Cotto - Amona, Quepem Goa
19	Government Primary School (West Wing) Cotto - Amona, Quepem Goa
20	Government Primary School, Amona (Old Building) Chinchemol - Amona, Quepem Goa
21	Government Primary School, Adnem, Quepem Goa

Number of Polling Stations	Name of Polling Stations
22	Government Primary School, Cupe, Balli, Quepem Goa
23	Government Primary School, Cotta - Fatorpa Quepem Goa
24	Government Primary School, Cordem - Balli, Quepem Goa
25	Government Primary and Middle School, Benurdem, Quepem Goa
26	Government Primary School (East Wing) Bomdamol - Fatorpa, Quepem Goa
27	Government High School (East Wing), Bomdamol - Fatorpa, Quepem Goa
28	Government Primary School (West Wing) Bomdamol - Fatorpa, Quepem Goa
29	Government Primary School, Quitol, Quepem - Goa
30	Government Primary School, Betul - Quepem - Goa
31	Office Of the Village Panchayat Naqueri - Betul, Quepem - Goa
32	Village Community Hall, Canaguinim, Quepem - Goa
33	Government Middle School, Canibag, Morpila, Quepem - Goa.
34	Government Primary School, Morpirla Quepem - Goa.
35	Government Primary School, Dabem - Morpirla, Quepem - Goa
36	Bhagawant Mahavir Govt. High School, Padi Quepem
37	Govt. Primary School, Subdolem - Barcem Quepem
38	Govt. Primary School, Shirli Barcem Quepem
39	Govt Primary School, Barcem Quepem
40	Govt. Primary School, Velipwada, Barcem, Quepem Goa
41	Govt. Primary School, Quisconda Quepem - Goa
42	Govt. Primary School, Nuvem Khol, Canacona

Contd....

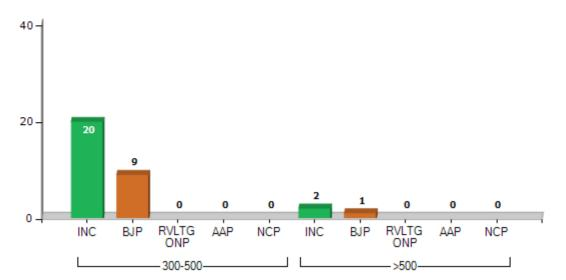


#### **Polling Station Level Election Results**

### Polling Station-wise Votes Secured by Overall Top Five Parties in Quepem Assembly in Assembly Election (AE) under South Goa Parliamentary Constituency in Goa (2022)

Number of Polling Station	Winner - Altone D'Costa (INC)	Chandrakant Kavlekar	3rd - Vishal Gauns Dessai (RVLTGONP)	4th - Raul Pereira (AAP)	5th - Aloysious D'Silva (NCP)	ΝΟΤΑ	Other	Total Votes Secured
36	308	352	7	2	2	6	8	685
37	341	288	16	5	4	6	9	669
38	170	233	6	3	2	1	4	419
39	223	401	11	5	5	3	8	656
40	251	508	7	7	5	6	9	793
41	347	380	9	3	5	7	8	759
42	274	268	17	15	5	8	3	590
43	217	185	12	3	1	2	5	425
44	239	172	12	2	3	4	5	437
45	362	225	7	2	2	2	6	606
46	134	130	2	1	2	4	0	273
47	254	152	17	2	4	4	3	436
48	345	227	1	2	2	6	4	587
49	247	358	24	1	1	2	1	634
Total Quepem AC	14656	10864	1131	309	233	245	219	27657

#### Number of Polling Station Where Parties Secured between 300-500 and More than 500 Votes - 2022

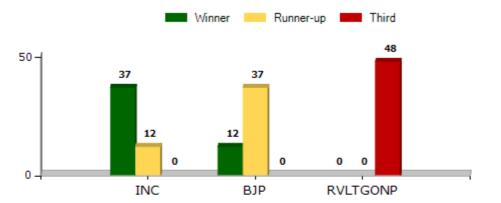




#### **Polling Station Level Election Results**

#### Winner, Runner-up and 3rd Party Position & Winning Margin According to Polling Stations in Quepem Assembly in Assembly Election (AE) under South Goa Parliamentary Constituency in Goa (2022)

Polling Station Number	Winner Party	Winner Votes (%)	Runner- up Party	Runner- up Votes (%)	Winning Margin Votes (%)	Third Party	Third Party Votes (%)	Other Votes (%)
36	BJP	352 (51.39)	INC	308 (44.96)	44 (6.43)	RVLTGONP	7 (1.02)	18 (2.63)
37	INC	341 (50.97)	BJP	288 (43.05)	53 (7.92)	RVLTGONP	16 (2.39)	24 (3.59)
38	BJP	233 (55.61)	INC	170 (40.57)	63 (15.04)	RVLTGONP	6 (1.43)	10 (2.39)
39	BJP	401 (61.13)	INC	223 (33.99)	178 (27.14)	RVLTGONP	11 (1.68)	21 (3.2)
40	BJP	508 (64.06)	INC	251 (31.65)	257 (32.41)	RVLTGONP	7 (0.88)	27 (3.4)
41	BJP	380 (50.07)	INC	347 (45.72)	33 (4.35)	RVLTGONP	9 (1.19)	23 (3.03)
42	INC	274 (46.44)	BJP	268 (45.42)	6 (1.02)	RVLTGONP	17 (2.88)	31 (5.25)
43	INC	217 (51.06)	BJP	185 (43.53)	32 (7.53)	RVLTGONP	12 (2.82)	11 (2.59)
44	INC	239 (54.69)	BJP	172 (39.36)	67 (15.33)	RVLTGONP	12 (2.75)	14 (3.2)
45	INC	362 (59.74)	BJP	225 (37.13)	137 (22.61)	RVLTGONP	7 (1.16)	12 (1.98)
46	INC	134 (49.08)	BJP	130 (47.62)	4 (1.46)	RVLTGONP	2 (0.73)	7 (2.56)
47	INC	254 (58.26)	BJP	152 (34.86)	102 (23.4)	RVLTGONP	17 (3.9)	13 (2.98)
48	INC	345 (58.77)	BJP	227 (38.67)	118 (20.1)	AITC	4 (0.68)	11 (1.87)
49	BJP	358 (56.47)	INC	247 (38.96)	111 (17.51)	RVLTGONP	24 (3.79)	5 (0.79)
Total Quepem AC	INC	14656 (52.99)	ВЈР	10864 (39.28)	3792 (13.71)	RVLTGONP	1131 (4.09)	1006 (3.64)



#### Polling Station-Wise Winner, Runner up and 3rd Party Position - 2022



#### **Socio-Economic Amenities - Rural**

#### **Access to Education Facilities**

	Number of Villages (% of Population)							
Particulars	Available	Not Available		If Not Available Distance of Nearest Facility)				
			Α	В	С			
Govt. Primary School	13 (81)	5 (19)	1 (6)	2 (9)	0 (0)			
Private Primary School	1 (6)	17 (94)	2 (5)	0 (0)	0 (0)			
Govt. Middle School	5 (45)	13 (55)	1 (6)	7 (31)	0 (0)			
Private Middle School	2 (8)	16 (92)	3 (9)	0 (0)	0 (0)			
Govt. Secondary School	4 (42)	14 (58)	0 (0)	7 (27)	0 (0)			
Private Secondary School	2 (8)	16 (92)	4 (16)	1 (6)	0 (0)			
Govt. Senior Secondary School	0 (0)	18 (100)	0 (0)	0 (0)	1 (21)			
Private Senior Secondary School	0 (0)	18 (100)	5 (25)	8 (47)	4 (7)			
Govt. Arts and Science Degree College	0 (0)	18 (100)	3 (9)	1 (6)	1 (6)			
Private Arts and Science Degree College	0 (0)	18 (100)	0 (0)	6 (27)	7 (50)			
Govt. Engineering College	0 (0)	18 (100)	0 (0)	0 (0)	7 (38)			
Private Engineering College	0 (0)	18 (100)	0 (0)	0 (0)	11 (62)			
Govt. Medicine College	0 (0)	18 (100)	0 (0)	0 (0)	18 (100)			
Private Medicine College	0 (0)	18 (100)	0 (0)	0 (0)	0 (0)			
Govt. Management Institute	0 (0)	18 (100)	0 (0)	0 (0)	0 (0)			
Private Management Institute	0 (0)	18 (100)	0 (0)	0 (0)	18 (100)			
Govt. Polytechnic	0 (0)	18 (100)	0 (0)	1 (4)	11 (56)			
Private Polytechnic	0 (0)	18 (100)	0 (0)	0 (0)	6 (40)			
Govt. Vocational Training School/ITI	0 (0)	18 (100)	0 (0)	1 (4)	17 (96)			
Private Vocational Training School/ITI	0 (0)	18 (100)	0 (0)	0 (0)	0 (0)			
Govt. Non Formal Training Centre	0 (0)	18 (100)	0 (0)	0 (0)	18 (100)			
Private Non Formal Training Centre	0 (0)	18 (100)	0 (0)	0 (0)	0 (0)			
Govt. School For Disabled	0 (0)	18 (100)	0 (0)	0 (0)	0 (0)			
Private School For Disabled	0 (0)	18 (100)	0 (0)	0 (0)	18 (100)			
Government Others	0 (0)	18 (100)	0 (0)	0 (0)	0 (0)			
Private Others	0 (0)	18 (100)	0 (0)	0 (0)	0 (0)			

Note : Distance A : Less than 5 km; B : Between 5-10 km; C : 10+ km.; Source : Data Analysis is based on 2011 Census.



#### DISCLAIMER

The Terms of Use and Disclaimer of Datanet India Private Limited (hereinafter referred to as "Datanet") for use of this analysis report of **Quepem Assembly Constituency (Quepem Vidhan Sabha)** :-

- 1. **Assembly Factbook**<sup>™</sup> is a Registered Trade Mark owned by Datanet.
- 2. All the maps are sketched and graphical representation only and have not been drawn to the scale and also not to represent the actual geographical area or boundary of the unit.
- 3. The data for the aforesaid analysis is based on authentic sources and has been culled from the various publications of Census, CSO and NSSO for district and block level data, various central and state government departments, Central & State Elections Commissions and the concerned Returning Officers' releases, Electoral Rolls, Election results and allied publications, internal assessment, surveys, estimates and analysis. Therefore, certain adjustment of data at micro level may have been done to arrive closer to the macro data.
- 4. Data have been provided on an "As Is" and "As AVAILABLE" basis
- 5. The colours shown in the maps or diagram and charts of a particular party, alliance or AC are indicative and do not represent them.
- 6. This publication which includes maps, sheets, graphs and data would be the property under copyright of Datanet only. The user may use these for its internal study, analysis and research purposes. It's public display, re-selling or any commercial uses by the user are not allowed.
- 7. Datanet has taken due care and caution in compilation and processing of data and allied information, but does not guarantee the accuracy, adequacy or completeness of any information/analysis and will be not responsible for any errors or omissions or for the results obtained from the use of such information/analysis.
- 8. All the contents for the publication have been culled from various authentic sources and Datanet reasonably believes such sources to be reliable, but does not make any representations, express or implied as to the accuracy or fitness of use of such information. The information or contents of the information/analysis do not constitute advice and should not be relied upon in making (or refraining from making) any decision. Any reliance placed upon the information provided by Datanet is the sole responsibility and strictly at the user's risk.
- 9. In no event will Datanet be liable for any damages (including, without limitation, damages for loss of business projects, or loss of profits) arising in contract, tort or otherwise from the use of or inability to use any of its contents, or from any action taken (or refrained from being taken) as a result of using the analysis or any of its contents. Datanet its directors, owners, editors, officials, employees, distributor and agents or any associate will not be liable for any errors in the information contained or any consequences arising from the use of the contents of the provided information/analysis.
- 10. If any provision of these terms and conditions is held invalid or illegal or unenforceable for any reason by any court of competent jurisdiction, such provision shall be severed and the remainder of provisions of the terms and conditions shall continue in full force and effect as if the Term of Use had been executed with the invalid, illegal or unenforceable provision eliminated.
- 11. If there are any discrepancies in the information provided, please bring it to attention of Datanet for suitable rectification measures.

### **Buy Online This Complete Book At**

### **Datanet India eBooks Store**

#### www.indiastatpublications.com

or go directly at

http://www.indiastatpublications.com/ Assembly\_factbook/Goa/South\_Goa/ Quepem

## Indiastatelections

