

# Gujarat **Assembly Factbook**<sup>™</sup> Bhavnagar West Assembly Constituency



Key Electoral Data of Bhavnagar West Assembly Constituency (Vidhan Sabha)

(i) indiastat publications

# Gujarat Assembly Factbook<sup>™</sup> Bhavnagar West Assembly Constituency



Bhavnagar West Vidhan Sabha

#### **Editor & Director**

Dr. R.K. Thukral

#### **Research Editor**

Dr. Shafeeq Rahman

#### Compiled, Researched and Published by

Datanet India Pvt. Ltd.

D-100, 1st Floor, Okhla Industrial Area, Phase-I, New Delhi- 110020. Ph.: 91-11- 43580781-84 Email : support@indiastatpublications.com Website : www.indiastatelections.com

#### **Online Book Store :**

www.indiastatpublications.com

Report No. : AFB/GJ-105-0125

**ISBN**: 978-93-5802-383-1

First Edition : January, 2018

#### Eighth Updated Edition : January, 2025

Price : Rs. 11500/-

US\$ 310

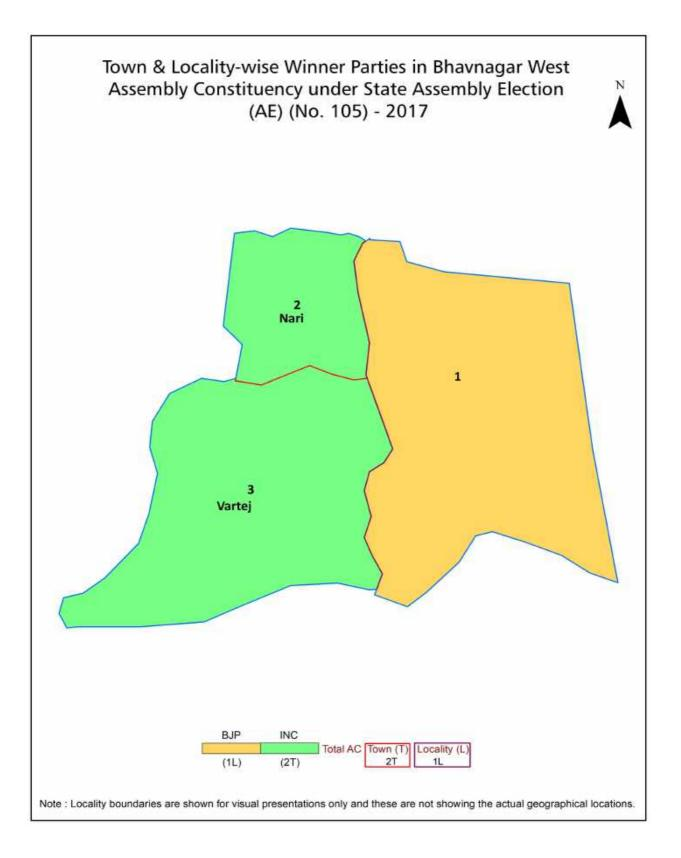
#### © Datanet India Pvt. Ltd.

All rights reserved. No part of this book may be reproduced, stored in a retrieval system or transmitted in any form or by any means, mechanical photocopying, photographing, scanning, recording or otherwise without the prior written permission of the publisher. Please refer to Disclaimer at page no. 177 for the use of this publication.

Printed in India

No.	Particulars	Page No.
1	Introduction Assembly Constituency - (Vidhan Sabha) at a Glance   Features of Assembly as per Delimitation Commission of India (2008)	1-2
2	Location and Political Maps Location Map   Boundaries of Assembly Constituency - (Vidhan Sabha) in District   Boundaries of Assembly Constituency under Parliamentary Constituency - (Lok Sabha)   Town & Locality-wise Winner Parties- 2024, 2022, 2019, 2017, 2014, 2012 and 2009	3-11
3	Administrative Setup (2011) District   Sub-district   Towns   Villages   Inhabited Villages   Uninhabited Villages   Village Panchayat   Intermediate Panchayat	12
4	<b>Demographics (2011)</b> Population   Households   Rural/Urban Population   Towns by Population Size   Sex Ratio (Total & 0-6 Years)   Religious Population   Social Population   Literacy Rate	13-14
5	<b>Electoral Features</b> Important Dates of Last Elections Held   Electors by Gender   Service Electors   Voters   Voters Turnout   Polling Stations & Average Number of Electors per Polling Station   Electors by Age Group   Present Elected Representatives	15-20
6	Historical Summary Election Results Vote Share of Major Parties   Winning Margin (Number & Percentage)   Polarity of Parties   Summary Result of Assembly Segment of Parliamentary Elections 2024, 2019, 2014 and 2009   Summary Result of Assembly Elections 2022, 2017 and 2012	21-30
7	Polling Station Level Election Results Name and Number of Polling Station 2024, 2022, 2019, 2017, 2014, 2012 and 2009   Polling Station-wise Electors, Voters & Voters Turnout 2024, 2022, 2019, 2017, 2014, 2012 and 2009   Polling Station wise Elections Results 2024, 2022, 2019, 2017, 2014, 2012 and 2009	31-172
8	Share of Assembly Constituency Share of Assembly Constituency - (Vidhan Sabha) in State, District and Parliamentary Constituency - (Lok Sabha)	173
9	Abbreviation & Sources	175-176
10	Disclaimer	177

#### Location & Political Map



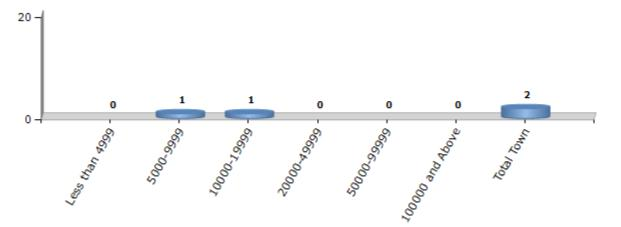


#### **Demographics**

#### Number of Towns by Population Size - 2011

Less than	5000-9999	10000-	20000-	50000-	100000 and	Total
4999		19999	49999	99999	Above	Town
0	1	1	0	0	0	2

#### Number of Towns by Population Size - 2011



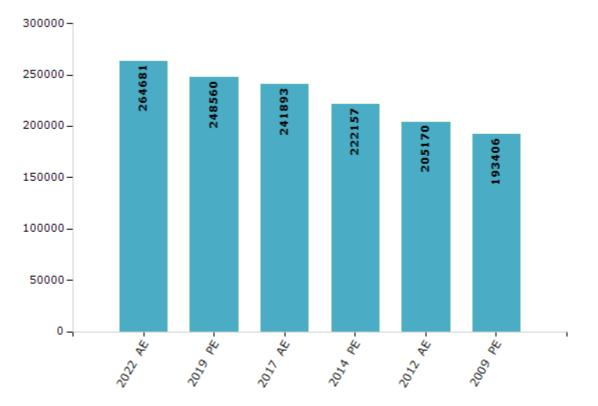


#### **Electoral Features**

#### **Electors by Male & Female**

Year	Male	Female	Others	Total	Year	Male	Female	Others	Total
2022 AE	137566	127089	26	264681	1998 AE	-	-	-	-
2019 PE	129439	119094	27	248560	1995 AE	-	-	-	-
2017 AE	126012	115855	26	241893	1990 AE	-	-	-	-
2014 PE	116458	105679	20	222157	1985 AE	-	-	-	-
2012 AE	108130	97033	7	205170	1980 AE	-	-	-	-
2009 PE	100867	92539	-	193406	1975 AE	-	-	-	-
2007 AE	-	-	-	-	1972 AE	-	-	-	-
2004 PE	-	-	-	-	1967 AE	-	-	-	-
2002 AE	-	-	-	-	1962 AE	-	-	-	-
1999 PE	-	-	-	-					

Number of Electors



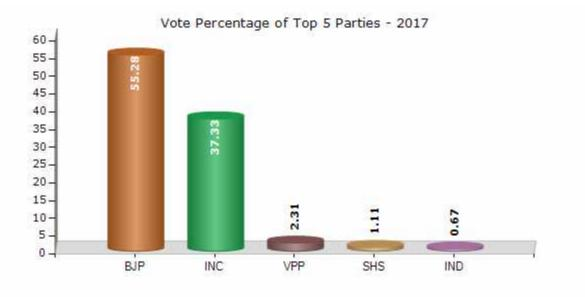
#### Note : AE : Assembly Election, PE : Assembly Segment of Parliamentary Election



#### **Historical Summary Election Results**

#### **Summary Result of Assembly Election - 2017**

Candidate Name	Party	Votes	Votes %
Jitendrabhai Savajibhai Vaghani (Jitu Vaghani)	BJP	83701	55.28
Gohil Dilipsinh Ajitsinh	INC	56516	37.33
Dharamashibhai Ramjibhai Dhapa	VPP	3501	2.31
Makawana Sanjaybhai Maganbhai	SHS	1674	1.11
Pankajbhai Mohanbhai Sandish	IND	1010	0.67
Rathod Dineshbhai Lakhabhai	BSP	774	0.51
Pathan Vajirkhan Mohabbatkhan	IND	380	0.25
Dharaiya Nareshbhai Khimajibhai	IND	305	0.2
Gori Sadik A.Satarbhai	IND	215	0.14
Vegad Nathabhai Bachubhai	RAJPA	140	0.09
	NOTA	3190	2.11



## indiastatelections



#### **Polling Station Level Election Results**

#### Number and Name of Polling Stations (PS) (2022)

Number of Polling Stations	Name of Polling Stations
1	Nari Gam Kanya Shala, Nari -1, Nari -2, Nari
2	Nari Gam Kanya Shala, East Side Room, Nari -1, Nari -2, Nari
3	A.K.Moradiya High School, Central Room 4, Nari, Nari
4	New Primary School, South Side Room, New Building, Near Bus Stop, Nari
5	Old Primary School, Nari, Nari
6	Old Primary School, Nari, Nari
7	New Primary School, North Side Room, New Building, Near Bus Stop, Nari
8	New Primary School, Principle Room, New Building, Near Bus Stop, Nari
9	Ambawadi Primary School, West Side Hole Room, Vartej (Ct)
10	Taluka Shala No. 1, East Side Room, Vartej, Vartej (Ct)
11	Taluka Shala No. 1, Middle Room, Vartej, Vartej (Ct)
12	Girls School, North Side Building,Room No-2, Vartej, Vartej (Ct)
13	Girls School, North Side Building, Room No-3, Vartej, Vartej (Ct)
14	Girls School, Prayer Hall, Vartej, Vartej (Ct)
15	Girls School, Crc Room, Vartej, Vartej (Ct)
16	M.G.M. High School, Std 9 B Room, New Building, Vartej (Ct)
17	M.G.M. High School, New Building, Vartej (Ct)
18	M.G.M. High School, New Building, Vartej (Ct)
19	Rottery Club, Near Ghogha Circle., Bhavnagar
20	Mahalaxmi Girls High School, Room No1, Near Dawn, Bhavnagar
21	Mahalaxmi Girls High School, Room No 3, Near Dawn, Bhavnagar

Number of Polling Stations	Name of Polling Stations
22	Vrajvihar Hall Shree Ghoghari Dasa Disavad Vanik Gyantini Wadi, Room No 2, Ghogha Circle To Golibar Road Ghogha Circle Bhavnagar, Bhavnagar
23	Vrajvihar Hall Shree Ghoghari Dasa Disavad Vanik Gyantini Wadi, Room No 1, Ghogha Circle To Golibar Road Ghogha Circle Bhavnagar, Bhavnagar
24	Sheth H.J. Law, Room No-1, Sardarnagar,, Bhavnagar
25	Sheth H.J. Law, Room No- 2, Sardarnagar,, Bhavnagar
26	Dipak Hall, Sanskar Mandal, Bhavnagar
27	Dakshinamurti High School, Parimal Chowk, Bhavnagar, Bhavnagar
28	Dakshinamurti High School, Parimal Chowk, Bhavnagar, Bhavnagar
29	Dr. Apj Abdul Kalam Primary School No 51 New Building, Room No 4, Nari Road Kumbharwada Bhavnagar, Bhavnagar
30	Brahmshree Vasisht Primary School 2, Kumbharwada Circle, Bhavnagar
31	Brahmshree Vasisht Primary School 2, Kumbharwada Circle, Bhavnagar
32	Brahmshree Vasisht Primary School 2, Principal Room School No 1, Kumbharwada Circle, Bhavnagar
33	Shree Chankaya Primary School No 4, Room No-1, Kumbharwada, Nari Road Near Shitlama Temple, Bhavnagar
34	Shree Chankaya Primary School No 4, Room No-2, Kumbharwada, Nari Road Near Shitlama Temple, Bhavnagar
35	Shree Chankaya Primary School No 4, Principle Room, Kumbharwada, Nari Road Near Shitlama Temple, Bhavnagar
36	Shree Chankya Primary School 3 Old Building, Room No 4, Banubai Wadi, Kumbharwada, Bhavnagar
37	Shree Chankya Primary School 3 Old Building, Room No 3, Banubai Wadi, Kumbharwada, Bhavnagar
38	Shree Kasturba Mohandas Gandhi Primary School No.48, New Milni Chali, Kumbharwada, Bhavnagar
39	Shree Kasturba Mohandas Gandhi Primary School No.48, Room No 5, New Milni Chali, Kumbharwada, Bhavnagar
40	Shree Kasturba Mohandas Gandhi Primary School No.48, New Milni Chali, Kumbharwada, Bhavnagar
41	Brahmshree Vasisht Primary School 2, Room No 2, Kumbharwada Circle, Bhavnagar
42	Desai Sai Ditarni Wadi, North West Side Room, Matwa Chowk, Bhavnagar

Contd....





#### **Polling Station Level Election Results**

#### Polling Station-wise Votes Secured by Overall Top Five Parties in Bhavnagar West Assembly in Assembly Election (AE) under Bhavnagar Parliamentary Constituency in Gujarat (2022)

Number of Polling Station	Winner - Jitendrabhai Savajibhai Vaghani (Jitu Vaghani) (BJP)	Runner-up - Kishorsinh Kumbhaji bhai Gohil (K. K. Gohil) (INC)	3rd - Rajenbhai Shankarbhai Solanki (Raju Solanki) (AAP)	4th - Solanki Savitaben Ramesh bhai (IND)	5th - Dineshbhai Lakhabhai Rathod (BSP)	ΝΟΤΑ	Other	Total Votes Secured
36	468	32	187	9	5	10	41	752
37	589	99	167	9	7	7	54	932
38	200	441	142	3	2	8	22	818
39	112	521	152	2	1	20	23	831
40	230	444	158	3	4	20	17	876
41	136	397	389	3	19	18	23	985
42	174	351	90	1	1	7	14	638
43	65	356	136	0	0	11	19	587
44	299	189	76	3	2	8	13	590
45	149	553	104	3	1	5	12	827
46	277	318	130	2	1	14	11	753
47	364	175	124	17	2	17	28	727
48	143	367	256	14	16	16	18	830
49	327	363	134	1	1	9	5	840
50	46	630	110	0	1	6	8	801
51	47	507	167	0	0	6	12	739
52	76	492	132	2	2	6	15	725
53	462	42	164	3	1	12	20	704
54	94	612	143	2	3	10	14	878
55 56	57	427	122	1	1	6	10	624
57	220 602	447 63	131 59	2	1	10 18	9 8	820 754
58	416	44	200	2	1	8	19	690
59	288	54	200	1	1	19	19	392
60	460	68	81	1	2	19	9	635
61	244	418	178	0	0	12	19	871
62	59	285	148	2	23	16	10	543
63	64	212	104	0	19	13	9	420
64	76	356	126	1	5	10	17	591
65	325	271	108	4	13	13	22	756
66	142	449	161	1	3	11	12	779
67	486	45	237	5	6	16	42	837
68	100	519	130	4	29	10	.2	801
69	574	83	180	5	3	9	23	877
70	129	178	127	0	3	7	15	459

Contd....

#### **Polling Station Level Election Results**

#### Winner, Runner-up and 3rd Party Position & Winning Margin According to Polling Stations in Bhavnagar West Assembly in Assembly Election (AE) under Bhavnagar Parliamentary **Constituency in Gujarat (2022)**

Polling Station Number	Winner Party	Winner Votes (%)	Runner- up Party	Runner- up Votes (%)	Winning Margin Votes (%)	Third Party	Third Party Votes (%)	Other Votes (%)
71	INC	216 (36.42)	BJP	179 (30.19)	37 (6.23)	AAP	155 (26.14)	43 (7.25)
72	BJP	557 (69.8)	AAP	108 (13.53)	449 (56.27)	INC	99 (12.41)	34 (4.26)
73	BJP	472 (57.84)	AAP	191 (23.41)	281 (34.43)	INC	96 (11.76)	57 (6.99)
74	BJP	440 (64.05)	AAP	130 (18.92)	310 (45.13)	INC	52 (7.57)	65 (9.46)
75	BJP	396 (47.6)	AAP	363 (43.63)	33 (3.97)	INC	30 (3.61)	43 (5.17)
76	BJP	482 (45.9)	AAP	461 (43.9)	21 (2)	INC	65 (6.19)	42 (4)
77	BJP	383 (48.54)	AAP	326 (41.32)	57 (7.22)	INC	33 (4.18)	47 (5.96)
78	BJP	346 (49.15)	AAP	254 (36.08)	92 (13.07)	INC	68 (9.66)	36 (5.11)
79	BJP	401 (58.12)	AAP	206 (29.86)	195 (28.26)	INC	37 (5.36)	46 (6.67)
80	INC	491 (68.77)	AAP	97 (13.59)	394 (55.18)	BJP	86 (12.04)	40 (5.6)
81	INC	435 (64.54)	BJP	116 (17.21)	319 (47.33)	AAP	98 (14.54)	25 (3.71)
82	INC	654 (72.35)	AAP	103 (11.39)	551 (60.96)	BJP	101 (11.17)	46 (5.09)
83	INC	310 (36.73)	BJP	292 (34.6)	18 (2.13)	AAP	154 (18.25)	88 (10.43)
84	BJP	447 (58.2)	INC	181 (23.57)	266 (34.63)	AAP	111 (14.45)	29 (3.78)
85	INC	385 (42.59)	BJP	369 (40.82)	16 (1.77)	AAP	90 (9.96)	60 (6.64)
86	BJP	263 (36.94)	INC	230 (32.3)	33 (4.64)	AAP	123 (17.28)	96 (13.48)
87	BJP	340 (47.75)	AAP	167 (23.46)	173 (24.29)	INC	147 (20.65)	58 (8.15)
88	BJP	456 (61.96)	AAP	163 (22.15)	293 (39.81)	INC	87 (11.82)	30 (4.08)
89	BJP	356 (65.08)	AAP	136 (24.86)	220 (40.22)	INC	34 (6.22)	21 (3.84)
90	BJP	548 (69.63)	AAP	144 (18.3)	404 (51.33)	INC	66 (8.39)	29 (3.68)
91	BJP	408 (55.21)	AAP	212 (28.69)	196 (26.52)	INC	89 (12.04)	30 (4.06)
92	BJP	302 (51.45)	AAP	185 (31.52)	117 (19.93)	INC	67 (11.41)	33 (5.62)
93	AAP	187 (49.34)	BJP	126 (33.25)	61 (16.09)	INC	52 (13.72)	14 (3.69)
94	INC	455 (78.18)	BJP	95 (16.32)	360 (61.86)	AAP	20 (3.44)	12 (2.06)
95	INC	366 (73.35)	BJP	112 (22.44)	254 (50.91)	AAP	6 (1.2)	15 (3.01)
96	BJP	316 (56.73)	INC	194 (34.83)	122 (21.9)	AAP	35 (6.28)	12 (2.15)
97	INC	333 (53.03)	BJP	235 (37.42)	98 (15.61)	AAP	49 (7.8)	11 (1.75)
98	BJP	388 (65.21)	AAP	114 (19.16)	274 (46.05)	INC	73 (12.27)	20 (3.36)
99	BJP	470 (80.2)	AAP	64 (10.92)	406 (69.28)	INC	36 (6.14)	16 (2.73)
100	BJP	387 (62.32)	AAP	136 (21.9)	251 (40.42)	INC	42 (6.76)	56 (9.02)
101	BJP	391 (53.49)	AAP	172 (23.53)	219 (29.96)	INC	128 (17.51)	40 (5.47)
102	BJP	421 (76.13)	AAP	82 (14.83)	339 (61.3)	INC	41 (7.41)	9 (1.63)
103	BJP	277 (54.96)	INC	177 (35.12)	100 (19.84)	AAP	39 (7.74)	11 (2.18)
104	BJP	476 (82.07)	AAP	62 (10.69)	414 (71.38)	INC	26 (4.48)	16 (2.76)
105	BJP	143 (44.14)	INC	82 (25.31)	61 (18.83)	AAP	77 (23.77)	22 (6.79)

Contd....





#### DISCLAIMER

The Terms of Use and Disclaimer of Datanet India Private Limited (hereinafter referred to as "Datanet") for use of this analysis report of **Bhavnagar West Assembly Constituency (Bhavnagar West Vidhan Sabha)** :-

- 1. **Assembly Factbook**<sup>™</sup> is a Registered Trade Mark owned by Datanet.
- 2. All the maps are sketched and graphical representation only and have not been drawn to the scale and also not to represent the actual geographical area or boundary of the unit.
- 3. The data for the aforesaid analysis is based on authentic sources and has been culled from the various publications of Census, CSO and NSSO for district and block level data, various central and state government departments, Central & State Elections Commissions and the concerned Returning Officers' releases, Electoral Rolls, Election results and allied publications, internal assessment, surveys, estimates and analysis. Therefore, certain adjustment of data at micro level may have been done to arrive closer to the macro data.
- 4. Data have been provided on an "As Is" and "As AVAILABLE" basis
- 5. The colours shown in the maps or diagram and charts of a particular party, alliance or AC are indicative and do not represent them.
- 6. This publication which includes maps, sheets, graphs and data would be the property under copyright of Datanet only. The user may use these for its internal study, analysis and research purposes. It's public display, re-selling or any commercial uses by the user are not allowed.
- 7. Datanet has taken due care and caution in compilation and processing of data and allied information, but does not guarantee the accuracy, adequacy or completeness of any information/analysis and will be not responsible for any errors or omissions or for the results obtained from the use of such information/analysis.
- 8. All the contents for the publication have been culled from various authentic sources and Datanet reasonably believes such sources to be reliable, but does not make any representations, express or implied as to the accuracy or fitness of use of such information. The information or contents of the information/analysis do not constitute advice and should not be relied upon in making (or refraining from making) any decision. Any reliance placed upon the information provided by Datanet is the sole responsibility and strictly at the user's risk.
- 9. In no event will Datanet be liable for any damages (including, without limitation, damages for loss of business projects, or loss of profits) arising in contract, tort or otherwise from the use of or inability to use any of its contents, or from any action taken (or refrained from being taken) as a result of using the analysis or any of its contents. Datanet its directors, owners, editors, officials, employees, distributor and agents or any associate will not be liable for any errors in the information contained or any consequences arising from the use of the contents of the provided information/analysis.
- 10. If any provision of these terms and conditions is held invalid or illegal or unenforceable for any reason by any court of competent jurisdiction, such provision shall be severed and the remainder of provisions of the terms and conditions shall continue in full force and effect as if the Term of Use had been executed with the invalid, illegal or unenforceable provision eliminated.
- 11. If there are any discrepancies in the information provided, please bring it to attention of Datanet for suitable rectification measures.

## **Buy Online This Complete Book At**

## **Datanet India eBooks Store**

### www.indiastatpublications.com

or go directly at

http://www.indiastatpublications.com/ Assembly\_factbook/Gujarat/Bhavnagar/ Bhavnagar\_West

# indiastatelections

