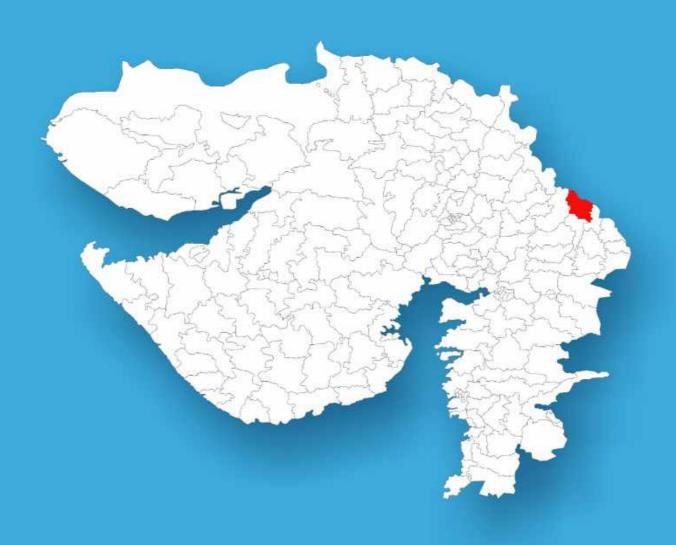


Gujarat Assembly Factbook[™]

Santrampur Assembly Constituency



Key Electoral Data of Santrampur Assembly Constituency (Vidhan Sabha)



Gujarat Assembly Factbook™

Santrampur Assembly Constituency



Santrampur Vidhan Sabha

Editor & Director

Dr. R.K. Thukral

Research Editor

Dr. Shafeeq Rahman

Compiled, Researched and Published by

Datanet India Pvt. Ltd.

D-100, 1st Floor, Okhla Industrial Area, Phase-I, New Delhi- 110020.

Ph.: 91-11- 43580781-84

Email: support@indiastatpublications.com Website: www.indiastatelections.com

Online Book Store:

www.indiastatpublications.com

Report No.: AFB/GJ-123-0125

ISBN: 978-93-5905-311-0

First Edition: January, 2018

Eighth Updated Edition: January, 2025

Price: Rs. 11500/-

US\$ 310

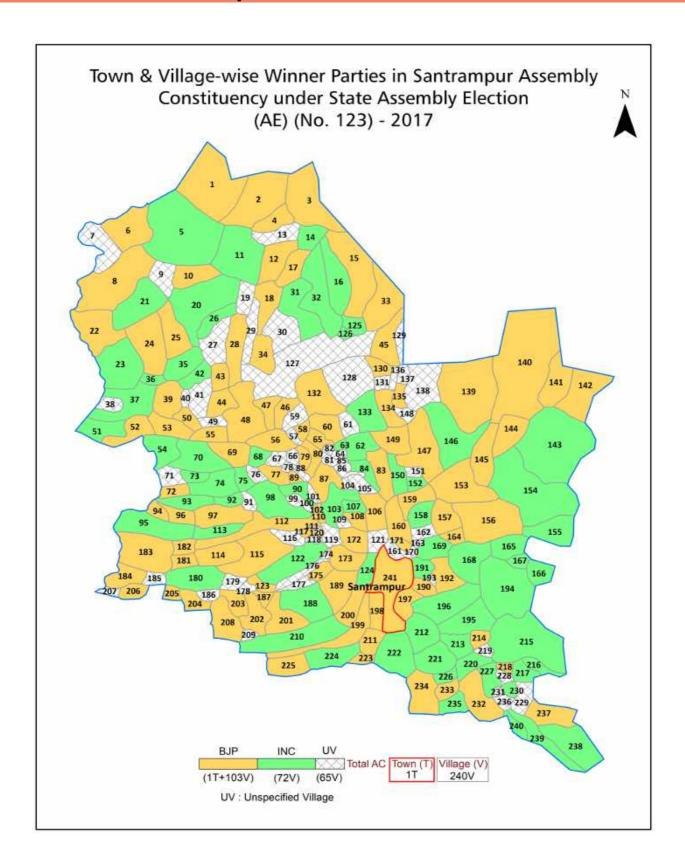
© Datanet India Pvt. Ltd.

All rights reserved. No part of this book may be reproduced, stored in a retrieval system or transmitted in any form or by any means, mechanical photocopying, photographing, scanning, recording or otherwise without the prior written permission of the publisher. Please refer to Disclaimer at page no. 239 for the use of this publication.

Printed in India

No.	Particulars	Page No.					
1	Introduction Assembly Constituency - (Vidhan Sabha) at a Glance Features of Assembly as per Delimitation Commission of India (2008)	1-2					
	Location and Political Maps						
2	Location Map Boundaries of Assembly Constituency - (Vidhan Sabha) in District Boundaries of Assembly Constituency under Parliamentary Constituency - (Lok Sabha) Town & Village-wise Winner Parties- 2024, 2022, 2019, 2017, 2014, 2012 and 2009						
	Administrative Setup (2011)						
3	District Sub-district Towns Villages Inhabited Villages Uninhabited Villages Village Panchayat Intermediate Panchayat	12-23					
	Demographics (2011)						
4	Population Households Rural/Urban Population Towns and Villages by Population Size Sex Ratio (Total & 0-6 Years) Religious Population Social Population Literacy Rate	24-25					
	Electoral Features						
5	Important Dates of Last Elections Held Electors by Gender Service Electors Voters Voters Turnout Polling Stations & Average Number of Electors per Polling Station Electors by Age Group Present Elected Representatives	26-31					
	Historical Summary Election Results						
6	Vote Share of Major Parties Winning Margin (Number & Percentage) Polarity of Parties Summary Result of Assembly Segment of Parliamentary Elections 2024, 2019, 2014, 2009, 2004 and 1999 Summary Result of Assembly Elections 2022, 2017, 2012, 2007, 2002, 1998, 1995, 1990, 1985, 1980, 1975, 1972, 1967 and 1962	32-54					
	Polling Station Level Election Results						
7	Name and Number of Polling Station 2024, 2022, 2019, 2017, 2014, 2012 and 2009 Polling Station-wise Electors, Voters & Voters Turnout 2024, 2022, 2019, 2017, 2014, 2012 and 2009 Polling Station wise Elections Results 2024, 2022, 2019, 2017, 2014, 2012 and 2009	55-218					
	Share of Assembly Constituency						
8	Share of Assembly Constituency - (Vidhan Sabha) in State, District and Parliamentary Constituency - (Lok Sabha)	219					
	Socio-Economic Amenities (2011)						
9	Access to Administrative Units Agricultural, Manufacturing and Industrial Commodities Demographic Indicators Education Health & Manpower Drinking Water Supply Sanitation Entertainment and Recreations Infrastructure Power Food Allocation Distribution and Marketing of Agriculture Commodities Infrastructure Transport and Road Infrastructure Communication Banking and Financial Services Land Use Irrigation Source	221-235					
10	Abbreviation & Sources	237-238					
11	Disclaimer	239					

Location & Political Map



Administrative Setup

List of Village Panchayat & Intermediate Panchayat (Block) Name - 2011

Village Name	Village Panchayat Name	Intermediate Panchayat Name
Agarwada	Velanwada	Kadana
Amboja	Sarsdi	Kadana
Amthani	Amthani	Kadana
Andarsing Na Muvada	Gothibda	Santrampur
Ankaliya	Ankaliya	Kadana
Anoppur	Kadana	Kadana
Antalwada	Bhagaliya	Kadana
Asivada	Vavia Muvada	Santrampur
Babrai	Surpur	Santrampur
Babrol	Babrol	Santrampur
Bachkaria (North)	Bachkaria (North)	Kadana
Balujina Muvada (Kadana)	Dadhaliya	Kadana
Barikota	Kanjara (Sant)	Santrampur
Bariyana Vanta	Limbhola	Kadana
Batakwada	Batakwada	Santrampur
Bavana Saliya	Movasa	Santrampur
Benada	Hirapur	Santrampur
Bhagaliya	Bhagaliya	Kadana
Bhamari	Bhamari	Santrampur
Bhana Simal	Bhana Simal	Santrampur
Bhandara	Bhandara	Santrampur
Bhavanpura	Gothib	Santrampur
Bhemani Vav	Bhemani Vav	Kadana
Bhenadra	Sangawada	Santrampur
Bhotva (East)	Gothib	Santrampur
Bhotva (West)	Nani Sarsan	Santrampur
Bhukhi	Kelamul	Kadana
Bhul	Bhul	Kadana
Bokannala	Bhagaliya	Kadana

Contd...

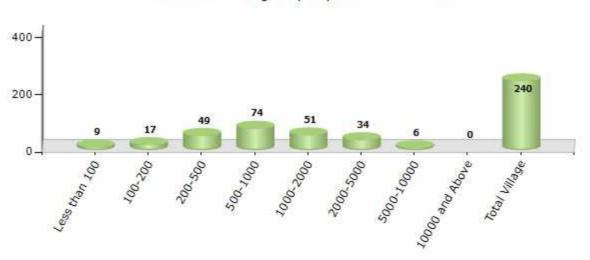


Demographics

Number of Villages by Population Size - 2011

Less than 100	100- 200	200- 500	500- 1000	1000- 2000	2000- 5000	5000- 10000	10000 and Above	Total Village
9	17	49	74	51	34	6	0	240

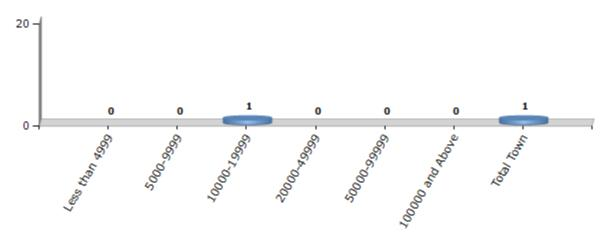




Number of Towns by Population Size - 2011

Less than	5000-9999	10000-	20000-	50000-	100000 and	Total
4999		19999	49999	99999	Above	Town
0	0	1	0	0	0	1

Number of Towns by Population Size - 2011



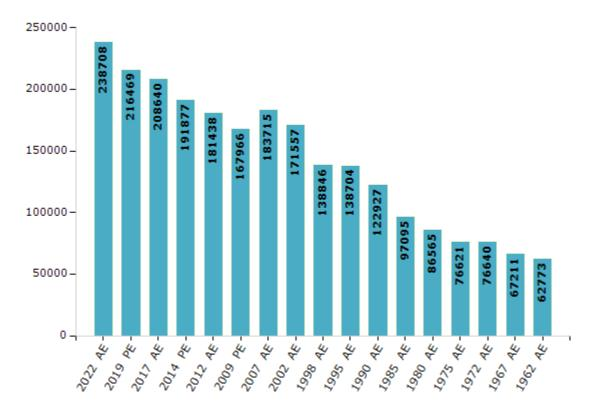
Electoral Features

Electors by Male & Female

Year	Male	Female	Others	Total
2022 AE	121697	117004	7	238708
2019 PE	111251	105214	4	216469
2017 AE	107397	101240	3	208640
2014 PE	99793	92084	0	191877
2012 AE	94478	86960	0	181438
2009 PE	87025	80941	-	167966
2007 AE	94928	88787	-	183715
2004 PE	-	-	-	-
2002 AE	88591	82966	-	171557
1999 PE	-	-	-	-

Year	Male	Female	Others	Total
1998 AE	71481	67365	-	138846
1995 AE	71396	67308	-	138704
1990 AE	63574	59353	-	122927
1985 AE	49051	48044	-	97095
1980 AE	43321	43244	-	86565
1975 AE	38719	37902	-	76621
1972 AE	39101	37539	-	76640
1967 AE	-	-	-	67211
1962 AE	-	-	-	62773

Number of Electors



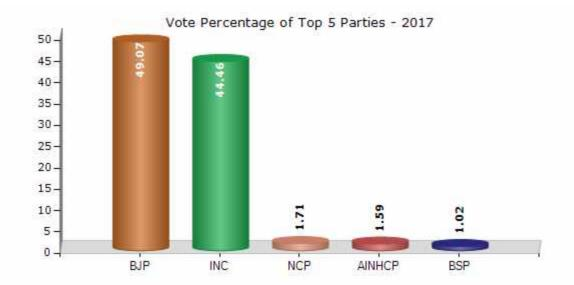
Note: AE: Assembly Election, PE: Assembly Segment of Parliamentary Election



Historical Summary Election Results

Summary Result of Assembly Election - 2017

Candidate Name	Party	Votes	Votes %
Dindor Kuberbhai Mansukhbhai	ВЈР	68362	49.07
Damor Gendalbhai Motibhai	INC	61938	44.46
Valavai Rajendrakumar Babalbhai (Raju Valavai)	NCP	2378	1.71
Vagadiya Yogeshbhai Masurbhai	AINHCP	2219	1.59
Bariya Ramabhai Kohyabhai	BSP	1416	1.02
	NOTA	3009	2.16



Polling Station Level Election Results

Number and Name of Polling Stations (PS) (2022)

Number of Polling Stations	Name of Polling Stations	Number of Polling Stations	Name of Polling Stations
1	Primary School, Left Side, Near Bus Stand, Ditvas	22	Primary School, West Side, Moti Rath, Moti Rath
2	Primary School, Right Side, Near Bus Stand, Ditvas	23	Primary School, Sarasadi, Sarsdi
3	Primary School, Navi Vasahat Block No.3, Navi Vasahat Ditwas Block No.3, Ditvas	24	Primary School, Karodiya Valu Faliya, Karodia (North)
4	Primary School, East Side, Karvai, Karvai	25	Primary School, Nani Rath, Nani Rath
5	Primary School, West Side, Karvai, Karvai	26	Primary School, Jambunala, Jambunala
6	Primary School, Right Side, Sarasva Uttar, Sarasva (North))	27	New Primary School, Relva
7	Primary School, Left Side, Sarasva Uttar, Sarasva (North))	28	Primary School, New Building In Prayer Room, Ghasvada, Ghaswada
8	Primary School, Dhansura Faliya, Sarasva Uttar, Sarasva (North))	29	Primary School, New Building In Office Room, Ghasvada, Ghaswada
9	Primary School, Nani Vareth, Sarasva (North))	30	Primary School, Nr.Principal Office, Dhingalvada, Dhingalwada
10	Primary School, Bhul, Bhul	31	Primary School, Nana Mirapur, Nana Mirapur
11	Primary School, Mota Padadra, Mota Padadara	32	Primary School, Jogan (Jetpur), Jogan (Jetpur)
12	Primary School, Tarkoni Nal, Tarkoni Nal	33	Primary School, Right Side, Zalasag, Zalasang
13	Primary School, Kharod, Kharod	34	Primary School, Left Side, Zalasag, Zalasang
14	Primary School, Godhar Uttar, Godhar (North)	35	Primary School, Kaliyari, Kaliyari
15	Primary School, Left Side, Moli Faliyu, Bachkaria (North)	36	Primary School, Kakri Mahudi, Kakri Mahudi
16	Primary School, North Side, Moli Faliyu, Bachkaria (North)	37	Primary School, Chhajali
17	Primary School, New Vasahat, Bachkaria (North)	38	Primary School, (Left Side) Room No.1, Talvada, Talwada
18	Primary School, Chora Faliya, Bachkaria (North)	39	Primary School, (Right Side) Room No.5, Talvada, Talwada
19	Primary School, Royaniya, Royaniya	40	Primary School, Left Side, Ankalia, Ankaliya
20	Primary School, Rathdabet, Rathadabat	41	Primary School, Right Side, Ankalia, Ankaliya
21	Primary School, East Side, Moti Rath, Moti Rath	42	Primary School, Padhara, Padhara

Contd....



Polling Station Level Election Results

Polling Station-wise Votes Secured by Overall Top Five Parties in Santrampur Assembly in Assembly Election (AE) under Dahod Parliamentary Constituency in Gujarat (2022)

Number of	Winner - Dr. Kuberbhai	Runner-up - Gendalbhai	3rd - Babubhai	4th - Parvatbhai				Total
Polling Station	Mansukhbhai Dindor (BJP)	Motibhai Damor (INC)	Hirabhai Damor (IND)	Akhamabhai Vagadiya (AAP)	Punjabhai Khant (BTJP)	NOTA	Other	Votes Secured
36	53	130	235	11	8	16	3	456
37	49	207	82	4	2	5	0	349
38	148	140	369	10	5	18	6	696
39	127	69	326	4	3	12	2	543
40	214	186	251	15	3	21	7	697
41	169	194	220	13	0	12	2	610
42	125	108	195	12	3	8	0	451
43	223	290	181	40	8	22	4	768
44	298	277	120	26	6	25	6	758
45	202	274	202	26	1	7	6	718
46	103	48	282	4	1	10	1	449
47	175	77	454	14	6	21	2	749
48	170	123	305	6	3	5	2	614
49	254	235	230	22	6	24	4	775
50	163	311	33	30	3	5	1	546
51	126	219	133	13	12	6	2	511
52	98	105	199	15	3	6	0	426
53	200	44	172	11	9	5	1	442
54	156	74	26	7	1	1	2	267
55	167	168	133	12	2	6	3	491
56	27	80	79	3	2	5	0	196
57	226	65	23	17	2	5	0	338
58	261	102	171	20	5	20	1	580
59	212	107	21	56	9	11	2	418
60	163	162	184	11	2	17	5	544
61	84	38	313	10	2	4	5	456
62	69	67	44	22	0	2	1	205
63	116	51	72	20	5	6	3	273
64	271	61	127	27	1	8	1	496
65	407	124	6	112	4	9	7	669
66	258	78	4	52	2	6	1	401
67	127	107	36	149	1	8	3	431
68	75	21	53	191	3	4	5	352
69	243	186	113	25	3	8	3	581
70	104	90	54	27	1	2	4	282

Contd....



Polling Station Level Election Results

Winner, Runner-up and 3rd Party Position & Winning Margin According to Polling Stations in Santrampur Assembly in Assembly Election (AE) under Dahod Parliamentary Constituency in Gujarat (2022)

Polling Station Number	Winner Party	Winner Votes (%)	Runner- up Party	Runner- up Votes (%)	Winning Margin Votes (%)	Third Party	Third Party Votes (%)	Other Votes (%)
71	ВЈР	130 (45.61)	INC	88 (30.88)	42 (14.73)	IND (BHD)	32 (11.23)	35 (12.28)
72	ВЈР	249 (63.85)	INC	62 (15.9)	187 (47.95)	AAP	58 (14.87)	21 (5.38)
73	IND (BHD)	351 (66.6)	ВЈР	83 (15.75)	268 (50.85)	INC	46 (8.73)	47 (8.92)
74	ВЈР	189 (44.89)	INC	138 (32.78)	51 (12.11)	AAP	38 (9.03)	56 (13.3)
75	ВЈР	229 (48.72)	INC	172 (36.6)	57 (12.12)	AAP	32 (6.81)	37 (7.87)
76	ВЈР	170 (50.3)	INC	106 (31.36)	64 (18.94)	AAP	31 (9.17)	31 (9.17)
77	INC	378 (50.33)	ВЈР	146 (19.44)	232 (30.89)	IND (BHD)	114 (15.18)	113 (15.05)
78	INC	221 (43.33)	ВЈР	147 (28.82)	74 (14.51)	IND (BHD)	119 (23.33)	23 (4.51)
79	INC	227 (39)	ВЈР	153 (26.29)	74 (12.71)	IND (BHD)	127 (21.82)	75 (12.89)
80	ВЈР	91 (30.33)	INC	85 (28.33)	6 (2)	IND (BHD)	75 (25)	49 (16.33)
81	INC	137 (46.28)	ВЈР	79 (26.69)	58 (19.59)	IND (BHD)	41 (13.85)	39 (13.18)
82	ВЈР	96 (33.22)	IND (BHD)	96 (33.22)	0 (0)	INC	69 (23.88)	28 (9.69)
83	ВЈР	221 (43.16)	INC	138 (26.95)	83 (16.21)	IND (BHD)	86 (16.8)	67 (13.09)
84	IND (BHD)	174 (43.5)	ВЈР	113 (28.25)	61 (15.25)	INC	75 (18.75)	38 (9.5)
85	ВЈР	166 (36.97)	AAP	127 (28.29)	39 (8.68)	IND (BHD)	72 (16.04)	84 (18.71)
86	IND (BHD)	195 (36.59)	INC	139 (26.08)	56 (10.51)	ВЈР	135 (25.33)	64 (12.01)
87	IND (BHD)	314 (43.19)	ВЈР	196 (26.96)	118 (16.23)	INC	119 (16.37)	98 (13.48)
88	IND (BHD)	366 (57.64)	INC	102 (16.06)	264 (41.58)	ВЈР	90 (14.17)	77 (12.13)
89	IND (BHD)	245 (51.47)	ВЈР	144 (30.25)	101 (21.22)	INC	46 (9.66)	41 (8.61)
90	IND (BHD)	351 (52)	ВЈР	185 (27.41)	166 (24.59)	INC	91 (13.48)	48 (7.11)
91	ВЈР	151 (43.14)	INC	99 (28.29)	52 (14.85)	IND (BHD)	59 (16.86)	41 (11.71)
92	ВЈР	176 (51.46)	INC	79 (23.1)	97 (28.36)	IND (BHD)	46 (13.45)	41 (11.99)
93	IND (BHD)	169 (39.67)	INC	116 (27.23)	53 (12.44)	ВЈР	67 (15.73)	74 (17.37)
94	IND (BHD)	237 (42.86)	ВЈР	187 (33.82)	50 (9.04)	INC	91 (16.46)	38 (6.87)
95	IND (BHD)	225 (51.84)	ВЈР	86 (19.82)	139 (32.02)	AAP	63 (14.52)	60 (13.82)
96	IND (BHD)	185 (46.25)	INC	122 (30.5)	63 (15.75)	ВЈР	55 (13.75)	38 (9.5)
97	ВЈР	127 (38.37)	INC	123 (37.16)	4 (1.21)	IND (BHD)	44 (13.29)	37 (11.18)
98	IND (BHD)	254 (44.96)	ВЈР	162 (28.67)	92 (16.29)	INC	119 (21.06)	30 (5.31)
99	ВЈР	92 (41.82)	INC	73 (33.18)	19 (8.64)	IND (BHD)	37 (16.82)	18 (8.18)
100	IND (BHD)	574 (80.73)	ВЈР	93 (13.08)	481 (67.65)	INC	25 (3.52)	19 (2.67)
101	IND (BHD)	248 (42.69)	ВЈР	163 (28.06)	85 (14.63)	INC	125 (21.51)	45 (7.75)
102	INC	119 (38.89)	ВЈР	107 (34.97)	12 (3.92)	IND (BHD)	63 (20.59)	17 (5.56)
103	ВЈР	227 (44.69)	INC	157 (30.91)	70 (13.78)	AAP	56 (11.02)	68 (13.39)
104	ВЈР	185 (49.33)	INC	109 (29.07)	76 (20.26)	IND (BHD)	49 (13.07)	32 (8.53)
105	IND (BHD)	214 (48.2)	ВЈР	108 (24.32)	106 (23.88)	INC	60 (13.51)	62 (13.96)

Contd....



Socio-Economic Amenities - Rural

Access to Education Facilities

Number of Villages (% of Population)							
Particulars	Available	Not Available		If Not Available (Distance of Nearest Facility)			
			A	В	С		
Govt. Primary School	218 (97)	22 (3)	15 (2)	5 (0)	2 (1)		
Private Primary School	7 (7)	233 (93)	0 (0)	0 (0)	0 (0)		
Govt. Middle School	0 (0)	240 (100)	0 (0)	0 (0)	0 (0)		
Private Middle School	0 (0)	240 (100)	0 (0)	0 (0)	0 (0)		
Govt. Secondary School	41 (38)	199 (62)	71 (17)	61 (15)	51 (19)		
Private Secondary School	31 (29)	209 (71)	2 (1)	0 (0)	0 (0)		
Govt. Senior Secondary School	25 (18)	215 (82)	47 (16)	50 (24)	109 (39)		
Private Senior Secondary School	10 (10)	230 (90)	4 (1)	0 (0)	0 (0)		
Govt. Arts and Science Degree College	2 (2)	238 (98)	22 (4)	44 (11)	76 (30)		
Private Arts and Science Degree College	0 (0)	240 (100)	1 (1)	1 (0)	94 (51)		
Govt. Engineering College	0 (0)	240 (100)	0 (0)	1 (0)	217 (85)		
Private Engineering College	0 (0)	240 (100)	0 (0)	0 (0)	22 (14)		
Govt. Medicine College	0 (0)	240 (100)	0 (0)	1 (0)	106 (55)		
Private Medicine College	0 (0)	240 (100)	0 (0)	0 (0)	133 (45)		
Govt. Management Institute	0 (0)	240 (100)	0 (0)	0 (0)	1 (1)		
Private Management Institute	0 (0)	240 (100)	0 (0)	1 (0)	238 (99)		
Govt. Polytechnic	0 (0)	240 (100)	0 (0)	2 (1)	232 (96)		
Private Polytechnic	0 (0)	240 (100)	0 (0)	0 (0)	6 (3)		
Govt. Vocational Training School/ITI	1 (1)	239 (99)	33 (9)	63 (24)	140 (63)		
Private Vocational Training School/ITI	2 (3)	238 (97)	0 (0)	0 (0)	1 (0)		
Govt. Non Formal Training Centre	0 (0)	240 (100)	0 (0)	7 (2)	233 (98)		
Private Non Formal Training Centre	0 (0)	240 (100)	0 (0)	0 (0)	0 (0)		
Govt. School For Disabled	0 (0)	240 (100)	0 (0)	1 (0)	239 (100)		
Private School For Disabled	0 (0)	240 (100)	0 (0)	0 (0)	0 (0)		
Government Others	0 (0)	240 (100)	0 (0)	0 (0)	0 (0)		
Private Others	0 (0)	240 (100)	0 (0)	0 (0)	0 (0)		

Note : Distance A : Less than 5 km; B : Between 5-10 km; C : 10+ km.; Source : Data Analysis is based on 2011 Census.



DISCLAIMER

The Terms of Use and Disclaimer of Datanet India Private Limited (hereinafter referred to as "Datanet") for use of this analysis report of **Santrampur Assembly Constituency (Santrampur Vidhan Sabha)**:-

- Assembly Factbook™ is a Registered Trade Mark owned by Datanet.
- 2. All the maps are sketched and graphical representation only and have not been drawn to the scale and also not to represent the actual geographical area or boundary of the unit.
- 3. The data for the aforesaid analysis is based on authentic sources and has been culled from the various publications of Census, CSO and NSSO for district and block level data, various central and state government departments, Central & State Elections Commissions and the concerned Returning Officers' releases, Electoral Rolls, Election results and allied publications, internal assessment, surveys, estimates and analysis. Therefore, certain adjustment of data at micro level may have been done to arrive closer to the macro data.
- 4. Data have been provided on an "As Is" and "As AVAILABLE" basis
- 5. The colours shown in the maps or diagram and charts of a particular party, alliance or AC are indicative and do not represent them.
- 6. This publication which includes maps, sheets, graphs and data would be the property under copyright of Datanet only. The user may use these for its internal study, analysis and research purposes. It's public display, re-selling or any commercial uses by the user are not allowed.
- 7. Datanet has taken due care and caution in compilation and processing of data and allied information, but does not guarantee the accuracy, adequacy or completeness of any information/analysis and will be not responsible for any errors or omissions or for the results obtained from the use of such information/analysis.
- 8. All the contents for the publication have been culled from various authentic sources and Datanet reasonably believes such sources to be reliable, but does not make any representations, express or implied as to the accuracy or fitness of use of such information. The information or contents of the information/analysis do not constitute advice and should not be relied upon in making (or refraining from making) any decision. Any reliance placed upon the information provided by Datanet is the sole responsibility and strictly at the user's risk.
- 9. In no event will Datanet be liable for any damages (including, without limitation, damages for loss of business projects, or loss of profits) arising in contract, tort or otherwise from the use of or inability to use any of its contents, or from any action taken (or refrained from being taken) as a result of using the analysis or any of its contents. Datanet its directors, owners, editors, officials, employees, distributor and agents or any associate will not be liable for any errors in the information contained or any consequences arising from the use of the contents of the provided information/analysis.
- 10. If any provision of these terms and conditions is held invalid or illegal or unenforceable for any reason by any court of competent jurisdiction, such provision shall be severed and the remainder of provisions of the terms and conditions shall continue in full force and effect as if the Term of Use had been executed with the invalid, illegal or unenforceable provision eliminated.
- 11. If there are any discrepancies in the information provided, please bring it to attention of Datanet for suitable rectification measures.

Buy Online This Complete Book At

Datanet India eBooks Store

www.indiastatpublications.com

or go directly at

http://www.indiastatpublications.com/ Assembly_factbook/Gujarat/Dahod/ Santrampur indiastatelections

