

Gujarat **Assembly Factbook**[™] Khedbrahma Assembly Constituency



Key Electoral Data of Khedbrahma Assembly Constituency (Vidhan Sabha)



Gujarat Assembly Factbook[™] Khedbrahma Assembly Constituency



Khedbrahma Vidhan Sabha

Editor & Director

Dr. R.K. Thukral

Research Editor

Dr. Shafeeq Rahman

Compiled, Researched and Published by

Datanet India Pvt. Ltd.

D-100, 1st Floor, Okhla Industrial Area, Phase-I, New Delhi- 110020. Ph.: 91-11- 43580781-84 Email : support@indiastatpublications.com Website : www.indiastatelections.com

Online Book Store :

www.indiastatpublications.com

Report No. : AFB/GJ-029-0125

ISBN: 978-93-5822-934-9

First Edition : January, 2018

Eighth Updated Edition : January, 2025

Price : Rs. 11500/-

US\$ 310

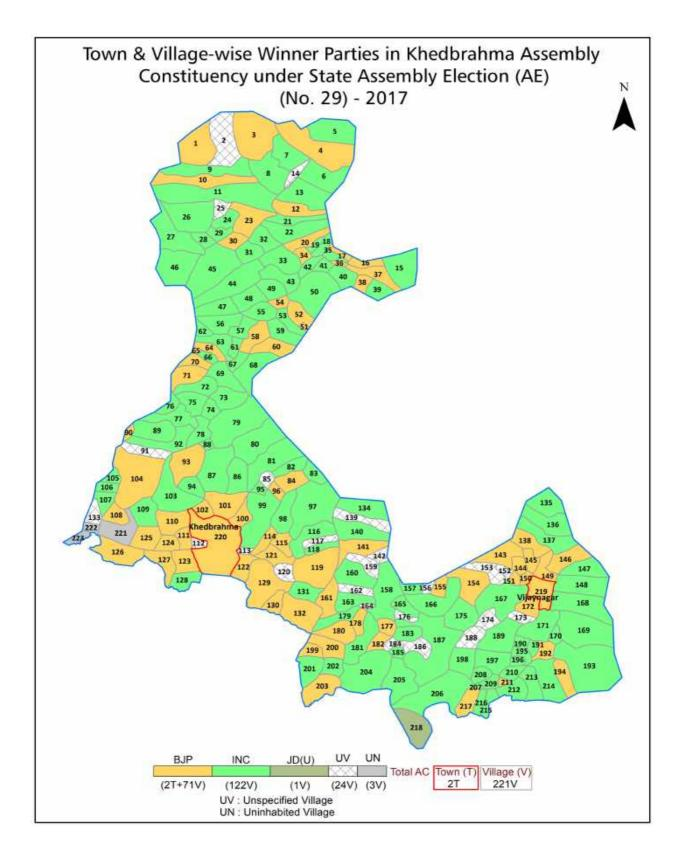
© Datanet India Pvt. Ltd.

All rights reserved. No part of this book may be reproduced, stored in a retrieval system or transmitted in any form or by any means, mechanical photocopying, photographing, scanning, recording or otherwise without the prior written permission of the publisher. Please refer to Disclaimer at page no. 259 for the use of this publication.

Printed in India

No.	Particulars	Page No.			
1	Introduction Assembly Constituency - (Vidhan Sabha) at a Glance Features of Assembly as per Delimitation Commission of India (2008)	1-2			
	Location and Political Maps				
2	Location Map Boundaries of Assembly Constituency - (Vidhan Sabha) in District Boundaries of Assembly Constituency under Parliamentary Constituency - (Lok Sabha) Town & Village-wise Winner Parties- 2024, 2022, 2019, 2017, 2014, 2012 and 2009	3-11			
	Administrative Setup (2011)				
3	District Sub-district Towns Villages Inhabited Villages Uninhabited Villages Village Panchayat Intermediate Panchayat	12-23			
	Demographics (2011)				
4	Population Households Rural/Urban Population Towns and Villages by Population Size Sex Ratio (Total & 0-6 Years) Religious Population Social Population Literacy Rate	24-25			
	Electoral Features				
5	Important Dates of Last Elections Held Electors by Gender Service Electors Voters Voters Turnout Polling Stations & Average Number of Electors per Polling Station Electors by Age Group Present Elected Representatives	26-31			
	Historical Summary Election Results				
6	Vote Share of Major Parties Winning Margin (Number & Percentage) Polarity of Parties Summary Result of Assembly Segment of Parliamentary Elections 2024, 2019, 2014, 2009, 2004 and 1999 Summary Result of Assembly Elections 2022, 2017, 2012, 2007, 2002, 1998, 1995, 1990, 1985, 1980, 1975, 1972, 1967 and 1962	32-54			
	Polling Station Level Election Results				
7	Name and Number of Polling Station 2024, 2022, 2019, 2017, 2014, 2012 and 2009 Polling Station-wise Electors, Voters & Voters Turnout 2024, 2022, 2019, 2017, 2014, 2012 and 2009 Polling Station wise Elections Results 2024, 2022, 2019, 2017, 2014, 2012 and 2009	55-238			
_	Share of Assembly Constituency				
8	Share of Assembly Constituency - (Vidhan Sabha) in State, District and Parliamentary Constituency - (Lok Sabha)	239			
	Socio-Economic Amenities (2011)				
9	Access to Administrative Units Agricultural, Manufacturing and Industrial Commodities Demographic Indicators Education Health & Manpower Drinking Water Supply Sanitation Entertainment and Recreations Infrastructure Power Food Allocation Distribution and Marketing of Agriculture Commodities Infrastructure Transport and Road Infrastructure Communication Banking and Financial Services Land Use Irrigation Source				
10	Abbreviation & Sources	257-258			
11	Disclaimer	259			

Location & Political Map





Administrative Setup

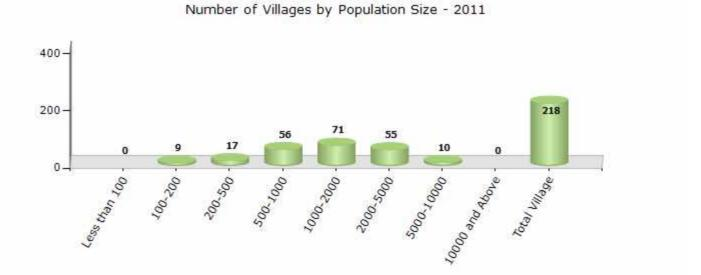
List of Village Panchayat & Intermediate Panchayat (Block) Name - 2011

Village Name	Village Panchayat Name	Intermediate Panchayat Name
Abhapur	Antarsumba	Vijaynagar
Adepur	Androkha	Vijaynagar
Agiya	Agiya	Khedbrahma
Ajavas	Ajavas	Khedbrahma
Ajepur	Antarsumba	Vijaynagar
Amba Mahuda	Amba Mahuda	Khedbrahma
Ambasar	Delvada (Chhochhar)	Khedbrahma
Amodara	Pal	Vijaynagar
Androkha	Androkha	Vijaynagar
Anjani	Kalikankar	Khedbrahma
Antari	Parosda	Vijaynagar
Antarsumba	Antarsumba	Vijaynagar
Badarkhan	Jaleti	Vijaynagar
Bahara	Ajavas	Khedbrahma
Bahediya	Khedva	Khedbrahma
Baleta	Baleta	Vijaynagar
Bandhana	Antarsumba	Vijaynagar
Bandiyana Talav	Sembaliya	Khedbrahma
Basol	Khedva	Khedbrahma
Baval Kathiya	Sembaliya	Khedbrahma
Bedi	Ajavas	Khedbrahma
Bhagorapada	Chithoda	Vijaynagar
Bhambhudi	Androkha	Vijaynagar
Bhankhra	Bhankhra	Vijaynagar
Bharamiya	Sembaliya	Khedbrahma
Bhatela	Navagam (Dhanela)	Vijaynagar
Bhupatgadh	Androkha	Vijaynagar
Bhutiya	Vartol	Khedbrahma
Biladiya	Biladiya	Vijaynagar

Demographics

Number of Villages by Population Size - 2011

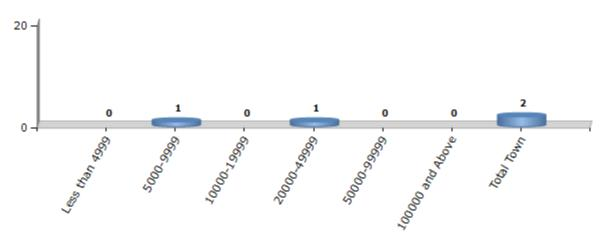
Les tha 10	n 100-	200- 500	500- 1000	1000- 2000	2000- 5000	5000- 10000	10000 and Above	Total Village
0	9	17	56	71	55	10	0	218



Number of Towns by Population Size - 2011

Less than	5000-9999	10000-	20000-	50000-	100000 and	Total
4999		19999	49999	99999	Above	Town
0	1	0	1	0	0	2

Number of Towns by Population Size - 2011





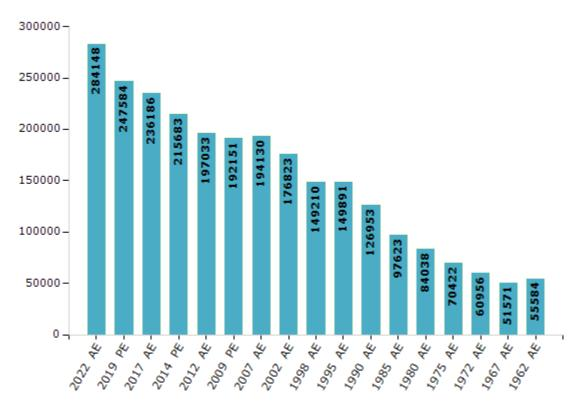


Electoral Features

Electors by Male & Female

Year	Male	Female	Others	Total	Year	Male	Female	Others	Total
2022 AE	145813	138330	5	284148	1998 AE	73229	75981	-	149210
2019 PE	127485	120094	5	247584	1995 AE	73688	76203	-	149891
2017 AE	121521	114660	5	236186	1990 AE	62836	64117	-	126953
2014 PE	110892	104791	0	215683	1985 AE	47563	50060	-	97623
2012 AE	101597	95436	0	197033	1980 AE	40739	43299	-	84038
2009 PE	96196	95955	-	192151	1975 AE	34163	36259	-	70422
2007 AE	96963	97167	-	194130	1972 AE	29634	31322	-	60956
2004 PE	-	-	-	-	1967 AE	-	-	-	51571
2002 AE	88106	88717	-	176823	1962 AE	-	-	-	55584
1999 PE	-	-	-	-					

Number of Electors



Note : AE : Assembly Election, PE : Assembly Segment of Parliamentary Election

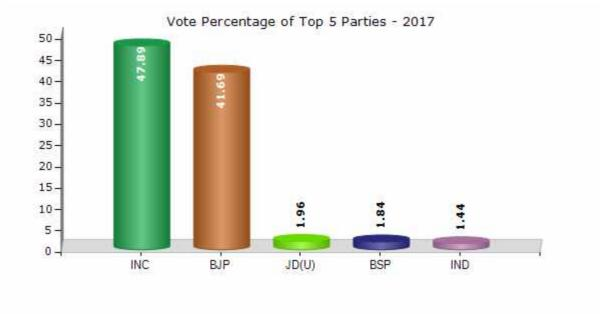
indiastatelections



Historical Summary Election Results

Summary Result of Assembly Election - 2017

Candidate Name	Party	Votes	Votes %
Kotwal Ashvinbhai Laxmanbhai	INC	85916	47.89
Ramilaben Bara	ВЈР	74785	41.69
Bipinchandra Rupasibhai Gameti	JD(U)	3509	1.96
Arvindbhai Asari	BSP	3297	1.84
Ninama Bhimjibhai Narvaji	IND	2584	1.44
Induben C. Bodat	IND	2454	1.37
Solanki Chhaganbhai Kevalabhai	AINHCP	1784	0.99
	NOTA	5074	2.83





Polling Station Level Election Results

Number and Name of Polling Stations (PS) (2022)

Number of Polling Stations	Name of Polling Stations
1	Mamapipla Primary School, Room No - 5, Mamapipla, Mamana Pipla
2	Chhatrang Primary School, Room No1, Chhatrang, Chhatrang
3	Bedi Primary School, Room No - 1, Bedi, Bedi
4	Bara Primary School, Room No - 4, Bara, Bahara
5	Paliyabila Primary School, Room No - 1, Paliyabila, Paliyabiya
6	Aanjani Primary School, Room No - 3, Aanjani, Anjani
7	Kalikankar Primary School, Room No - 1, Kalikankar, Kalikankar
8	Gavari Falo Primary School, Room No2, Gavari Falo - Kalikankar, Kalikankar
9	Kalikankar Khadra Falo Primary School, Room No - 1, Kalikankar
10	Jijnat Primary School, Room No - 1, Jijnat, Zinznat
11	Kalchavad Primary School, Room No - 1, Kalchavad, Kalchhavad
12	Ajavas Primary School, Room No - 1, Ajavas, Ajavas
13	Ajavas Jod Falo Primary School, Room No 1, Ajavas, Ajavas
14	Chandrana Khijdafali Primary School, Room No - 1, Chandrana, Chandrana
15	Chandrana Khanighanti Primary School, Room No 4, Chandrana, Chandrana
16	Chandrana Primary School, Room No - 3, Chandrana, Chandrana
17	Valsadi Primary School, Room No 2, Valsadi, Valsadi
18	Salera(Rajetafali)Primary School, Room No - 1, Salera, Salera
19	Gundikhan Primary School, Room No - 1, Gundikhan, Gundikhan
20	Posina Primary School, Room No - 1, Posina, Poshina
21	Posina Primary School, Room No - 4, Posina, Poshina

Number of Polling Stations	Name of Polling Stations
22	Posina Primary School, Room No-3, Posina, Poshina
23	Koland Primary School, Room No - 1, Koland, Koland
24	Petachapra(Gudh Froot)Primary School, Room No- 5, Peta Chapra, Peta Chhapra
25	Kajavas Primary School, Room No - 3, Kajavas, Kajavas
26	Kajavas Primary School, Room No - 4, Kajavas, Kajavas
27	Lakhiya Primary School, Room No - 1, Lakhiya, Lakhiya
28	Nani Songadh Primary School, Room No 1, Nani Songadh, Songadh
29	Padapat New Primary School, Room No - 1, Padapat, Padapat
30	Dantral New Primary School, Room No 1, Dantral, Dantral
31	Kundla Khadra Primary School, Room No 1, Kundla Khadra, Dantral
32	Kalidevi Primary School, Room No - 1, Dantral, Dantral
33	Kalidevi Primary School, Room No2, Dantral, Dantral
34	Dantral New Primary School, Room No 2, Dantral, Dantral
35	Dantral Lebamukinofalo Primary School, Room No - 1, Dantral, Dantral
36	Dantral Lebamukinofalo Primary School, Room No3, Dantral, Dantral
37	Ganchali Primary School, Ganchali, Ganchhali
38	Ganchali Primary School, Room No-3, Ganchali, Ganchhali
39	Khandora Primary School, Room No 5, Khandhora, Khandhora
40	Pipliya Primary School, Room No - 1, Pipliya, Pipaliya
41	Dantiya Primary School, Dantiya, Dantiya
42	Delvada(Chho)Primary School, Room No - 1, Delvada(Chho), Delvada (Chho)



Polling Station Level Election Results

Polling Station-wise Votes Secured by Overall Top Five Parties in Khedbrahma Assembly in Assembly Election (AE) under Sabarkantha Parliamentary Constituency in Gujarat (2022)

Number of Polling Station	Winner - Dr.Tushar Amarsinh Chaudhary (INC)	Kotval (BJP)	3rd - Gameti Bipinchandra Rupasibhai (AAP)	4th - Shantilal Asari (IND)	5th - Dabhi Savjibhai Lakhmabhai (BTJP)		Other	Total Votes Secured
36	275	64	117	10	7	28	23	524
37	263	156	165	12	11	15	31	653
38	109	118	136	15	8	21	31	438
39	379	196	236	29	16	95	41	992
40	429	288	149	25	11	59	50	1011
41	404	245	241	23	11	61	41	1026
42	149	298	33	3	0	24	9	516
43	242	90	106	15	5	36	30	524
44	341	402	28	16	3	25	13	828
45	221	583	62	23	8	68	36	1001
46	158	93	39	11	1	16	9	327
47	366	172	65	14	3	39	16	675
48	144	503	100	14	9	69	32	871
49	124	442	166	10	11	74	43	870
50	161	449	127	20	8	42	36	843
51	119	424	234	22	7	74	39	919
52	127	196	26	5	1	14	16	385
53	90	221	18	1	1	11	4	346
54	86	715	76	14	2	42	18	953
55	90	536	44	15	2	39	21	747
56	52	237	35	4	7	6	5	346
57	171	333	60	22 5	6	75	33	700
58 59	30 70	350 43	22	5	5	26	10 7	446 253
59 60	70 499	43 150	116 100	1	7	11 25	32	825
61	368	130	95	25	10	45	32	765
61 62	355	185	93 164	12	7	43 20	27	765
63	305	147	104	9	8	37	27	691
64	303	107	123	12	16	25	20	597
65	320	50	103	8	8	23	35	616
65 66	206	41	51	3	8	15	2	322
67	200	167	68	17	3	47	34	588
67 68	252	187	55	17	20	47	21	568
69	327	216	82	11	10	42 55	21	729
70	327	102	362	23	10	62	28 46	962
,,,		102	502	23	10	02	40	Contd

Polling Station Level Election Results

Winner, Runner-up and 3rd Party Position & Winning Margin According to Polling Stations in Khedbrahma Assembly in Assembly Election (AE) under Sabarkantha Parliamentary **Constituency in Gujarat** (2022)

Polling Station Number	Winner Party	Winner Votes (%)	Runner- up Party	Runner- up Votes (%)	Winning Margin Votes (%)	Third Party	Third Party Votes (%)	Other Votes (%)
71	INC	356 (52.12)	BJP	136 (19.91)	220 (32.21)	AAP	131 (19.18)	60 (8.78)
72	INC	528 (61.97)	BJP	119 (13.97)	409 (48)	AAP	62 (7.28)	143 (16.78)
73	INC	353 (51.16)	AAP	163 (23.62)	190 (27.54)	BJP	69 (10)	105 (15.22)
74	INC	221 (36.71)	AAP	208 (34.55)	13 (2.16)	BJP	92 (15.28)	81 (13.46)
75	INC	316 (45.53)	BJP	146 (21.04)	170 (24.49)	AAP	135 (19.45)	97 (13.98)
76	INC	518 (51.59)	AAP	209 (20.82)	309 (30.77)	BJP	141 (14.04)	136 (13.55)
77	INC	237 (52.67)	AAP	144 (32)	93 (20.67)	BJP	34 (7.56)	35 (7.78)
78	INC	370 (39.11)	BJP	263 (27.8)	107 (11.31)	AAP	136 (14.38)	177 (18.71)
79	BJP	306 (48.11)	INC	267 (41.98)	39 (6.13)	AAP	38 (5.97)	25 (3.93)
80	INC	142 (47.18)	BJP	125 (41.53)	17 (5.65)	AAP	28 (9.3)	6 (1.99)
81	INC	277 (34.97)	AAP	219 (27.65)	58 (7.32)	BJP	195 (24.62)	101 (12.75)
82	AAP	272 (35.23)	INC	193 (25)	79 (10.23)	BJP	155 (20.08)	152 (19.69)
83	INC	504 (50.1)	AAP	178 (17.69)	326 (32.41)	BJP	162 (16.1)	162 (16.1)
84	INC	442 (47.63)	BJP	183 (19.72)	259 (27.91)	AAP	135 (14.55)	168 (18.1)
85	INC	350 (63.29)	AAP	76 (13.74)	274 (49.55)	BJP	63 (11.39)	64 (11.57)
86	AAP	269 (40.63)	INC	244 (36.86)	25 (3.77)	BJP	69 (10.42)	80 (12.08)
87	INC	442 (44.78)	AAP	381 (38.6)	61 (6.18)	BJP	105 (10.64)	59 (5.98)
88	INC	310 (55.56)	AAP	154 (27.6)	156 (27.96)	BJP	39 (6.99)	55 (9.86)
89	INC	295 (58.53)	BJP	94 (18.65)	201 (39.88)	AAP	64 (12.7)	51 (10.12)
90	INC	451 (44.92)	AAP	329 (32.77)	122 (12.15)	BJP	74 (7.37)	150 (14.94)
91	AAP	303 (61.09)	BJP	70 (14.11)	233 (46.98)	INC	67 (13.51)	56 (11.29)
92	BJP	243 (38.03)	INC	189 (29.58)	54 (8.45)	AAP	120 (18.78)	87 (13.62)
93	INC	564 (52.76)	AAP	260 (24.32)	304 (28.44)	BJP	134 (12.54)	111 (10.38)
94	AAP	272 (35.6)	INC	193 (25.26)	79 (10.34)	BJP	173 (22.64)	126 (16.49)
95	INC	269 (37.41)	BJP	229 (31.85)	40 (5.56)	AAP	167 (23.23)	54 (7.51)
96	INC	321 (47)	BJP	179 (26.21)	142 (20.79)	AAP	133 (19.47)	50 (7.32)
97	BJP	335 (44.37)	INC	259 (34.3)	76 (10.07)	AAP	106 (14.04)	55 (7.28)
98	INC	381 (45.9)	BJP	227 (27.35)	154 (18.55)	AAP	83 (10)	139 (16.75)
99	BJP	300 (46.8)	INC	206 (32.14)	94 (14.66)	AAP	70 (10.92)	65 (10.14)
100	BJP	344 (59.83)	INC	138 (24)	206 (35.83)	AAP	67 (11.65)	26 (4.52)
101	AAP	248 (39.43)	BJP	190 (30.21)	58 (9.22)	INC	144 (22.89)	47 (7.47)
101A	BJP	286 (52.77)	INC	118 (21.77)	168 (31)	AAP	98 (18.08)	40 (7.38)
102	BJP	424 (44.31)	INC	286 (29.89)	138 (14.42)	AAP	170 (17.76)	77 (8.05)
103	INC	241 (45.22)	BJP	217 (40.71)	24 (4.51)	AAP	58 (10.88)	17 (3.19)
104	BJP	231 (57.46)	INC	99 (24.63)	132 (32.83)	AAP	49 (12.19)	23 (5.72)





Socio-Economic Amenities - Rural

Access to Education Facilities

	Number of Villages (% of Population)							
Particulars	Available	Not Available		If Not Available Distance of Nearest Facility)				
			Α	В	С			
Govt. Primary School	213 (99)	5 (1)	3 (0)	0 (0)	2 (0)			
Private Primary School	7 (4)	211 (96)	0 (0)	0 (0)	0 (0)			
Govt. Middle School	0 (0)	218 (100)	0 (0)	0 (0)	0 (0)			
Private Middle School	0 (0)	218 (100)	0 (0)	0 (0)	0 (0)			
Govt. Secondary School	40 (25)	178 (75)	56 (22)	69 (28)	50 (24)			
Private Secondary School	9 (6)	209 (94)	1 (0)	0 (0)	1 (0)			
Govt. Senior Secondary School	10 (8)	208 (92)	30 (10)	54 (23)	117 (56)			
Private Senior Secondary School	3 (1)	215 (99)	2 (1)	0 (0)	2 (0)			
Govt. Arts and Science Degree College	0 (0)	218 (100)	6 (3)	10 (5)	179 (84)			
Private Arts and Science Degree College	0 (0)	218 (100)	3 (1)	6 (2)	14 (5)			
Govt. Engineering College	0 (0)	218 (100)	5 (2)	12 (6)	173 (80)			
Private Engineering College	0 (0)	218 (100)	4 (1)	8 (4)	16 (8)			
Govt. Medicine College	0 (0)	218 (100)	0 (0)	1 (0)	181 (86)			
Private Medicine College	0 (0)	218 (100)	0 (0)	0 (0)	36 (14)			
Govt. Management Institute	0 (0)	218 (100)	0 (0)	0 (0)	62 (29)			
Private Management Institute	0 (0)	218 (100)	0 (0)	1 (0)	155 (71)			
Govt. Polytechnic	0 (0)	218 (100)	0 (0)	1 (0)	145 (75)			
Private Polytechnic	0 (0)	218 (100)	0 (0)	0 (0)	72 (25)			
Govt. Vocational Training School/ITI	0 (0)	218 (100)	11 (4)	19 (9)	117 (63)			
Private Vocational Training School/ITI	3 (2)	215 (98)	0 (0)	6 (2)	62 (20)			
Govt. Non Formal Training Centre	0 (0)	218 (100)	10 (3)	18 (9)	109 (61)			
Private Non Formal Training Centre	0 (0)	218 (100)	2 (1)	5 (1)	74 (25)			
Govt. School For Disabled	0 (0)	218 (100)	9 (3)	15 (6)	110 (60)			
Private School For Disabled	0 (0)	218 (100)	0 (0)	2 (1)	82 (30)			
Government Others	0 (0)	218 (100)	0 (0)	0 (0)	0 (0)			
Private Others	0 (0)	218 (100)	0 (0)	0 (0)	0 (0)			

Note : Distance A : Less than 5 km; B : Between 5-10 km; C : 10+ km.; Source : Data Analysis is based on 2011 Census.



DISCLAIMER

The Terms of Use and Disclaimer of Datanet India Private Limited (hereinafter referred to as "Datanet") for use of this analysis report of **Khedbrahma Assembly Constituency (Khedbrahma Vidhan Sabha)** :-

- 1. **Assembly Factbook**[™] is a Registered Trade Mark owned by Datanet.
- 2. All the maps are sketched and graphical representation only and have not been drawn to the scale and also not to represent the actual geographical area or boundary of the unit.
- 3. The data for the aforesaid analysis is based on authentic sources and has been culled from the various publications of Census, CSO and NSSO for district and block level data, various central and state government departments, Central & State Elections Commissions and the concerned Returning Officers' releases, Electoral Rolls, Election results and allied publications, internal assessment, surveys, estimates and analysis. Therefore, certain adjustment of data at micro level may have been done to arrive closer to the macro data.
- 4. Data have been provided on an "As Is" and "As AVAILABLE" basis
- 5. The colours shown in the maps or diagram and charts of a particular party, alliance or AC are indicative and do not represent them.
- 6. This publication which includes maps, sheets, graphs and data would be the property under copyright of Datanet only. The user may use these for its internal study, analysis and research purposes. It's public display, re-selling or any commercial uses by the user are not allowed.
- 7. Datanet has taken due care and caution in compilation and processing of data and allied information, but does not guarantee the accuracy, adequacy or completeness of any information/analysis and will be not responsible for any errors or omissions or for the results obtained from the use of such information/analysis.
- 8. All the contents for the publication have been culled from various authentic sources and Datanet reasonably believes such sources to be reliable, but does not make any representations, express or implied as to the accuracy or fitness of use of such information. The information or contents of the information/analysis do not constitute advice and should not be relied upon in making (or refraining from making) any decision. Any reliance placed upon the information provided by Datanet is the sole responsibility and strictly at the user's risk.
- 9. In no event will Datanet be liable for any damages (including, without limitation, damages for loss of business projects, or loss of profits) arising in contract, tort or otherwise from the use of or inability to use any of its contents, or from any action taken (or refrained from being taken) as a result of using the analysis or any of its contents. Datanet its directors, owners, editors, officials, employees, distributor and agents or any associate will not be liable for any errors in the information contained or any consequences arising from the use of the contents of the provided information/analysis.
- 10. If any provision of these terms and conditions is held invalid or illegal or unenforceable for any reason by any court of competent jurisdiction, such provision shall be severed and the remainder of provisions of the terms and conditions shall continue in full force and effect as if the Term of Use had been executed with the invalid, illegal or unenforceable provision eliminated.
- 11. If there are any discrepancies in the information provided, please bring it to attention of Datanet for suitable rectification measures.

Buy Online This Complete Book At

Datanet India eBooks Store

www.indiastatpublications.com

or go directly at

http://www.indiastatpublications.com/ Assembly_factbook/Gujarat/Sabarkantha/ Khedbrahma

() indiastatelections

