

Gujarat Assembly Factbook[™]

Karanj Assembly Constituency




Key Electoral Data of Karanj Assembly Constituency (Vidhan Sabha)



Gujarat Assembly Factbook™

Karanj Assembly Constituency



Karanj Vidhan Sabha

Editor & Director

Dr. R.K. Thukral

Research Editor

Dr. Shafeeq Rahman

Compiled, Researched and Published by

Datanet India Pvt. Ltd.

D-100, 1st Floor, Okhla Industrial Area, Phase-I, New Delhi- 110020.

Ph.: 91-11- 43580781-84

Email: support@indiastatpublications.com Website: www.indiastatelections.com

Online Book Store:

www.indiastatpublications.com

Report No.: AFB/GJ-162-0125

ISBN: 978-93-5905-421-6

First Edition: January, 2018

Eighth Updated Edition: January, 2025

Price: Rs. 11500/-

US\$ 310

© Datanet India Pvt. Ltd.

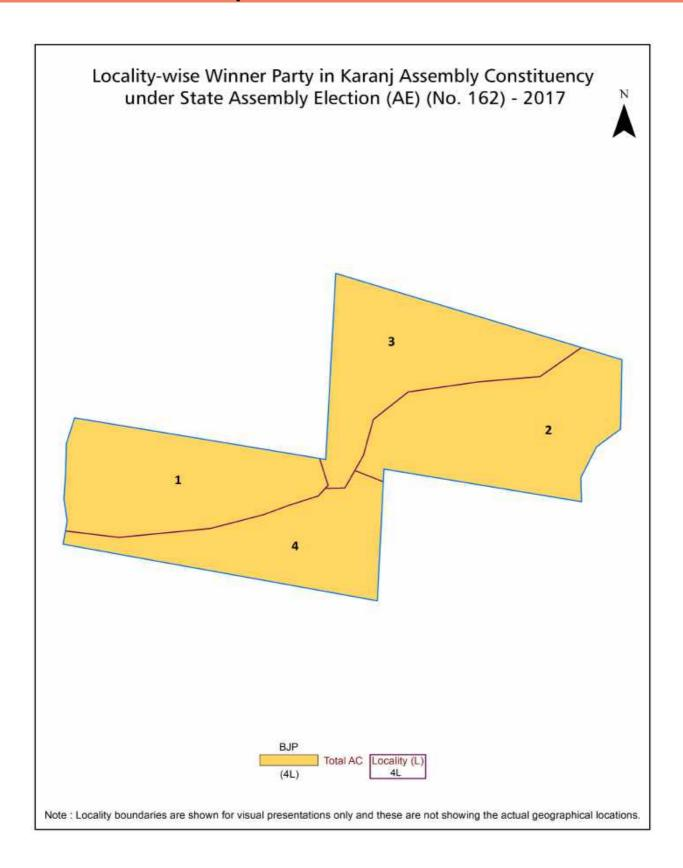
All rights reserved. No part of this book may be reproduced, stored in a retrieval system or transmitted in any form or by any means, mechanical photocopying, photographing, scanning, recording or otherwise without the prior written permission of the publisher. Please refer to Disclaimer at page no. 149 for the use of this publication.

Printed in India

Contents

No.	Particulars	Page No.			
1	Introduction Assembly Constituency - (Vidhan Sabha) at a Glance Features of Assembly as per Delimitation Commission of India (2008)	1-2			
	Location and Political Maps Location Map Boundaries of Assembly Constituency - (Vidhan Sabha) in				
2	strict Boundaries of Assembly Constituency under Parliamentary onstituency - (Lok Sabha) Locality-wise Winner Parties- 2024, 2022, 119, 2017, 2014, 2012 and 2009				
	Administrative Setup (2011)				
3	District Sub-district Towns Villages Inhabited Villages Uninhabited Villages Village Panchayat Intermediate Panchayat	12			
	Demographics (2011)				
4	Population Households Rural/Urban Population Sex Ratio (Total & 0-6 Years) Religious Population Social Population Literacy Rate	13			
5	Electoral Features				
	Important Dates of Last Elections Held Electors by Gender Service Electors Voters Voters Turnout Polling Stations & Average Number of Electors per Polling Station Electors by Age Group Present Elected Representatives	14-19			
	Historical Summary Election Results				
6	Vote Share of Major Parties Winning Margin (Number & Percentage) Polarity of Parties Summary Result of Assembly Segment of Parliamentary Elections 2024, 2019, 2014 and 2009 Summary Result of Assembly Elections 2022, 2017 and 2012	20-29			
	Polling Station Level Election Results				
7	Name and Number of Polling Station 2024, 2022, 2019, 2017, 2014, 2012 and 2009 Polling Station-wise Electors, Voters & Voters Turnout 2024, 2022, 2019, 2017, 2014, 2012 and 2009 Polling Station wise Elections Results 2024, 2022, 2019, 2017, 2014, 2012 and 2009				
	Share of Assembly Constituency				
8	Share of Assembly Constituency - (Vidhan Sabha) in State, District and Parliamentary Constituency - (Lok Sabha)	145			
9	Abbreviation & Sources	147-148			
10	Disclaimer	149			

Location & Political Map



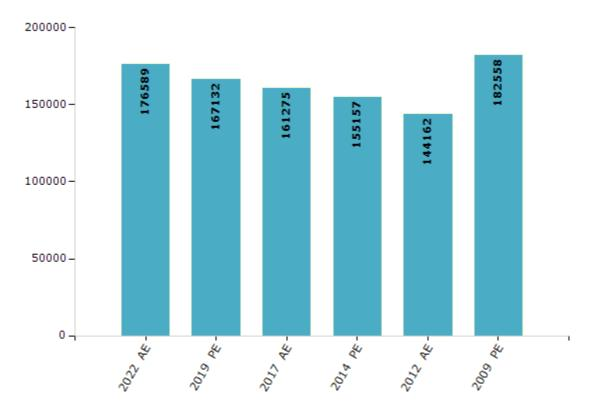
Electoral Features

Electors by Male & Female

Year	Male	Female	Others	Total
2022 AE	101157	75425	7	176589
2019 PE	96895	70230	7	167132
2017 AE	93886	67382	7	161275
2014 PE	90199	64953	5	155157
2012 AE	83923	60239	0	144162
2009 PE	108035	74523	-	182558
2007 AE	-	-	-	-
2004 PE	-	-	-	-
2002 AE	-	-	-	-
1999 PE	-	-	-	-

Year	Male	Female	Others	Total
1998 AE	-	-	-	-
1995 AE	-	-	-	-
1990 AE	-	-	-	-
1985 AE	-	-	-	-
1980 AE	-	-	-	-
1975 AE	-	-	-	-
1972 AE	-	-	-	-
1967 AE	-	-	-	-
1962 AE	-	-	-	-

Number of Electors



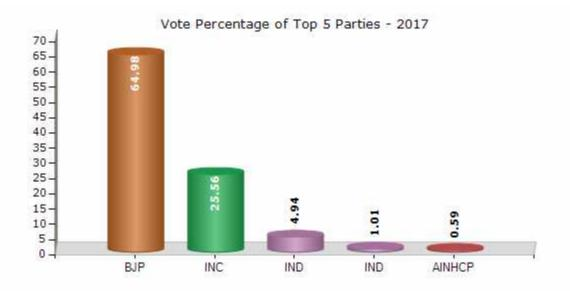
Note: AE: Assembly Election, PE: Assembly Segment of Parliamentary Election



Historical Summary Election Results

Summary Result of Assembly Election - 2017

Candidate Name	Party	Votes	Votes %
Ghoghari Pravinbhai Manjibhai	ВЈР	58673	64.98
Bhumbhaliya Bhaveshbhai Govindbhai (Advocate)	INC	23075	25.56
Bhimjibhai V.Patel (Budhana)	IND	4464	4.94
Zalavadiya Jaysukhbhai Devchandbhai	IND	910	1.01
Ladumor Himmatbhai Baghabhai	AINHCP	534	0.59
Ghanshyambhai Chhaganbhai Sarvaiya	YUS	328	0.36
Mukeshbhai Jagabhai Dobariya	IND	326	0.36
Mehta Jignesh Dhirajlal	AAP	325	0.36
Shaikh Mohsin Anvar	BBC	281	0.31
Baraiya Rameshbhai Parsottambhai	IND	147	0.16
Jalondhara Jituben Dhanjibhai	REALDP	119	0.13
Bhadani Hasmukhbhai Kanubhai	RMNMP	111	0.12
Dodiya Ramdevsinh Hemantsinh	IND	101	0.11
	NOTA	900	1



Polling Station Level Election Results

Number and Name of Polling Stations (PS) (2022)

Number of Polling Stations	Name of Polling Stations	Number of Polling Stations	Name of Polling Stations
1	Nagar Primary School Boys/Gilrs School, Room No- 1, Mohanbhai Chal, Surat	22	Ramkrushna Vidhyalay, Partition-3, Lambe Hanuman Road, Surat
2	Nagar Primary School Boys/Gilrs School, Room No- 2, Mohanbhai Chal, Surat	23	Ramkrushna Vidhyalay, Partition-4, Lambe Hanuman Road, Surat
3	Nagar Primary School Boys/Gilrs School, Room No- 5, Mohanbhai Chal, Surat	24	Ramkrushna Vidhyalay, Partition-5, Lambe Hanuman Road, Surat
4	Nagar Primary School Boys/Gilrs School, Room No- 7, Mohanbhai Chal, Surat	25	Suman Highschool No 2, Room No 1, Mohankaka Chal, Matavadi, Karanj, Surat
5	Nagar Primary School Boys/Gilrs School, Room No- 10, Mohanbhai Chal, Surat	26	Primary School No-122-132, Room No 8, Kamal Park Society Matavadi Karanj, Surat
6	Suman Highschool No 2, Room No-2, Mohankaka Chal, Matavadi, Karanj, Surat	27	Primary School No-122-132, Room No 4, Kamal Park Society Matavadi Karanj, Surat
7	Nagar Primary School No.59-79, Room No-1, Near Ghanshyam Nagar Society, L.H.Road, Karanj, Surat	28	Banda Vairagi Library, Primary School No. 68/69 Compound, Surat
8	Nagar Primary School No.59-79, Room No-2, Near Ghanshyam Nagar Society, L.H.Road, Karanj, Surat	29	Primary School No-122-132, Room No-5, Kamal Park Society Matavadi Karanj, Surat
9	Nagar Primary School No.59-79, Room No-3, Near Ghanshyam Nagar Society, L.H.Road, Karanj, Surat	30	Ambaba Vidhyavihar, Room No-1, Ram Krupa Society,Karanj, Surat
10	Primary School No-122-132, Room No 1, Kamal Park Society Matavadi Karanj, Surat	31	Gyan Sarita Vidhya Bhavan, Room No-1, Ram Rajya Society, L.H.Road, Karanj, Surat
11	Primary School No-122-132, Room No 9, Kamal Park Society Matavadi Karanj, Surat	32	Ambaba Vidhyavihar, Partition No 1, Ram Krupa Society,Karanj, Surat
12	Adarsh Vidhyalay, Room No-4, Bharat Nagar,Karanj, Surat	33	Rachna Society Wadi, Partition-1, Karanj, Surat
13	Nagar Primary School No 87-24, Room No-11, Near Dahyapark Society,L.H.Road,Karanj, Surat	34	Navchetan Vidhyalay, Room No-9, Santoshinagar, Karanj, Surat
14	Nagar Primary School No 87-24, Room No-7, Near Dahyapark Society,L.H.Road,Karanj, Surat	35	Rachna Society Wadi, Partition-3, Karanj, Surat
15	Nagar Primary School No 87-24, Room No 8, Near Dahyapark Society,L.H.Road,Karanj, Surat	36	Rachna Society Wadi, Partition-4, Karanj, Surat
16	Nagar Primary School No.59-79, Room No.4, Near Ghanshyam Nagar Society, L.H.Road, Karanj, Surat	37	Rachna Society Wadi, Partition-5, Karanj, Surat
17	Nagar Primary School No.59-79, Room No.5, Near Ghanshyam Nagar Society, L.H.Road, Karanj, Surat	38	Rachna Society Wadi, Partition-2, Karanj, Surat
18	Nagar Primary School No.59-79, Room No.6, Near Ghanshyam Nagar Society, L.H.Road, Karanj, Surat	39	Adarsh Vidhyalay, Room No- 1, Bharat Nagar,Karanj, Surat
19	Navchetan Vidhyalay, Room No-8, Santoshinagar, Karanj, Surat	40	Adarsh Vidhyalay, Room No-2, Bharat Nagar,Karanj, Surat
20	Ramkrushna Vidhyalay, Partition-1, Lambe Hanuman Road, Surat	41	Navchetan Vidhyalay, Room No-1, Santoshinagar, Karanj, Surat
21	Ramkrushna Vidhyalay, Partition-2, Lambe Hanuman Road, Surat	42	Navchetan Vidhyalay, Room No-2, Santoshinagar, Karanj, Surat

Contd....



Polling Station Level Election Results

Polling Station-wise Votes Secured by Overall Top Five Parties in Karanj Assembly in Assembly Election (AE) under Surat Parliamentary Constituency in Gujarat (2022)

Number of Polling Station	Winner - Pravinbhai Manjibhai Ghoghari (BJP)	Runner- up - Manoj Sorathiya (AAP)	3rd - Bharti Prakash bhai Patel (INC)	4th - Ladumor Maheshbhai Kababhai (Ahir) (RTORP)	5th - Rameshbhai Parshotambhai Baraiya (IND)	NOTA	Other	Total Votes Secured
36	335	392	3	1	1	5	1	738
37	264	336	4	3	0	0	0	607
38	260	317	6	0	0	3	1	587
39	326	103	18	0	4	6	2	459
40	349	122	15	1	6	4	2	499
41	349	137	7	1	0	2	1	497
42	357	181	21	0	2	6	1	568
43	393	147	9	0	0	4	2	555
44	334	154	19	1	1	7	1	517
45	52	49	2	0	0	3	0	106
46	134	102	7	0	1	1	1	246
47	67	56	0	0	0	0	0	
48	454	108	20	1	1	7	4	
49	474	173	54	2	2	18	5	
50	293	271	8	1	0	1	1	
51	222	241	10	1	0	0	2	
52	264	185	15	1	3	3	0	
53	201	157	3	0	1	3	1	
54	394	176	16	2	11	11	0	
55	88	58	2	0	1	1	2	
56	295	86	15	0	2	3	4	
57	274	108	5	2	0	5	2	
58	386	152	17	1	2	4	0	
59 60	223 354	114 183	3	1 0	0	2	3	
61	407	200	10	0	1	5	4	
62	407	161	6	0	0	5	0	
63	318	193	6	2	0	4	1	
64	337	81	6	0	0	3	0	
65	389	91	12	3	0	5	3	
66	395	83	10	0	2	4	3	
67	330	43	4	0		3	1	
68	334	142	8	5	1	3	1	
69	237	116	7		0	3	1	
70	327	89	7			4	2	
	327			0	1			Contd

Contd....



Polling Station Level Election Results

Winner, Runner-up and 3rd Party Position & Winning Margin According to Polling Stations in Karanj Assembly in Assembly Election (AE) under Surat Parliamentary Constituency in Gujarat (2022)

72 B	3JP 3 3JP 1 3JP 2	270 (72) 233 (68.33) 318 (62.72) 105 (83.33)	AAP AAP	98 (26.13) 91 (26.69)	172 (45.87)	INC	3 (0.8)	
73 B	3JP 3 3JP 1 3JP 2	318 (62.72)		91 (26.69)			3 (0.0)	4 (1.07)
	3JP 1 3JP 2	` '	AAP		142 (41.64)	INC	8 (2.35)	9 (2.64)
74 B	3JP 2	105 (83.33)		178 (35.11)	140 (27.61)	INC	8 (1.58)	3 (0.59)
			AAP	16 (12.7)	89 (70.63)	INC	3 (2.38)	2 (1.59)
75 B		295 (52.68)	AAP	250 (44.64)	45 (8.04)	INC	7 (1.25)	8 (1.43)
76 B	3JP 2	216 (55.53)	AAP	170 (43.7)	46 (11.83)	IND (AMP)	1 (0.26)	2 (0.51)
77 B	3JP	443 (71.8)	AAP	142 (23.01)	301 (48.79)	INC	20 (3.24)	12 (1.94)
78 B	3JP 4	110 (75.51)	AAP	112 (20.63)	298 (54.88)	INC	15 (2.76)	6 (1.1)
79 B	BJP 3	350 (79.73)	AAP	74 (16.86)	276 (62.87)	INC	9 (2.05)	6 (1.37)
80 B	3JP 4	100 (68.97)	AAP	167 (28.79)	233 (40.18)	INC	7 (1.21)	6 (1.03)
81 B	3JP	252 (58.2)	AAP	165 (38.11)	87 (20.09)	INC	9 (2.08)	7 (1.62)
82 B	3JP 4	112 (78.93)	AAP	78 (14.94)	334 (63.99)	INC	13 (2.49)	19 (3.64)
83 B	BJP 2	263 (77.35)	AAP	61 (17.94)	202 (59.41)	INC	11 (3.24)	5 (1.47)
84 B	3JP 4	129 (74.61)	AAP	124 (21.57)	305 (53.04)	INC	13 (2.26)	9 (1.57)
85 B	BJP 3	380 (73.79)	AAP	108 (20.97)	272 (52.82)	INC	21 (4.08)	6 (1.17)
86 B	BJP 5	550 (87.44)	AAP	57 (9.06)	493 (78.38)	INC	12 (1.91)	10 (1.59)
87 B	3JP	293 (76.7)	AAP	77 (20.16)	216 (56.54)	INC	11 (2.88)	1 (0.26)
88 B	BJP 3	320 (83.12)	AAP	54 (14.03)	266 (69.09)	INC	8 (2.08)	3 (0.78)
89 B	BJP 3	313 (83.47)	AAP	48 (12.8)	265 (70.67)	INC	10 (2.67)	4 (1.07)
90 B	BJP 3	345 (90.55)	AAP	28 (7.35)	317 (83.2)	INC	4 (1.05)	4 (1.05)
91 B	3JP 4	136 (71.95)	AAP	147 (24.26)	289 (47.69)	INC	13 (2.15)	10 (1.65)
92 B	3JP	432 (80.6)	AAP	85 (15.86)	347 (64.74)	INC	11 (2.05)	8 (1.49)
93 B	BJP 5	573 (84.26)	AAP	88 (12.94)	485 (71.32)	INC	13 (1.91)	6 (0.88)
94 B	3JP 4	190 (77.04)	AAP	126 (19.81)	364 (57.23)	INC	11 (1.73)	9 (1.42)
95 B	BJP 5	517 (73.75)	AAP	151 (21.54)	366 (52.21)	INC	24 (3.42)	9 (1.28)
96 B	3JP	301 (74.5)	AAP	89 (22.03)	212 (52.47)	INC	4 (0.99)	10 (2.48)
97 B	BJP 2	272 (81.68)	AAP	49 (14.71)	223 (66.97)	INC	4 (1.2)	8 (2.4)
98 B	BJP 3	381 (73.55)	AAP	116 (22.39)	265 (51.16)	INC	11 (2.12)	10 (1.93)
99 B	3JP	303 (68.4)	AAP	114 (25.73)	189 (42.67)	INC	15 (3.39)	11 (2.48)
100 B	BJP 3	309 (77.25)	AAP	67 (16.75)	242 (60.5)	INC	10 (2.5)	14 (3.5)
101 B	BJP 3	372 (66.07)	AAP	181 (32.15)	191 (33.92)	INC	3 (0.53)	7 (1.24)
102 B	BJP 3	334 (58.91)	AAP	218 (38.45)	116 (20.46)	INC	9 (1.59)	6 (1.06)
103 B	BJP 5	514 (65.56)	AAP	258 (32.91)	256 (32.65)	INC	9 (1.15)	3 (0.38)
104 B	3JP 4	152 (80.57)	AAP	101 (18)	351 (62.57)	INC	6 (1.07)	2 (0.36)
105 B	BJP 3	310 (68.74)	AAP	117 (25.94)	193 (42.8)	INC	20 (4.43)	4 (0.89)

Contd....



DISCLAIMER

The Terms of Use and Disclaimer of Datanet India Private Limited (hereinafter referred to as "Datanet") for use of this analysis report of **Karanj Assembly Constituency (Karanj Vidhan Sabha)**:-

- 1. **Assembly Factbook™** is a Registered Trade Mark owned by Datanet.
- 2. All the maps are sketched and graphical representation only and have not been drawn to the scale and also not to represent the actual geographical area or boundary of the unit.
- 3. The data for the aforesaid analysis is based on authentic sources and has been culled from the various publications of Census, CSO and NSSO for district and block level data, various central and state government departments, Central & State Elections Commissions and the concerned Returning Officers' releases, Electoral Rolls, Election results and allied publications, internal assessment, surveys, estimates and analysis. Therefore, certain adjustment of data at micro level may have been done to arrive closer to the macro data.
- 4. Data have been provided on an "As Is" and "As AVAILABLE" basis
- 5. The colours shown in the maps or diagram and charts of a particular party, alliance or AC are indicative and do not represent them.
- 6. This publication which includes maps, sheets, graphs and data would be the property under copyright of Datanet only. The user may use these for its internal study, analysis and research purposes. It's public display, re-selling or any commercial uses by the user are not allowed.
- 7. Datanet has taken due care and caution in compilation and processing of data and allied information, but does not guarantee the accuracy, adequacy or completeness of any information/analysis and will be not responsible for any errors or omissions or for the results obtained from the use of such information/analysis.
- 8. All the contents for the publication have been culled from various authentic sources and Datanet reasonably believes such sources to be reliable, but does not make any representations, express or implied as to the accuracy or fitness of use of such information. The information or contents of the information/analysis do not constitute advice and should not be relied upon in making (or refraining from making) any decision. Any reliance placed upon the information provided by Datanet is the sole responsibility and strictly at the user's risk.
- 9. In no event will Datanet be liable for any damages (including, without limitation, damages for loss of business projects, or loss of profits) arising in contract, tort or otherwise from the use of or inability to use any of its contents, or from any action taken (or refrained from being taken) as a result of using the analysis or any of its contents. Datanet its directors, owners, editors, officials, employees, distributor and agents or any associate will not be liable for any errors in the information contained or any consequences arising from the use of the contents of the provided information/analysis.
- 10. If any provision of these terms and conditions is held invalid or illegal or unenforceable for any reason by any court of competent jurisdiction, such provision shall be severed and the remainder of provisions of the terms and conditions shall continue in full force and effect as if the Term of Use had been executed with the invalid, illegal or unenforceable provision eliminated.
- 11. If there are any discrepancies in the information provided, please bring it to attention of Datanet for suitable rectification measures.

Buy Online This Complete Book At

Datanet India eBooks Store

www.indiastatpublications.com

or go directly at

http://www.indiastatpublications.com/ Assembly_factbook/Gujarat/Surat/ Karanj indiastatelections

