

# Himachal Pradesh Assembly Factbook™

**Dehra Assembly Constituency** 



Key Electoral Data of Dehra Assembly Constituency (Vidhan Sabha)



# Himachal Pradesh Assembly Factbook™

**Dehra Assembly Constituency** 



Dehra Vidhan Sabha

#### **Editor & Director**

Dr. R.K. Thukral

#### **Research Editor**

Dr. Shafeeq Rahman

## Compiled, Researched and Published by

#### **Datanet India Pvt. Ltd.**

D-100, 1st Floor, Okhla Industrial Area, Phase-I, New Delhi- 110020.

Ph.: 91-11- 43580781-84

Email: support@indiastatpublications.com Website: www.indiastatelections.com

#### **Online Book Store:**

www.indiastatpublications.com

**Report No.:** AFB/HP-10-0125

ISBN: 978-93-5822-679-9

First Edition: January, 2018

Eighth Updated Edition: January, 2025

Price: Rs.11500/-

US\$ 310

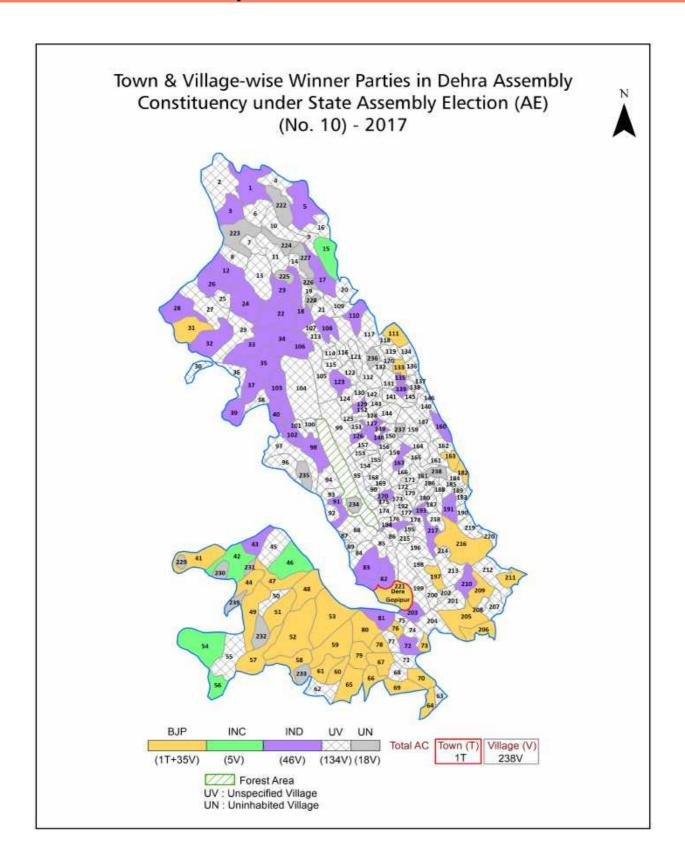
#### © Datanet India Pvt. Ltd.

All rights reserved. No part of this book may be reproduced, stored in a retrieval system or transmitted in any form or by any means, mechanical photocopying, photographing, scanning, recording or otherwise without the prior written permission of the publisher. Please refer to Disclaimer at page no. 127 for the use of this publication.

Printed in India

No.	Particulars	Page No.				
1	Introduction  Assembly Constituency - (Vidhan Sabha) at a Glance   Features of Assembly as per Delimitation Commission of India (2008)	1-2				
2	Location and Political Maps  Location Map   Boundaries of Assembly Constituency - (Vidhan Sabha) in District   Boundaries of Assembly Constituency under Parliamentary Constituency - (Lok Sabha)   Town & Village-wise Winner Parties- 2024, 2022, 2019, 2017, 2014, 2012 and 2009	3-11				
3	Administrative Setup (2011)  District   Sub-district   Towns   Villages   Inhabited Villages   Uninhabited Villages   Village Panchayat   Intermediate Panchayat	12-23				
4	<b>Demographics (2011)</b> Population   Households   Rural/Urban Population   Towns and Villages by Population Size   Sex Ratio (Total & 0-6 Years)   Religious Population   Social Population   Literacy Rate	24-25				
5	Electoral Features  Important Dates of Last Elections Held   Electors by Gender   Service Electors   Voters   Voters Turnout   Polling Stations & Average Number of Electors per Polling Station   Electors by Age Group   Present Elected Representatives	26-31				
6	Historical Summary Election Results  Vote Share of Major Parties   Winning Margin (Number & Percentage)   Polarity of Parties   Summary Result of Assembly Segment of Parliamentary Elections 2024, 2019, 2014 and 2009   Summary Result of Assembly Elections 2022, 2017 and 2012	32-41				
7	Polling Station Level Election Results  Name and Number of Polling Station 2024, 2022, 2019, 2017, 2014, 2012 and 2009   Polling Station-wise Electors, Voters & Voters Turnout 2024, 2022, 2019, 2017, 2014, 2012 and 2009   Polling Station wise Elections Results 2024, 2022, 2019, 2017, 2014, 2012 and 2009	42-107				
8	Share of Assembly Constituency Share of Assembly Constituency - (Vidhan Sabha) in State, District and Parliamentary Constituency - (Lok Sabha)	108				
9	Socio-Economic Amenities (2011)  Access to Administrative Units   Agricultural, Manufacturing and Industrial Commodities   Demographic Indicators   Education   Health & Manpower   Drinking Water Supply   Sanitation   Entertainment and Recreations Infrastructure   Power   Food Allocation Distribution and Marketing of Agriculture Commodities Infrastructure   Transport and Road Infrastructure   Communication   Banking and Financial Services   Land Use   Irrigation Source					
10	Abbreviation & Sources	125-126				
11	Disclaimer	127				

# **Location & Political Map**



# **Administrative Setup**

#### List of Village Panchayat & Intermediate Panchayat (Block) Name - 2011

Village Name	Village Panchayat Name	Intermediate Panchayat Name
Akhan Balli (534)	Tripal	Dera
Amb (619)	Paisa Khas	Dera
Amblahr (586)	Khabli	Dera
Amlehra (441)	Kherian	Dera
Amloh (444)	Kherian	Dera
Badhal Nichli (119)	Baddal Thor	Pragpur
Badhal Uparli (116)	Baddal Thor	Pragpur
Bag (492)	Dhangar	Nagrota Surian
Bagrot (549)	Kaller	Dera
Balahar (166)	Naleti	Pragpur
Balsun (536)	Balsuan	Dera
Ban Chhabar (452)	Bhatoli Pho Korian	Dera
Ban Khandi (594)	Ban Khandi	Dera
Ban Tili (557)	Bongta	Dera
Ban Tili (572)	Gher	Dera
Bang Bhanyal (158)	Sunhet	Pragpur
Bangoli Nichli (456)	Bangoli Nichli	Dera
Bangoli Uparli (453)	Bangoli Nichli	Dera
Bara (153)	Bara	Pragpur
Bari (434)	Bari Khas	Dera
Barota (591)	Gher	Dera
Barwara (121)	-	Pragpur
Barwara (577)	Shiv Nath	Dera
Basa (519)	Bhater Vasa	Dera
Basi (436)	Bongta	Dera
Beh (88)	Dhaunta	Pragpur
Behar (113)	Chanour	Pragpur
Bhageen (156)	Chudherar	Pragpur
Bhaklehr (508)	Bilaspur	Nagrota Surian

Contd....

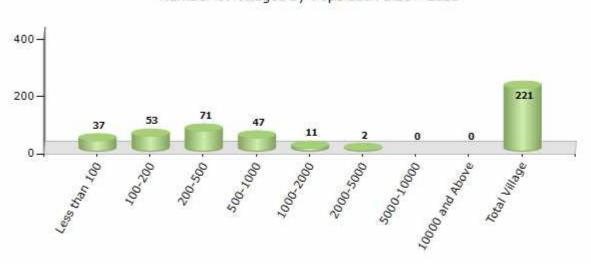


#### **Demographics**

#### **Number of Villages by Population Size - 2011**

Less than 100	100- 200	200- 500	500- 1000	1000- 2000	2000- 5000	5000- 10000	10000 and Above	Total Village
37	53	71	47	11	2	0	0	221

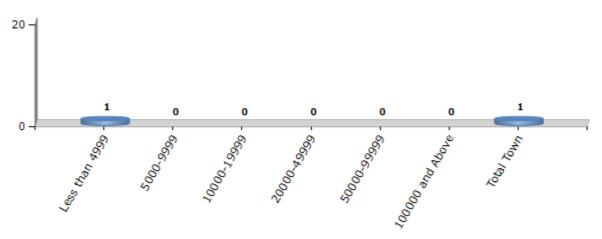
Number of Villages by Population Size - 2011



#### **Number of Towns by Population Size - 2011**

Less than 4999	5000-9999	10000- 19999	20000- 49999	50000- 99999	100000 and Above	Total Town
1	0	0	0	0	0	1

Number of Towns by Population Size - 2011

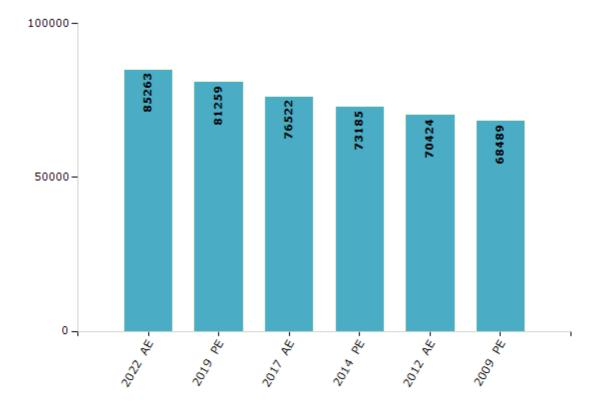


#### **Electoral Features**

#### **Electors by Male & Female**

Year	Male	Female	Others	Total	Year	Year Male	Year Male Female	Year Male Female Others
2022 AE	43209	42054	0	85263	1998 AE	1998 AE -	1998 AE	1998 AE
2019 PE	41064	40192	3	81259	1993 AE	1993 AE -	1993 AE	1993 AE
2017 AE	38486	38036	0	76522	1990 AE	1990 AE -	1990 AE	1990 AE
2014 PE	36827	36358	0	73185	1985 AE	1985 AE -	1985 AE	1985 AE
2012 AE	35559	34865	0	70424	1982 AE	1982 AE -	1982 AE	1982 AE
2009 PE	34048	34441	-	68489	1977 AE	1977 AE -	1977 AE	1977 AE
2007 AE	-	-	-	-	1972 AE	1972 AE -	1972 AE	1972 AE
2004 PE	-	-	-	-	1967 AE	1967 AE -	1967 AE	1967 AE
2003 AE	-	-	-	-	1952 AE	1952 AE -	1952 AE	1952 AE
1999 PE	-	-	-	-				

#### Number of Electors



**Note :** AE : Assembly Election, PE : Assembly Segment of Parliamentary Election



# **Historical Summary Election Results**

#### **Summary Result of Assembly Election - 2017**

Candidate Name	Party	Votes	Votes %
Hoshyar Singh	IND	24206	44.32
Ravinder Singh Ravi	ВЈР	20292	37.16
Viplove Thakur	INC	8289	15.18
Manohar Lal Sharma	BHLJVP	393	0.72
Sudesh Choudhary	IND	337	0.62
Vipan Chand	BSP	194	0.36
	NOTA	903	1.65

#### Votes Percentage of Top Parties - 2017



# **Polling Station Level Election Results**

## Number and Name of Polling Stations (PS) (2022)

Number of Polling Stations	Name of Polling Stations	Number of Polling Stations	Name of Polling Stations
1	Masroor	22	Haripur 2
2	Lahalpur	23	Haripur 3
3	Bhatehar (Chandua)	24	Jhaklehar 1
4	Saproo	25	Jhaklehar 2
5	Dhar	26	Bangoli
6	Tilla	27	Bhatoli Phakorian 1
7	Bilaspur	28	Bhatoli Phakorian 2
8	Sakri	29	Chhabber
9	Dargaih	30	Mehwa
10	Ludret 1	31	Basa Bhatehar
11	Ludret 2	32	Tripal 1
12	Bhial	33	Tripal 2
13	Nandpur Bhatoli 1	34	Darkata 1 (Balsun)
14	Nandpur Bhatoli 2	35	Darkata 2 (Balsun)
15	Jalakh	36	Dohag
16	Bhatehar	37	Bhati 1
17	Gathuter	38	Bhati 2
18	Thala	39	Lachhun
19	Jalarian	40	Pansal
20	Guler	41	Kherian
21	Haripur 1	42	Boungta
			Contd



## **Polling Station Level Election Results**

Polling Station-wise Votes Secured by Overall Top Five Parties in Dehra Assembly in Assembly Election (AE) under Hamirpur Parliamentary Constituency in Himachal Pradesh (2022)

Number of Polling Station	Winner - Hoshyar Singh (IND)	Runner-up - Dr. Rajesh Sharma (INC)	3rd - Ramesh Chand (BJP)	4th - Varun Kumar (IND)	5th - Manish Kumar (AAP)	NOTA	Other	Total Votes Secured
36	251	213	64	1	4	8	1	542
37	155	278	218	10	1	3	1	666
38	131	169	135	7	5	6	8	461
39	334	196	50	2	5	8	14	609
40	331	36	143	0	1	7	1	519
41	270	67	123	1	1	4	0	466
42	312	178	94	0	1	3	1	589
43	240	132	177	44	4	4	5	606
44	315	248	121	10	2	7	2	705
45	431	186	179	2	0	4	2	804
46	194	196	148	0	0	7	0	545
47	291	198	248	0	5	7	3	752
48	238	164	217	0	1	6	3	629
49	344	347	143	1	9	8	2	854
50	198	213	121	31	1	4	3	571
51	315	57	313	2	0	7	2	696
52	270	94	278	4	3	11	1	661
53	188	189	214	2	1	7	3	604
54	61	140	209	0	2	2	2	416
55	419	172	213	0	1	4	2	811
56	186	140	191	6	13	4	2	542
57	268	201	138	2	14	8	3	634
58	265	192	152	4	10	9	0	632
59	333	179	382	5	5	15	4	923
60	349	240	202	4	19	8	3	825
61	302	100	399	0	1	3	3	808
62	54	48	473	0	1	1	0	577
63	178	317	441	2	0	6	9	953
64	124	292	141	4	17	9	7	594
65	199	191	167	1	0	5	2	565
66	127	356	231	2	1	4	1	722
67	102	263	149	0	4	2	2	522
68	104	399	142	4	8	2	2	661
69	166	168	292	30	1	5	0	662
70	90	409	188	4	4	4	2	701

Contd....



## **Polling Station Level Election Results**

Winner, Runner-up and 3rd Party Position & Winning Margin According to Polling Stations in Dehra Assembly in Assembly Election (AE) under Hamirpur Parliamentary Constituency in Himachal Pradesh (2022)

Polling Station Number	Winner Party	Winner Votes (%)	Runner- up Party	Runner- up Votes (%)	Winning Margin Votes (%)	Third Party	Third Party Votes (%)	Other Votes (%)
71	IND (HS)	359 (47.74)	ВЈР	186 (24.73)	173 (23.01)	INC	175 (23.27)	32 (4.26)
72	ВЈР	178 (37.87)	INC	157 (33.4)	21 (4.47)	IND (HS)	117 (24.89)	18 (3.83)
73	ВЈР	192 (40.76)	INC	109 (23.14)	83 (17.62)	IND (VK)	87 (18.47)	83 (17.62)
74	INC	270 (46.47)	ВЈР	139 (23.92)	131 (22.55)	IND (HS)	126 (21.69)	46 (7.92)
75	ВЈР	285 (41.73)	INC	207 (30.31)	78 (11.42)	IND (HS)	176 (25.77)	15 (2.2)
76	IND (HS)	275 (35.03)	INC	265 (33.76)	10 (1.27)	ВЈР	229 (29.17)	16 (2.04)
77	INC	151 (35.12)	ВЈР	143 (33.26)	8 (1.86)	IND (HS)	133 (30.93)	3 (0.7)
78	IND (HS)	215 (73.13)	ВЈР	46 (15.65)	169 (57.48)	INC	31 (10.54)	2 (0.68)
79	ВЈР	206 (34.51)	INC	204 (34.17)	2 (0.34)	IND (HS)	178 (29.82)	9 (1.51)
80	INC	305 (42.9)	IND (HS)	211 (29.68)	94 (13.22)	ВЈР	174 (24.47)	21 (2.95)
81	INC	272 (40.72)	ВЈР	213 (31.89)	59 (8.83)	IND (HS)	161 (24.1)	22 (3.29)
82	IND (HS)	319 (46.98)	INC	207 (30.49)	112 (16.49)	ВЈР	146 (21.5)	7 (1.03)
83	INC	250 (40.19)	ВЈР	226 (36.33)	24 (3.86)	IND (HS)	127 (20.42)	19 (3.05)
84	IND (HS)	76 (39.79)	ВЈР	58 (30.37)	18 (9.42)	INC	51 (26.7)	6 (3.14)
85	INC	338 (58.68)	ВЈР	139 (24.13)	199 (34.55)	IND (HS)	91 (15.8)	8 (1.39)
86	ВЈР	272 (37.36)	IND (HS)	226 (31.04)	46 (6.32)	INC	216 (29.67)	14 (1.92)
87	INC	331 (42.54)	ВЈР	268 (34.45)	63 (8.09)	IND (HS)	166 (21.34)	13 (1.67)
88	INC	264 (45.21)	IND (HS)	183 (31.34)	81 (13.87)	ВЈР	127 (21.75)	10 (1.71)
89	INC	150 (43.6)	IND (HS)	99 (28.78)	51 (14.82)	ВЈР	75 (21.8)	20 (5.81)
90	ВЈР	272 (36.71)	INC	240 (32.39)	32 (4.32)	IND (HS)	212 (28.61)	17 (2.29)
91	ВЈР	213 (43.74)	INC	131 (26.9)	82 (16.84)	IND (HS)	127 (26.08)	16 (3.29)
92	INC	326 (51.58)	ВЈР	213 (33.7)	113 (17.88)	IND (HS)	82 (12.97)	11 (1.74)
93	ВЈР	228 (39.11)	INC	217 (37.22)	11 (1.89)	IND (HS)	115 (19.73)	23 (3.95)
94	INC	441 (52)	ВЈР	219 (25.83)	222 (26.17)	IND (HS)	124 (14.62)	64 (7.55)
95	ВЈР	279 (51.29)	INC	184 (33.82)	95 (17.47)	IND (HS)	68 (12.5)	13 (2.39)
96	ВЈР	171 (40.81)	INC	161 (38.42)	10 (2.39)	IND (HS)	81 (19.33)	6 (1.43)
97	INC	230 (35.33)	ВЈР	205 (31.49)	25 (3.84)	IND (HS)	203 (31.18)	13 (2)
98	INC	252 (39.19)	ВЈР	221 (34.37)	31 (4.82)	IND (HS)	159 (24.73)	11 (1.71)
99	INC	387 (50.19)	IND (HS)	182 (23.61)	205 (26.58)	ВЈР	178 (23.09)	24 (3.11)
100	INC	93 (39.74)	IND (HS)	65 (27.78)	28 (11.96)	ВЈР	53 (22.65)	23 (9.83)
Total Dehra AC	IND (HS)	22563 (38.13)	INC	18539 (31.33)	4024 (6.8)	ВЈР	16375 (27.67)	1695 (2.86)

Note: IND - HS: Hoshyar Singh; VK: Varun Kumar



#### **Socio-Economic Amenities - Rural**

#### **Access to Education Facilities**

	Number of Villages (% of Population)								
Particulars	Available	Not Available		If Not Available (Distance of Nearest Facility)					
			A	В	С				
Govt. Primary School	120 (75)	100 (25)	98 (25)	1 (0)	0 (0)				
Private Primary School	11 (11)	209 (89)	1 (0)	0 (0)	0 (0)				
Govt. Middle School	59 (45)	161 (55)	150 (52)	5 (1)	0 (0)				
Private Middle School	10 (7)	210 (93)	2 (1)	0 (0)	0 (0)				
Govt. Secondary School	24 (24)	196 (76)	136 (58)	56 (17)	2 (0)				
Private Secondary School	4 (4)	216 (96)	0 (0)	0 (0)	0 (0)				
Govt. Senior Secondary School	19 (18)	201 (82)	135 (60)	54 (18)	10 (4)				
Private Senior Secondary School	3 (2)	217 (98)	0 (0)	1 (0)	0 (0)				
Govt. Arts and Science Degree College	2 (4)	218 (96)	22 (17)	43 (28)	127 (46)				
Private Arts and Science Degree College	0 (0)	220 (100)	0 (0)	0 (0)	26 (6)				
Govt. Engineering College	0 (0)	220 (100)	0 (0)	1 (0)	214 (98)				
Private Engineering College	1 (1)	219 (99)	0 (0)	2 (1)	2 (0)				
Govt. Medicine College	0 (0)	220 (100)	2 (0)	1 (1)	217 (99)				
Private Medicine College	0 (0)	220 (100)	0 (0)	0 (0)	0 (0)				
Govt. Management Institute	1 (1)	219 (99)	7 (6)	9 (8)	176 (79)				
Private Management Institute	1 (1)	219 (99)	0 (0)	0 (0)	27 (6)				
Govt. Polytechnic	0 (0)	220 (100)	1 (1)	0 (0)	214 (96)				
Private Polytechnic	0 (0)	220 (100)	0 (0)	0 (0)	5 (3)				
Govt. Vocational Training School/ITI	1 (1)	219 (99)	18 (13)	13 (11)	186 (74)				
Private Vocational Training School/ITI	0 (0)	220 (100)	2 (0)	0 (0)	0 (0)				
Govt. Non Formal Training Centre	2 (2)	218 (98)	23 (14)	35 (20)	160 (64)				
Private Non Formal Training Centre	0 (0)	220 (100)	0 (0)	0 (0)	0 (0)				
Govt. School For Disabled	0 (0)	220 (100)	0 (0)	0 (0)	220 (100)				
Private School For Disabled	0 (0)	220 (100)	0 (0)	0 (0)	0 (0)				
Government Others	0 (0)	220 (100)	0 (0)	0 (0)	220 (100)				
Private Others	0 (0)	220 (100)	0 (0)	0 (0)	0 (0)				

Note : Distance A : Less than 5 km; B : Between 5-10 km; C : 10+ km.; Source : Data Analysis is based on 2011 Census.



#### **DISCLAIMER**

The Terms of Use and Disclaimer of Datanet India Private Limited (hereinafter referred to as "Datanet") for use of this analysis report of **Dehra Assembly Constituency (Dehra Vidhan Sabha)**:-

- 1. **Assembly Factbook™** is a Registered Trade Mark owned by Datanet.
- 2. All the maps are sketched and graphical representation only and have not been drawn to the scale and also not to represent the actual geographical area or boundary of the unit.
- 3. The data for the aforesaid analysis is based on authentic sources and has been culled from the various publications of Census, CSO and NSSO for district and block level data, various central and state government departments, Central & State Elections Commissions and the concerned Returning Officers' releases, Electoral Rolls, Election results and allied publications, internal assessment, surveys, estimates and analysis. Therefore, certain adjustment of data at micro level may have been done to arrive closer to the macro data.
- 4. Data have been provided on an "As Is" and "As AVAILABLE" basis
- 5. The colours shown in the maps or diagram and charts of a particular party, alliance or AC are indicative and do not represent them.
- 6. This publication which includes maps, sheets, graphs and data would be the property under copyright of Datanet only. The user may use these for its internal study, analysis and research purposes. It's public display, re-selling or any commercial uses by the user are not allowed.
- 7. Datanet has taken due care and caution in compilation and processing of data and allied information, but does not guarantee the accuracy, adequacy or completeness of any information/analysis and will be not responsible for any errors or omissions or for the results obtained from the use of such information/analysis.
- 8. All the contents for the publication have been culled from various authentic sources and Datanet reasonably believes such sources to be reliable, but does not make any representations, express or implied as to the accuracy or fitness of use of such information. The information or contents of the information/analysis do not constitute advice and should not be relied upon in making (or refraining from making) any decision. Any reliance placed upon the information provided by Datanet is the sole responsibility and strictly at the user's risk.
- 9. In no event will Datanet be liable for any damages (including, without limitation, damages for loss of business projects, or loss of profits) arising in contract, tort or otherwise from the use of or inability to use any of its contents, or from any action taken (or refrained from being taken) as a result of using the analysis or any of its contents. Datanet its directors, owners, editors, officials, employees, distributor and agents or any associate will not be liable for any errors in the information contained or any consequences arising from the use of the contents of the provided information/analysis.
- 10. If any provision of these terms and conditions is held invalid or illegal or unenforceable for any reason by any court of competent jurisdiction, such provision shall be severed and the remainder of provisions of the terms and conditions shall continue in full force and effect as if the Term of Use had been executed with the invalid, illegal or unenforceable provision eliminated.
- 11. If there are any discrepancies in the information provided, please bring it to attention of Datanet for suitable rectification measures.

# **Buy Online This Complete Book At**

# **Datanet India eBooks Store**

www.indiastatpublications.com

or go directly at

http://www.indiastatpublications.com/ Assembly\_factbook/Himachal Pradesh/Hamirpur/ Dehra indiastatelections

